

# Project: BAILEY (

BAILEY GIBSON SHD 2
PROPOSED STRATEGIC HOUSING
DEVELOPMENT AT;
FORMER BAILEY GIBSON SITE,
326-328 SOUTH CIRCULAR ROAD,
DUBLIN CITY COUNCIL LAND
(FORMERLY BOYS BRIGADE SITE
AND PART OF ST. TERESA'S
GARDENS (ALL WITHIN STRATEGIC
DEVELOPMENT REGENERATION
AREA 12)

# **DOCUMENT CONTROL**

Project: BAILEY GIBSON SHD 2

PROPOSED STRATEGIC HOUSING DEVELOPMENT AT;

FORMER BAILEY GIBSON SITE, 326-328 SOUTH CIRCULAR ROAD, DUBLIN CITY COUNCIL LAND (FORMERLY BOYS BRIGADE SITE AND PART OF ST. TERESA'S GARDENS (ALL WITHIN STRATEGIC

**DEVELOPMENT REGENTATION AREA 12)** 

Project No: 19.117

**Document Title:** Civil Engineering Infrastructure Report for Planning

Document No. BGL-BMCE-ZZ-ZZ-RP-C-01

#### **DOCUMENT STATUS** Issue **Date** Description Orig. PΕ **Issue Check** PL1 26.10.2021 **Draft Issue** DH COR COR 09.11.2021 PL2 **PAC** Issue COR COR DH PL3 29.04.2022 Draft Planning Issue COR COR DH 31.05.2022 PL4 Planning Issue DH COR COR

 $\hbox{@ Copyright Barrett Mahony $Consulting Engineers. All rights reserved.}\\$ 

The report has been prepared for the exclusive use of our client and unless otherwise agreed in writing by Barrett Mahony Consulting Engineers no other party may use, make use of or rely on the contents of this report. The report has been compiled using the resources agreed with the client and in accordance with the scope of work agreed with the client. No liability is accepted by Barrett Mahony Consulting Engineers for any use of this report, other than the purpose for which it was prepared. Barrett Mahony Consulting Engineers accepts no responsibility for any documents or information supplied to Barrett Mahony Consulting Engineers by others and no legal liability arising from the use by others of opinions or data contained in this report. It is expressly stated that no independent verification of any documents or information supplied by others has been made. Barrett Mahony Consulting Engineers has used reasonable skill, care and diligence in compiling this report and no warranty is provided as to the report's accuracy. No part of this report may be copied or reproduced, by any means, without the written permission of Barrett Mahony Consulting Engineers.

Prepared by:

BMCE

52-54 Lower Sandwith Street Dublin 2 D02WR26 Prepared for:

CWTC Multi Family ICAV acting solely in respect of its sub fund DBTR SCR1 Fund

70 Sir John Rogerson's Quay Dublin 2 D02 RR77











# **TABLE OF CONTENTS**

| 1.0 | IN         | ITRODUCTION  | 1    |
|-----|------------|--|------|
|     | 1.1        | GENERAL DESCRIPTION  | 1    |
|     | 1.2        | SITE TOPOGRAPHY  | 3    |
|     | 1.3        | Scope of this Report   | 3    |
|     | 1.4        | SITE INVESTIGATION INFORMATION   | 4    |
|     | 1.5        | Pre-planning Discussions   | 4    |
| 2.0 | SI         | JRFACE WATER DRAINAGE SYSTEM   | 6    |
|     | 2.1        | INTRODUCTION   | 6    |
|     | 2.2        | Existing Surface Water Infrastructure  |      |
|     | 2.1        | Street Network   |      |
|     | 2.2        | Internal to SDRA 12  |      |
|     | 2.3        | OTHER DEVELOPMENTS PLANNED AND UNDER CONSTRUCTION                                      |      |
|     | 2.3        | PROPOSED NEW SITE WIDE SURFACE WATER DRAINAGE SYSTEM OVERVIEW                          |      |
|     |            |  |      |
|     | 4.1        | Bailey Gibson Site   |      |
|     | 4.2        | Player Wills Development Site  |      |
|     | 4.3        | Dublin City Council SDRA 12 Lands  |      |
|     | 4.4        | Proposed Sewer Diversions  |      |
|     | 2.5        | PROPOSED NEW SURFACE WATER DRAINAGE SYSTEM — BAILEY GIBSON SITE                        |      |
|     | 5.1        | Catchment Area   |      |
|     | 5.2        | Estimation of Greenfield Runoff Rate   |      |
|     | 5.3        | Flow Network Model Inputs  |      |
| 2.5 | 5.4        | Discharge Strategy   |      |
|     | 2.6        | COMPLIANCE WITH THE PRINCIPLES OF SUSTAINABLE DRAINAGE SYSTEMS                         |      |
| 2.6 | 5.1        | Compliance with the Principles of GDSDS  |      |
| 2.6 | 5.2        | Compliance with the principles of the CIRIA C753 SuDS Manual                           | .14  |
| 2.6 | 5.3        | SuDS Measure Selection   | .14  |
| 2.6 | 5.4        | SuDS Management Train  | .17  |
| 2.6 | 5.5        | SuDS Pollutant Analysis  | .18  |
| 2.6 | 5.6        | Surface Water Attenuation Storage  | . 19 |
| 2.6 | 5.7        | Interception Storage   | .20  |
| 2.6 | 5.8        | GDSDS Criterion Compliance   | .21  |
| 2.6 | 5.9        | CIRIA SuDS Manual Pillars of Design  | .22  |
| 2.6 | 5.10       | SuDS Conclusion  | .23  |
|     | 2.7        | Basement Drainage  | . 23 |
| 3.0 | F          | DUL DRAINAGE SYSTEM  | .24  |
|     | 3.1        | Existing Foul Sewer Infrastructure   | . 24 |
|     | 3.2        | Proposed Foul Sewer System   | . 24 |
| 3.2 | 2.1        | Foul Flow Calculations   | 25   |
|     | 2.2        | Foul Flow Summary  | _    |
|     | 3.3        | PROPOSED BASEMENT DRAINAGE SYSTEM  |      |
| 4.0 | W          | ATER SUPPLY  | .28  |
|     | 4.1        | Existing Water Supply Infrastructure   | 20   |
|     | 4.1        | PROPOSED WATER SUPPLY SYSTEM   |      |
|     | 4.2<br>2.1 |  | _    |
| 4.2 |            | Water Demand Summary   |      |
| 5.0 | SI         | TE FLOOD RISK ASSESSMENT   | .31  |
|     | 5.1        | Introduction   |      |
|     | 5.2        | FLOOD RISK IDENTIFICATION  | _    |
|     | 2.1        | River Poddle Flood Alleviation Scheme  |      |
|     | 5.3        | Initial Flood Risk Assessment  | _    |
|     | 3.1        | Appraisal of the Availability and Adequacy of Existing Information and Flood Zone Maps |      |
|     | 3.2        | Determination of What Technical Studies are Appropriate                                |      |
|     | 5.4        | DETAILED FLOOD RISK ASSESSMENT   |      |
| 5.4 | 4.1        | Maximum Flood Levels   | 36   |

| 5.4.2<br>5.4.3<br>5.4.4<br>5.5 | 5.4.3 Check Possibility of New Surface Water Network Flooding |   |  |  |  |  |  |  |
|--------------------------------|---|---|--|--|--|--|--|--|
| APPEN                          | IDICES  |   |  |  |  |  |  |  |
| APPENDI                        | XI -  | Flood Maps  (a) OPW Historic Flood Mapping  (b) GDSDS 2011 & 2031 Hydraulic Performance Maps  (c) PFRA Predictive Flood Mapping  (d) Dublin City Development Plan (2016-2022) SFRA – Composite Flood Map  |  |  |  |  |  |  |
| APPENDI                        | XII -   | <ul> <li>Foul Drainage and Water Supply</li> <li>(a) Public record Map of Receiving Sewers and Watermains</li> <li>(b) Bailey Gibson Irish Water Pre-Connection Enquiry Application</li> <li>(c) Irish Water Confirmation of Feasibility Letter</li> <li>(d) Irish Water Statement of Design Acceptance</li> <li>(e) Irish Water Diversion Confirmation of Feasibility</li> </ul> |  |  |  |  |  |  |
| APPENDI                        | X III -   | Surface Water Drainage<br>Computer Output for Full Network Simulation for the 1, 30 and 100<br>Years Storm Events   |  |  |  |  |  |  |
| APPENDI                        | X IV -  | Site Investigation Report  (a) Bailey Gibson Site Investigation Report  |  |  |  |  |  |  |

(b) Player Wills/Multi-Sport Playing Pitch Site Investigation Report

Document No. 19.117-BGIR-01 Page 1 of 182

#### 1.0 INTRODUCTION

#### 1.1 GENERAL DESCRIPTION

This application relates to a proposed mixed-use strategic housing development (SHD) on a site of approx. 5.5 hectares in Dublin 8. It includes all of the former Bailey Gibson site and a small portion of the former Player Wills site, both of which are owned by the Applicant, CWTC Multi Family ICAV acting solely in respect of its sub fun DTBR SCR1 Fund. The balance of the proposed development site relates to land owned by Dublin City Council (DCC) known locally as the 'Boys Brigade pitch' and part of the St. Teresa's Gardens site, together with DCC controlled public roads.

The application area is predominately within Strategic Development Regeneration Area (SDRA) 12, St. Teresa's Gardens & Environs as identified in the Dublin City Development Plan 2016-2022. The part of the proposed development site not within SDRA 12 relate to works proposed in the public roads surrounding the site, South Circular Road, Donore Avenue and Rehoboth Place.

A comprehensive description of the proposed development is set out in the Planning Statement. The Statutory Notices should also be referenced.

Briefly, it is proposed to demolish the existing vacant buildings and structures on the Bailey Gibson site to make way for development of 345 new homes across 5 blocks, BG 1 - BG 5, ranging in height from 2-7 storeys. The residential blocks will be contained within the Bailey Gibson site. The typology is predominantly apartments with 4 townhouses proposed in block BG5.

This is a mixed tenure scheme, with 292 units proposed as Build to Rent (BtR) across blocks BG1-BG3 and 53 units proposed as Build to Sell (BtS) in blocks BG4 and BG5. It is proposed to deliver 34 social and affordable homes as part of the overall total.

All apartments have private amenity space. At ground floor this is in the form of terraces and on upper levels, balconies. Each of BG1-BG4 have communal amenity areas either as a courtyard or podium area.

Tenant amenities and facilities are proposed in the BtR blocks and include a gym, co-working space, kitchen/lounge areas, concierge, and waste facilities.

Over 2 hectares of public open space including a multi-sport play pitch, a playground, 'St. Teresa's Playground', a boulevard, 'St. Teresa's Boulevard', a park, 'Players Park', a plaza, 'Rehoboth Plaza'. The proposed non-residential uses include in blocks BG1 and BG2 commercial units that have the capacity to support daily living needs e.g., a shop, pharmacy and professional services. A creche with capacity for approx. 60 children. In block BG2 the design includes floorspace for a café/restaurant/bar.

In total there are 89 car parking spaces allocated to the proposed apartments and all are contained within the Bailey Gibson site. Apart from 1 space at podium level, the parking is contained within a basement. Additionally, 10 'Go Car' spaces are proposed at podium level for residents use only. Each of the 4 townhouses has 1 on-curtilage car parking space.

Visitor parking is at street level and the proposed sport pitch will be serviced separately by new spaces on the public roads. The scheme includes set down parking for the creche, a loading bay for deliveries and coach parking area.

Provision is made for disabled parking, electric vehicle charging, a car sharing scheme and motorcycle parking.

Document No. 19.117-BGIR-01 Page 2 of 182

784 spaces are proposed for cycle parking including secure residents parking, visitor parking and spaces for cargo bicycles.

Other works include the development of a network of streets across the proposed development site that will link with other sites within SDRA 12 and into the wider street network of Dublin 8. Improvement works within existing local streets to facilitate access and safe movement.

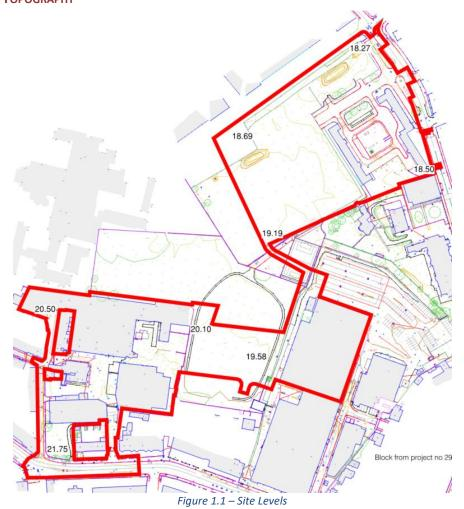
Ancillary development works includes the construction of electricity substations, meter rooms, plant rooms at basement level, waste storage areas, solar photovoltaics, drainage, landscaping, and lighting.



Figure 1.1: Google Maps Screenshot - Bailey Gibson Development Site

Document No. 19.117-BGIR-01 Page 3 of 182

## 1.2 SITE TOPOGRAPHY



#### 1.3 SCOPE OF THIS REPORT

This report aims to consider the proposed development's surface water management, foul water drainage and water supply infrastructure elements and how they connect to the public infrastructure serving the area. The report will highlight methods that will be used to comply with the local authority requirements. The report will also demonstrate that the drainage and watermain requirements for the proposed development will be delivered in full without reliance or dependence on drainage or watermain works to be provided as part of any other planned or permitted developments on adjoining lands.

This report should be read in conjunction with the following drawings submitted with the planning application:

- C-1000 Site Location Plan
- C-1020 Proposed Drainage Plan Layout (Sheet 1 of 4)
- C-1021 Proposed Drainage Plan Layout (Sheet 2 of 4)
- C-1022 Proposed Drainage Plan Layout (Sheet 3 of 4)
- C-1023 Proposed Drainage Plan Layout (Sheet 4 of 4)
- C-1024 Foul and Surface Water Taking in Charge and Wayleaves Layout Plan
- C-1025 Proposed Basement Drainage Layout

Document No. 19.117-BGIR-01 Page 4 of 182

 C-1026 Proposed Site Wide Drainage Strategy Plan (Application Area & Player Wills and DCC Sites)

- C-1030 Proposed Watermain Layout (Sheet 1 of 2)
- C-1031 Proposed Watermain Layout (Sheet 2 of 3)
- C-1032 Proposed Watermain Layout (Sheet 3 of 3)
- C-1033 Watermain Taking in Charge and Wayleaves Layout Plan
- C-1034 Proposed Site Wide Watermain Strategy Plan (Application Area & Player Wills and DCC Sites)
- C-1050 Proposed SuDS Scheme Site Plan Layout
- C-1120 Foul Drainage Long Sections (Sheet 1 of 2)
- C-1121 Foul Drainage Long Sections (Sheet 2 of 2)
- C-1122 Surface Water Long Sections (Sheet 1 of 2)
- C-1123 Surface Water Long Sections (Sheet 2 of 2)
- C-1220 Surface Water Standard Details (Sheet 1 of 2)
- C-1221 Surface Water Standard Details (Sheet 2 of 2)
- C-1222 Proposed Basement Drainage Details (Sheet 1 of 2)
- C-1223 Proposed Basement Drainage Details (Sheet 2 of 2)
- C-1250 Proposed SuDS Details (Sheet 1 of 3)
- C-1251 Proposed SuDS Details (Sheet 2 of 3)
- C-1252 Proposed SuDS Details (Sheet 3 of 3)
- S-4000 Basement Pile Retention System Layout Plan
- S-4001 Ground Floor Level Foundation Pile Layout Plan

#### 1.4 SITE INVESTIGATION INFORMATION

A site-specific site investigation was carried out on the Bailey Gibson site by Ground Investigations Ireland between May and July 2019. This report found reasonably consistent ground conditions summarised as, Surfacing/Topsoil to 0-0.2m BGL, over Fill to 0.4-0.5m BGL, over Made Ground to 0.4-1.3m BGL, over Cohesive Deposits to 3.5 to 4.4m BGL over Bedrock.

Further geotechnical testing was carried out on the proposed multi-sport playing pitch and Players Park sites between July and November 2020. This report found reasonably consistent ground conditions summarised as, Surfacing/Topsoil to 0-0.3m BGL, over Made Ground, over Cohesive Deposits. Across the multi-sport playing pitch site, the depth of Made Ground varied from between 0.9-3m+ BGL. In the proposed Players Park site, the cohesive deposits were encountered from 0.3-0.4m

The full Ground Investigations Ireland Geotechnical Site Investigation Reports are included in Appendix IV.

## 1.5 PRE-PLANNING DISCUSSIONS

Dublin City Council Drainage Planning Department provided comments on the civil engineering documentation submitted as part of the Pre-Application process for this application in their report to An Board Pleanála, dated 07.12.21 which was issued by DCC, via email on 13.12.21. They did not have any objection to the proposed development, nor the proposals for surface water management.

A tri-partite meeting was held with An Bord Pleanála on 11.03.22 and the subsequent Bord Opinion – Case Reference: ABP-311959-21 provided comments in relation to the development infrastructure proposals. Section 2.10 of the Bords Opinion states the following is required:

A report demonstrating that the proposed water supply and drainage arrangements can be implemented without any dependency on works permitted under separate planning permissions on adjoining lands. The report should also address the matters raised in report of the Dublin City Council Engineering Department – Drainage Division, dated 07.12.2022.

The following sections of this report outline how this requirement is achieved. Specifically in relation to foul water flows, a condition of the Irish Water Confirmation of Feasibility for the proposed development requires a reduction in surface water runoff to the combined sewer culvert in Donore Avenue in order to ensure capacity is available for the proposed development foul flows. To comply with this condition, a section of the permitted Player Wills development site is included within the proposed Bailey Gibson development application boundary. The requirement to include this area within the application site is explained in detail in 2.4.1 of this report. Apart from the provision of new stormwater drainage infrastructure on this overlapping area, which is all external to existing structures, there are no other alterations proposed to the fabric of the existing buildings or external surfaces as part of this planning application.

There are two extant permissions which are relevant to this application (The Bailey Gibson SHD - An Bord Pleanála Ref: 307221-20 and The Player Wills SHD – An Bord Pleanála Ref:308917-20). Extensive pre-planning consultation occurred with Dublin City Council Drainage Planning Department in relation to stormwater management for both of those planning applications. The dedicated stormwater infrastructure pre-planning meetings were held in the office of Dublin City Council on the following dates and with the following DCC Drainage Planning Department representatives.

10.06.2019 - Ms. Maria Treacy and Mr. Gabriel Koncal

12.07.2019 - Mr. Gabriel Koncal.

26.07.2019 - Ms. Niamh Fitzgerald and Mr. Gabriel Koncal.

11.12.2019 - Ms. Maria Treacy and Mr. Gabriel Koncal

Pre-planning consultation was also undertaken in conjunction with the landscape architects with Dublin City Council Parks Department in relation to the design of the proposed SuDS tree pit locations, types and size. The most recent meetings were held via online meeting platforms, due to the current Covid19 movement restrictions, on the following dates and DCC representatives.

01.04.2020 - Ms Suzanne O'Connell and Mr. Gareth Toolan

24.04.2020 - Ms. Suzanne O'Connell and Mr. Peter Leonard

Pre-planning consultation specific to this application was held with DCC drainage planning department engineers via email on 01.11.2021. The main issues discussed with the drainage department for both the proposed development and extant permissions, together with the conditions attached to the extant permissions informed this proposed drainage strategy.

Pre-planning consultation has also taken place with Irish Water in relation to foul water drainage and water supply. A Pre-Connection Enquiry application was lodged with Irish Water on 29.04.2022 and a Confirmation of Feasibility was received from Irish Water on 11.05.2022 .

A diversions application was lodged with Irish Water on 21.12.2021 for foul sewer and watermain diversions necessary to facilitate the proposed development. A Diversions Confirmation of Feasibility was received from Irish Water on 11.03.2022.

A Statement of Design Acceptance was issued by Irish Water on 02.06.2022

#### 2.0 SURFACE WATER DRAINAGE SYSTEM

#### 2.1 INTRODUCTION

This chapter will follow the guidelines set out in the Greater Dublin Strategic Drainage Study (GDSDS) and the CIRIA 2015 SuDS Manual.

The aim of any SuDS strategy is to ensure that a new development does not negatively affect the surrounding watercourse system, existing surface water network and groundwater system. The SuDS strategy will aim to achieve this by using a variety of SuDS measures within the site. These measures include water interception, water treatment and water attenuation.

The SuDS strategy will be developed with the following steps:

- The existing run-off of the proposed development site will be calculated and used as the minimum benchmark for the SuDS design. Thus, the post development run-off will not exceed the existing run-off.
- A set of SuDS measures will be chosen based on their applicability and usage for the site.
- A "Causeway Flow" model will be created to analyse the rainfall on the site and the effectiveness of the proposed SuDS measures.
- If effective, these SuDs measures will be implemented on the site.

#### 2.2 EXISTING SURFACE WATER INFRASTRUCTURE

#### 2.2.1 Street Network

A full copy of the Irish Water Record map is included in Appendix II. The Bailey Gibson site is bounded by DCC owned lands to the north and east, private residences and Rehoboth Place to the west and private residences and The South Circular Road to the south. The proposed multi-sport playing pitch site, is bounded by further DCC lands and The Coombe hospital to the west, a recently completed DCC residential development to the north, Donore Avenue to the east and St. Teresa's church grounds to the southeast. There are no public surface water drains located in either the South Circular Road or Rehoboth Place, which abut the Bailey Gibson site to the south and west. A 1060mm brick combined sewer is located within the South Circular Road (Reference 1 in Figure 2.1). A 150mm diameter combined sewer is located within Rehoboth Place (Reference 2 in Figure 2.1). Surface Water runoff from the former Bailey Gibson salvage yard area of the site currently discharges, untreated and unattenuated, to both the combined sewer culvert in the South Circular Road and to the 150mm diameter combined sewer in Rehoboth Place. There is a 910-1210mm stormwater culvert in Donore Avenue (Reference 3 in Figure 2.1). The culvert extends under Donore Avenue from near the junction with Merton Avenue, flowing northwards along Donore Avenue until it turns east and leaves Donore Avenue, flowing eastwards between Ebenezer Terrace and Harman St. This culvert is historically known as the Abbey Stream, a distributary from the original river Poddle. It once traversed the St. Teresa's Gardens SDRA, entering at the south corner of St. Teresa's church, but was diverted to continue beneath Donore Avenue to the east of the church many years ago. Due to drainage works which have occurred upstream, this culvert now carries the main river Poddle flow. This is discussed further in 2.2.2.2.

Document No. 19.117-BGIR-01 Page 7 of 182

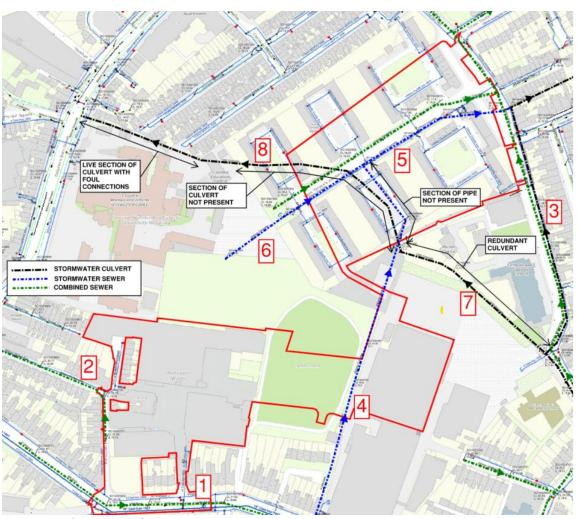


Figure 2-1: Reference Plan of Existing Sewers - IW Record Map Extract

#### 2.2.2 Internal to SDRA 12

#### 2.2.2.1 450mm Diameter Stormwater Drain

Reference 4 in Figure 2.1 is a 450mm diameter stormwater drain which runs parallel to the west boundary of the Player Wills site. It enters the Players Wills site at the rear of the adjacent domestic residence to the southwest of the old Player Wills Factory and extends generally northwards. At the north-west corner of the Player Wills site, this drain is shown connecting to a 375mm stormwater drain (Reference 5 in Figure 2.1) which extends through the now demolished St. Teresa's Gardens flats complex and, subsequently, connects to the stormwater culvert in Donore Avenue. In meetings with DCC Drainage Planning Department engineers, we were informed that Dublin City Council's maintenance division carried out exploratory work in the general area around the St. Teresa's Gardens flats in 2019. They advised that the connection shown on the local authority map between the 450mm diameter drain and 375mm diameter drain is not present. DCC also noted that there was no indication of issues with flooding because of this lack of a downstream connection for the 450mm diameter pipe. Subsequent exploratory works and CCTV surveys carried out by the Applicant on the 450mm diameter pipe have proved it to be a very shallow pipe which is exposed to the ground surface in parts, has root ingress and is blocked in several locations. The final manhole which could be accessed on this sewer is located at the intersection of the northwest corner of the Players Wills site and the St. Teresa's church site. This manhole was permanently flooded, with no flow observed. This correlates with advice from DCC Drainage Planning that the connection downstream from this drain was no longer present.

Document No. 19.117-BGIR-01 Page 8 of 182

It has been established that there are live connections into the 450mm diameter pipe from at least one road gulley within the private estate directly to the west of the old Players Factory and that this pipe has one incoming pipe feeding from the south side of the South Circular Road which is not on the current Local Authority record map.

#### 2.2.2.2 1050mm Stormwater Culvert

References 7 and 8 in Figure 2.1 is a 1030mm concrete stormwater culvert shown extending east to northwest across the full extent of SDRA 12 - St. Teresa's Gardens and Environs. It enters the SDRA along the boundary separating the Player Wills site and the adjacent church site. This culvert extends north-west through the DCC lands and continues into the Coombe Hospital site. Exploratory works carried out by DCC maintenance division in 2019 confirmed that the 1030mm concrete culvert is not present between its intersection with the 450mm diameter pipe at the north-west corner of the Player Wills site and the boundary with the Coombe hospital.

The Flood Risk Assessment prepared by JJ Campbell & Associates Consulting Structural and Civil Engineers and Archaeological Desktop Report, prepared by Archaeology Plan, both of which were submitted as part of DCC planning reference 2475/18 for the Dublin City Council residential development, which has recently completed along the north of the SDRA, indicate that the 1030mm culvert crossing the site was once a main culverted watercourse of the Abbey Stream (a historical man-made distributary of the Poddle River), but that the Abbey Stream flow was diverted to the stormwater culvert in Donore Avenue many years ago, with only an overflow connection to the culvert crossing the SDRA remaining. Both above accounts are in agreement with the description of the Abbey Stream and nearby watercourses provided in the textbook, The Rivers of Dublin - Clair L. Sweeney, Gerard O'Connell & Michael Curtis 2017.

During pre-planning discussions with DCC Drainage Planning Department, it was agreed that the extent of the stormwater culvert crossing the southern boundary of the St. Teresa's church property (Reference 7 in Figure 2.1) would be surveyed to establish flow rates within the culvert, its condition and to confirm if any private connections to the culvert exist. This survey work was carried out between August and November 2019 and established the following:

- The starting point of this culvert at the southern corner of the church property does not
  have an access manhole. There is a 225mm diameter pipe through an end wall connecting
  the end of the culvert to the manhole on the stormwater culvert in Donore Avenue. The
  pipe invert is approximately 700mm above outfall invert of the manhole.
- On opening the manhole which is located within the adjacent church grounds, standing water was present in the culvert to a height of approximately 750mm below surface level. There was no flow observed in the culvert. This indicates that there is no downstream outflow from the culvert and that the water entering the culvert either from direct drainage connections or because of groundwater seepage, is static at the overflow level of the manhole connecting this culvert to the culvert in Donore Avenue, which acts as the outflow point for any water flows into the culvert. As part of the survey works, the culvert was pumped out, a significant amount of silt was removed to facilitate a CCTV survey.
- The CCTV survey discovered that a concrete wall is present in the culvert at the west boundary church property. The wall closes off this end of the culvert except for a 225mm diameter outfall pipe which connects to a manhole on the 450mm diameter line running south to north along the west boundary of the Player Wills site. As referenced earlier, that manhole is permanently flooded, with no downstream connection.

Document No. 19.117-BGIR-01 Page 9 of 182

A drainage survey was also carried out within the adjacent church property. This survey
confirmed that all the drainage lines within the church property connect to a combined
sewer within Donore Avenue and that there are no connections to the stormwater culvert.

In summary, it has been established that the extent of the culvert shown on the local authority maps which extends across the boundary between the Player Wills site and the adjacent church property exists, but is permanently flooded to the level of the overflow into the culvert in Donore Avenue and that the culvert caters for surface water runoff only from the northern area of the Player Wills car park surface and discharges this runoff via the overflow connection to the stormwater culvert in Donore Avenue.

## 2.2.2.3 Drainage Within Area of Demolished St. Theresa's Gardens Flats

Reference 6 in Figure 2.1 is a 300/375mm diameter stormwater pipe which extends from the boundary with the rear of the Coombe hospital, through the old St. Teresa's Gardens flats. It flows in a north-east direction and connects to the stormwater culvert in Donore Avenue. DCC have advised that while this line required removal of silt and some repair work during the exploratory works carried out in 2019, it remains a live sewer.

#### 2.3 OTHER DEVELOPMENTS PLANNED AND UNDER CONSTRUCTION

The Bailey Gibson site is located within SDRA 12 lands that also encompass the Player Wills Site, and Dublin City Council (DCC) lands and the Coombe Hospital Site. A portion of the DCC lands, along the northern boundary of the SDRA, have recently been developed with multi-storey residential accommodation – DCC Planning Ref 2475/18. An integrated drainage strategy has been developed for the relevant sections of the SDRA with plans for development, covering the Bailey Gibson site, the Player Wills site and the adjacent DCC owned land which is the location for the proposed Land Development Agency residential development, known as the LDA Donore Project. This site wide strategy includes proposals for integrated site wide stormwater management and foul drainage. A site wide drainage strategy layout which details how this integrated approach will be achieved, while also allowing for separate and development of each of the sites, is included with the submitted civil engineering drawings. This strategy ensures that the proposed Bailey Gibson development can be delivered in full has no reliance on planning permissions on adjacent development sites.

#### 2.4 Proposed New Site Wide Surface Water Drainage System Overview

DCC Drainage Planning Department required that consideration be given to provision of integrated stormwater management across the proposed development site, the adjacent Player Wills site and adjoining LDA Donore Project site, all contained within SDRA 12, not only the individual sites. As outlined in 2.3, a drainage strategy has been developed and presented to DCC drainage planning department representatives and this strategy plan is provided as part of submitted civil engineering drawings. Development of these sites will occur in different stages and as a result, the stormwater management and drainage strategy includes provision to account for this staging, while also ensuring that each stage can be delivered in its permanent end stage without reliance on works associated with planning applications or planned works on adjacent development sites.

#### 2.4.1 Bailey Gibson Site

The Bailey Gibson site is located in the south-west corner of SDRA 12. The natural fall across the site is from south-west to north-east. As noted in 2.1, there are no public stormwater drains in the streets directly adjacent to the site.

To facilitate a gravity connection to the public stormwater network and ensure no stormwater flows from any part of the proposed development site are directed to the combined sewer network, the new stormwater drainage system for the Bailey Gibson development will flow generally northeast, through Players Park to the east of the Bailey Gibson site and the multi-sport playing pitch and its surrounds, before finally discharging to the existing stormwater culvert in Donore Avenue, close to Ebenezer Terrace. This stormwater drainage system has also been designed to cater for stormwater runoff from the LDA Donore Project land in the northwest and west section of SDRA 12.

The multi-sport playing pitch surface which forms part of this application, shall be a fast-draining synthetic or similar type surface. Runoff from the pitch shall be attenuated by means of a hydrobrake located in the final manhole prior to discharge to the main surface water network upstream of the pitch side attenuation tank. Attenuation storage for the surface area of the pitch only shall be provided by a minimum 250mm deep crushed rock layer (minimum 25% void ratio) beneath the pitch surface.

The proposed Players Park to the east of the Bailey Gibson site, which also forms part of this application, will have a significant area of soft landscaping throughout. Hard paved surfaces forming footpaths through the park will all drain to filter strips located along the verge/kerbline of each footpath or to tree-pits. From here, the stormwater will filter into the permeable hardcore build-up beneath the full area of the paved surface above. Essentially, this shall ensure that all stormwater in the park shall be capable of discharging to ground over the full surface area of the park. Due to the poor permeability of the boulder clays which are present at this site, and to ensure the ongoing functionality of the park during and after high intensity storm events, the filter strips will incorporate a land drain which will have an overflow connection to the main surface water network.

Part of the stormwater management strategy includes the construction of a stormwater attenuation tank to the north side of the proposed multi-sport playing pitch. As discussed in the following sections of this report, this attenuation tank has been sized to cater for the full Bailey Gibson site, the LDA Donore project site to the west and northwest of the SDRA and any runoff from Players Park to the east of the Bailey Gibson site. The Causeway Flow network model and tank sizing calculations are included in Appendix III of this report.

As indicated most clearly on drawing C1026 - Proposed Site Wide Drainage Strategy Plan (Application Area and Player Wills and LDA Donore Project Sites), there is an area within the proposed Bailey Gibson development application boundary which is also included within the permitted Player Wills development site. A condition of the Irish Water Confirmation of Feasibility for the proposed Bailey Gibson development requires that stormwater runoff over an area of 4326m2 (refer to 3.2 for area calculation), which currently discharges to the combined sewer culvert in Donore Avenue, be redirected to the surface water drainage network, thereby facilitating the extra foul flows which will be generated by the Bailey Gibson development. Except for the overlapping area within the permitted Player Wills development site, there is no direct stormwater runoff from the proposed development site to the combined sewer culvert in Donore Avenue. However, a significant proportion of the permitted Player Wills site does currently discharge stormwater to the combined sewer in Donore Avenue. By including this overlapping area of the permitted Player Wills SHD site in the Bailey Gibson planning application, this ensures that the required area of stormwater removal can be carried out within the proposed development planning permission, and thus maintain complete independence from reliance on any other planning permissions. The stormwater runoff from this overlapping area shall be attenuated through its own

attenuation tank and flow control device with outflow from the tank limited to 2l/s prior to discharge to the main surface water network for the proposed development. The provision of an attenuation tank for runoff from this area will eliminate an otherwise significant impact on the size of the pitch side attenuation tank, which will attenuate flow from the remainder of the development. It also provides a level of independence from the remainder of the Bailey Gibson stormwater network which is required due to the interaction with the permitted Player Wills development.

If the permitted Player Wills development was to proceed after the Bailey Gibson development, the tank and upstream drainage infrastructure in this area could be removed and the new drainage infrastructure pertaining to the Player Wills development constructed, with no impact on the remainder of the Bailey Gibson development drainage infrastructure. As outlined in 2.4.2, the new drainage infrastructure for the Player Wills development will result in a much greater area of stormwater removal from the combined sewer in Donore Avenue, thus maintaining compliance with Irish Water's requirements.

Conversely, if the Player Wills development were to be constructed prior to the Bailey Gibson development, the required removal of stormwater would occur as a result of the construction of the Player Wills development. The drainage infrastructure related to the Bailey Gibson development shown in this area would then not be required and there would be no impact on the remaining Bailey Gibson drainage infrastructure.

Therefore, in all potential scenarios, the provision of this area of the permitted Player Wills development site within the proposed Bailey Gibson site boundary will ensure that the drainage infrastructure for each development can be constructed in full compliance with the planning permission, the DCC drainage planning department requirements and Irish Water Confirmation of Feasibility conditions.

#### 2.4.2 Player Wills Development Site

The Player Wills development site which recently received planning permission from An Bord Pleanála, covering an area of 2.78 hectares, is located to the southeast of SDRA 12. The Player Wills development will have its own stormwater drainage system, independent of the remainder of the SDRA 12, with its own independent discharge connection to the stormwater culvert in Donore Avenue, at the northeast corner of that site. The permitted Player Wills SHD includes provision of separate foul and surface water drainage systems, which will result in removal of all stormwater runoff from the site entering the public combined sewer culvert in Donore Avenue. As outlined previously, the delivery of the permitted Player Wills development will render the proposed surface water drainage infrastructure in the overlapping area between the proposed Bailey Gibson development and the permitted Player Wills development redundant, and the delivery of the permitted Player Wills development will maintain compliance with the Irish Water condition for removal of stormwater runoff from the combined sewer in Donore Avenue.

#### 2.4.3 Dublin City Council SDRA 12 Lands

#### 2.4.3.1 Part 8 DCC Housing Development Under Construction

A portion of the DCC lands, along the northern boundary of the SDRA, have recently been developed – DCC Planning Ref 2475/18. The stormwater drainage system for that development, designed by others, is a standalone system, with stormwater attenuation and other SuDS measures applicable to that site only. The new stormwater drainage for that development serves the new road parallel to the northern boundary, along with the buildings themselves. The design and levels of that stormwater system mean there will be no significant interaction with the drainage network for the proposed development.

Document No. 19.117-BGIR-01 Page 12 of 182

## 2.4.3.2 LDA Donore Project Development Site

As outlined in 2.4.1 the stormwater drainage network within LDA Donore Project development site will connect with the stormwater sewer to be constructed between the Bailey Gibson site and the multi-sport playing pitch. Stormwater attenuation for the LDA Donore Project will be catered for within the proposed attenuation tank to be constructed to the north of the pitch, which forms part of this application. BMCE have been engaged extensively with the LDA's design team to produce an integrated and coordinated design for stormwater management.

## 2.4.4 Proposed Sewer Diversions

To facilitate the development, various pipe diversions are necessary. Refer to drawing C-1026 Proposed Site Wide Drainage Strategy Plan (Application Area & Player Wills and DCC Sites) which has been submitted as part of this planning application.

As outlined in 2.2.2.1, there is a 450mm diameter stormwater pipe which runs from south to north and is located along the boundary between the Players Wills site and DCC lands. Given that this pipe has live upstream connections and currently has no downstream connection to the public sewer network, this pipe will be diverted into a new stormwater drain which will be constructed as part of the Bailey Gibson development, from where it will be discharged into the stormwater culvert in Donore Avenue.

As outlined in 2.2.2.3, the 300/375mm diameter stormwater sewer which extends through the old St. Teresa's Gardens flats area is still live. To facilitate development of the proposed multi-sport playing pitch, this drain will be diverted to the north of the pitch before reconnecting to its existing outfall connection to the stormwater culvert in Donore Avenue.

#### 2.5 PROPOSED NEW SURFACE WATER DRAINAGE SYSTEM - BAILEY GIBSON SITE

The proposed surface water drainage system is designed to comply with the 'Greater Dublin Strategic Drainage Study (GDSDS) Regional Drainage Policies Technical Document – Volume 2, New Developments, 2005' and the 'Greater Dublin Regional Code of Practice for Drainage Works, V6.0 2005'. CIRIA Design Manuals C753, C697 and C609 have also been used to design the surface water drainage system within the site.

#### 2.5.1 Catchment Area

The catchment area of the new stormwater drainage system is 6.667ha (total drained area) in size. This catchment covers the Bailey Gibson development site, the proposed Player Park and multisport playing pitch site and also the adjacent LDA Donore Project site. The different drained areas within the catchment will have different SuDS measures which will have an influence on the runoff coefficients for each area. The more porous the material, the lower the runoff coefficient. Materials in the area will consist of, but not limited to; Green roof structures, solid roofs, impermeable hard landscaped areas, landscaped tree pits incorporating filter strips, rain gardens and a swale. Stormwater runoff from the entire catchment will be collected in an underground pipe network.

## 2.5.2 Estimation of Greenfield Runoff Rate

In accordance with the IH124 method, the greenfield runoff for existing undeveloped sites measuring less than 50ha can be estimated using the following formula:

Qbar<sub>rural</sub> (in  $m^3$  /s) = 0.00108 x (0.01 x AREA)<sup>0.89</sup> x SAAR<sup>1.17</sup> x SPR<sup>2.17</sup> where:

- Qbar<sub>rural</sub> is the mean annual flood flow from a catchment
- AREA is the area of the catchment in ha.
- SAAR is the standard average annual rainfall for the period 1981-2010 Annual Average Rainfall Grid produced by Met Éireann.

Document No. 19.117-BGIR-01 Page 13 of 182

SPR is Standard Percentage Runoff coefficient for the SOIL category – geotechnical report.

Rainfall data for the site was sourced from an Annual Average Rainfall (AAR) Grid (1981-2010) produced by Met Éireann (Available from: http://www.met.ie/climate/products03.asp). The rainfall data for the Irish Grid Coordinates closest to the site indicates a SAAR value of 721mm is appropriate.

Based on the site investigation referenced above, low permeability clays are present at the subject site. On this basis, it is appropriate to use a SOIL Type 4 for the calculations.

Therefore, Qbar<sub>rural</sub> for a 50ha site has been calculated as follows:

```
Qbar<sub>rural</sub> (for a 50ha site) = 0.00108 \times (0.01 \times 50)^{0.89} \times 721^{1.17} \times 0.45^{2.17}

Qbar<sub>rural</sub> (for a 50ha site) = 0.22738 \text{ m}^3 \text{/s}

= 227.385 \text{ l/s}
```

Interpolating linearly, and excluding the overlapping area with the permitted Player Wills site (as this may potentially be removed from the catchment by future development), this corresponds with a Qbar figure for the drained area (6.67Ha total area - 0.447Ha overlap drained area with Player Wills site = 6.22ha) of 28.3l/s.

## 2.5.3 Flow Network Model Inputs

In addition to the SAAR value given above, the Causeway Flow software used for the surface water network modelling, requires inputs to accurately model the design rainfall events for the site. The following process is used to obtain the data;

- A request was submitted to Met Eireann for the Rainfall Return Period table relating to the Irish Grid Coordinates of the subject site.
- The value in the table that corresponded with 5 year return period and 60 minute storm duration was taken as the M5-60, which is 16.4 for the subject site.
- The value in the table that corresponded with 5 year return period and 2 day storm duration was taken as the M5-2D, which is 59.1 for the subject site.
- Dividing M5-60 by M5-2D, the Ratio-R was calculated as 0.277.

Full calculations for each of the two attenuation tanks on this site and the relevant pipe networks are provided in Appendix III.

## 2.5.4 Discharge Strategy

Stormwater runoff within the catchment of the proposed development, including the Bailey Gibson, Players Park and multi-sport playing pitch sites, all of which are included in this application, as well as the LDA Donore Project site to the west, will be attenuated in a below ground attenuation tank, to be located to the northern side of the multi-sport playing pitch. Stormwater will finally discharge at an attenuated rate of QBar for the site, to the stormwater culvert in Donore Avenue.

#### 2.6 COMPLIANCE WITH THE PRINCIPLES OF SUSTAINABLE DRAINAGE SYSTEMS

#### 2.6.1 Compliance with the Principles of GDSDS

The proposed development will be designed in accordance with the principles of Sustainable Drainage Systems (SuDS) as embodied in the recommendations of the Greater Dublin Strategic Drainage Study (GDSDS) and will significantly reduce run-off rates and improve storm water quality discharging to the public storm water system. The GDSDS addresses the issue of sustainability by requiring designs to comply with a set of drainage criteria which aim to minimize the impact of

Document No. 19.117-BGIR-01 Page 14 of 182

urbanization by replicating the run-off characteristics of the greenfield site. The criteria provide a consistent approach to addressing the increase in both rate and volume of run-off, as well as ensuring the environment is protected from any pollution from roads and buildings. These drainage design criteria are as follows:

- Criterion 1 River Water Quality Protection
- Criterion 2 River Regime Protection
- Criterion 3 Flood Risk Assessment
- Criterion 4 River Flood Protection

The requirements of SuDS are typically addressed by provision of the following:

- Interception storage
- Treatment storage (commonly addressed in interception storage)
- Attenuation storage
- Long term storage (not applicable if growth factors are not applied to Qbar when designing attenuation storage)

## 2.6.2 Compliance with the principles of the CIRIA C753 SuDS Manual

The C753 SuDS Manual explains that the primary function of SuDS measures is to protect watercourses from any impact due to the new development. However, SuDS can also improve the quality of life in a new development and urban spaces by making them more vibrant, visually attractive, sustainable and more resilient to change. That document explains the wider social context of SuDS and how SuDS can deliver high quality drainage while supporting urban areas to cope better with severe rainfall both in the present and the future.

There are four main categories of benefits that can be achieved by SuDS:

- 1. Water Quantity (mitigate flood risk & protect natural water cycle)
- 2. Water Quality (manage the quality of the runoff to prevent pollution)
- 3. Amenity (create and sustain better places for people)
- 4. Biodiversity (create and sustain better places for nature)

## 2.6.3 SuDS Measure Selection

Below are the applicable SuDS measures which have been chosen for the site. The runoff generated from the site will be attenuated in a below ground attenuation structure located to the north of the multi-sport playing pitch. The total runoff will be controlled below Qbar for the site. Refer to BMCE drawings C1050, C1250, C1251 and C1252 for plans and details of the full list of proposed SuDS measures and refer to the Causeway Flow calculations appended on this report.

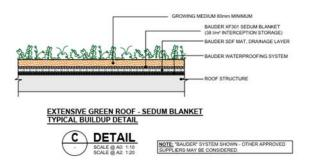
#### 2.6.3.1 Green Roofs – General

Green roofs are areas of living vegetation, installed on the top of buildings. They provide water quality, water quantity, amenity and biodiversity benefits. Green roofs also intercept rainfall at source reducing the reliance on attenuation storage structures.

## 2.6.3.2 Green Roofs – Extensive

Extensive green roofs have low substrate depths and therefore low loadings on the building structure, they are lightweight and have low cost to maintain. These systems cover the roof area with hardy, slow growing, drought resistant, low maintenance plants and vegetation, such as sedums. The planting usually matures slowly, with the long-term biodiverse benefits being the

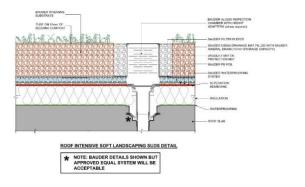
sought-after results. These roofs are typically only accessed for maintenance and are usually comprised of between 20mm – 150mm overall total depth.



Extensive green roofs have the effect of providing some initial storage of rainwater, while also reducing the rate at which rainwater from heavier rainfall events will discharge to the main attenuation tank. It can also help to filter the run-off from heavier rainfall events which will discharge to the main attenuation tank. It can also help to filter the run-off, removing any pollutants and resulting in a higher quality of water discharging to the drainage system. A "Bauder Sedum Blanket" system, or similar, will be provided on the roof to intercept and retain 38 litres/m² (i.e. 38mm). Since these roofs are exposed to the Irish climate, there is a high probability will not be completely dry, and the storage capacity will be compromised. Thus, the more conservative approach of using 12 litres/m² will be used in the modelling software. Please refer to drawing C1250 for the detailed section.

#### 2.6.3.3 Green Roofs – Intensive

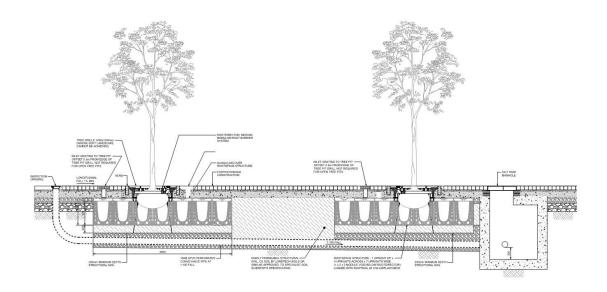
Intensive green roofs are designed to sustain more complex landscaped environments that can provide high amenity and biodiverse benefits. They are planted with a range of plants, including grasses, shrubs, trees and may also include water features, as well as hard landscape paved areas. They are designed to be accessible and normally require regular maintenance.



Intensive paved roofs will be proposed on some of the blocks roofs, in the public amenity areas, and in the courtyard podium areas over the basement. The use of intensive green roofs will also allow for the planting of large shrubs, small trees, and small water features.

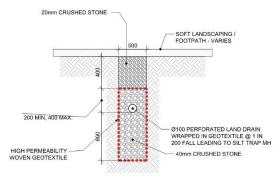
#### 2.6.3.4 Interconnected Tree Pits

The site contains tree pits to treat and intercept runoff from neighbouring road surfaces. These systems also allow some direct infiltration to the ground since they will be lined with permeable geotextile material and founded at a low level. In each case there is a slotted drainage pipe above the base which collects and re-directs filtered excess runoff to the stormwater network.



## 2.6.3.5 Infiltration/Filter Trenches

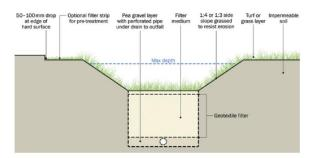
Infiltration trench systems are shallow landscaped depressions adjacent to the roadway. The trenches collect, intercept and treat the road runoff. Filter trenches can reduce the runoff rates and volumes of surface water. They treat pollution using engineered soils and vegetation. They are very effective in delivering interception and treatment storage. By including filter strips within the depression, the effectiveness of the overall system, in meeting the requirements of water quality, water quantity, amenity and biodiversity is significantly improved.



## **INFILTRATION TRENCH DETAILS**

#### 2.6.3.6 Swales

Swales are shallow, flat bottomed, vegetated open channels designed to convey, treat and often attenuate surface water runoff. When incorporated into the site design, they can enhance the natural landscape and provide aesthetic and biodiversity benefits.



Document No. 19.117-BGIR-01 Page 17 of 182

#### 2.6.3.7 Attenuation Tanks

Attenuation tanks are used to create below-ground void space for the temporary storage of surface water before infiltration or controlled release to the public sewerage system. It is proposed to provide an attenuation system in the north of the proposed multi-sport playing pitch. The proposed storage system will be designed to accommodate a 1 in 100-year storm with 20% climate change and will form the last part of the SuDS management train. A flow control device will be fitted downstream of the attenuation system in order to restrict the flow QBar for the proposed development. A second attenuation tank will be located in the southeast area of the site to with a flow control to restrict outflow from the overlapping area of the Player Wills site to 2l/s before discharge to the main Baley Gibson surface water network.

#### 2.6.4 SuDS Management Train

The SuDS measures proposed are linked in series, and this is commonly known as a SuDS Management Train, (SMT). The SMT ensures that rainwater falling on a site is captured, conveyed, stored, intercepted, and removed of pollutant correctly and efficiently before it is discharged back into the surrounding water course of network. A robust SMT will ensure that the most effective measures are utilised in the correct sequence throughout the site. Table 26.7 (Figure 2.2 below) in the CIRIA, SuDS Manual (2015) illustrates the effectiveness of each SuDS measure along the SMT.

| SuDS component  | Interception <sup>1</sup> | Close to source/  | Secondary | Tertiary |  |
|---|---------------------------|-------------------|-----------|----------|--|
| Subs component  | interception              | primary treatment |           | treatmen |  |
| Rainwater harvesting  | Υ                         |                   |           |          |  |
| Filter strip  | Y                         | Y                 |           |          |  |
| Swale   | Y                         | Y                 | Y         |          |  |
| Filter drain  | Y                         |                   | Y         |          |  |
| Permeable pavement  | Y                         | Y                 |           |          |  |
| Bioretention  | Υ                         | Υ                 | Υ         |          |  |
| Green roof  | Y                         | Y                 |           |          |  |
| Detention basin   | Y                         | Υ                 | Υ         |          |  |
| Pond  | 2                         | Υ2                | Y         | Υ        |  |
| Wetland   | 3                         | Υ2                | Y         | Y        |  |
| Infiltration system (soakaways/<br>trenches/ blankets/basins) | T                         | T                 | '         | ,        |  |
| Attenuation storage tanks                                     | Υ·                        |                   |           |          |  |
| Catchpits and gullies   |                           | Y                 |           |          |  |
| Proprietary treatment systems                                 |                           | Υs                | Υs        | Ys       |  |

Figure 2-2: C753 SuDS Manual Table 26.7

Document No. 19.117-BGIR-01 Page 18 of 182

## Proposed SuDS management trains on this site are as follows:

## Type 1:



Figure 2-3: C753 SuDS Manual Table 26.3 Extract

## 2.6.5 SuDS Pollutant Analysis

To ensure that the SuDS measures proposed are sufficient in removing pollutants from the generated run-off, a SuDS pollutant analysis has been carried out. This is performed in conjunction with the guidelines and steps set out in Section 26.7 of CIRIA SuDS Manual (2015).

The form of pollutant to the proposed development is from surface water run-off from any roofs or hard landscaped surfaces within the development. Table 26.2 highlights the pollution hazards for different land uses (extract below Figure 2.4). The pollution hazards on site are generally 'Very Low'.

|      | Pollution hazard indices for different land use classifications  |                        |                              |  |                   |  |  |  |
|------|--|------------------------|------------------------------|--|-------------------|--|--|--|
| 26.2 | Land use   | Pollution hazard level | Total suspended solids (TSS) | Metals   | Hydro-<br>carbons |  |  |  |
|      | Residential roofs  | Very low               | 0.2                          | 0.2  | 0.05              |  |  |  |
|      | Other roofs (typically commercial/industrial roofs)  | Low                    | 0.3                          | 0.2 (up to 0.8<br>where there<br>is potential for<br>metals to leach<br>from the roof) | 0.05              |  |  |  |
|      | Individual property driveways, residential car parks, low traffic roads (eg cul de sacs, homezones and general access roads) and non-residential car parking with infrequent change (eg schools, offices) ie < 300 traffic movements/day | Low                    | 0.5                          | 0.4  | 0.4               |  |  |  |

Figure 2-4: C753 SuDS Manual Table 26.2

| Type of SuDS component                       | TSS  | Metals | Hydrocarbons |  |  |
|--|--|--------|--------------|--|--|
| Filter strip                                 | 0.4  | 0.4    | 0.5          |  |  |
| Filter drain                                 | 0.42   | 0.4    | 0.4          |  |  |
| Swale  | 0.5  | 0.6    | 0.6          |  |  |
| Bioretention system                          | 0.8  | 0.8    | 0.8          |  |  |
| Permeable pavement                           | 0.7  | 0.6    | 0.7          |  |  |
| Detention basin                              | 0.5  | 0.5    | 0.6          |  |  |
| Pond⁴  | 0.73   | 0.7    | 0.5          |  |  |
| Wetland                                      | 0.83   | 0.8    | 0.8          |  |  |
| Proprietary treatment systems <sup>5,6</sup> | These must demonstrate that they can address each of the contaminant types to acceptable levels for frequent events up to approximately the 1 in 1 year return period event, for inflow concentrations relevant to the contributing drainage area. |        |              |  |  |

Figure 2-5: C753 SuDS Manual Table 26.3

Giving the low pollution index the 'Simple Index Approach' is applied and can be summarised below;

#### **Total SuDS Mitigation Index ≥ Pollution Hazard Index**

Using Table 26.2 and Table 26.3, from the SuDS manual, we can compare the mitigation index for interconnected bioretention tree pits with the hazard index for hard paved surfaces. The results are outlined in table 2.1.

Table 2-1: Pollution Hazard Assessment

|                        | Total SuDS Mitigation Index |   | Pollution Hazard Index | Status |
|------------------------|-----------------------------|---|------------------------|--------|
| Total Suspended Solids | 0.8                         | ^ | 0.5                    | O.K.   |
| Metals                 | 0.8                         | ^ | 0.4                    | O.K.   |
| Hydrocarbons           | 0.8                         | ^ | 0.4                    | O.K.   |

From table 2.1 above it is clear that the SuDS strategy for the site is effective in removing pollutants from the surface water and therefore protecting the watercourse. A similar review for building roofs shows an acceptable level of mitigation from building green roofs.

## 2.6.6 Surface Water Attenuation Storage

The GDSDS requires that flood waters be managed within the site for a 1 in 100-year flood. The combined discharge from the system will be less than the site Qbar. The surface water will flow into a below surface attenuation tank, which has been designed for the combined Bailey Gibson, Players Park, multi-sport playing pitch and future LDA Donore Project sites.

The new surface water system within the site has been hydraulically modelled in Causeway Flow software. The system has been designed to ensure that the discharge rate from the new development catchment does not exceed the previous discharge rate from the site.

As mentioned in section 2.5.1 – the positively drained area on the full catchment area, inclusive of this application and the future DCC development site, is 6.667ha. With the runoff coefficients applied – the area reduces to 3.3ha. Please refer to the tables below for the breakdown of the calculations.

Document No. 19.117-BGIR-01 Page 20 of 18

## 2.6.6.1 Attenuation Tank Storage

Tanked attenuation will be used for most of the flow generated on the proposed development site. The main network attenuation tank will be located to the north of the proposed multi-sport playing pitch. The secondary attenuation tank will be located to the east of the site and cater for runoff from the overlapping area with the permitted Players Wills development site only prior to attenuated discharge to the main network.

The contributing areas are as follows:

Table 2-2: Tanked Attenuation Storage - Main Network Tank Adjacent to Multi-Sport Playing Pitch

| Type of areas  | Areas (Hectares) | Run-off Factor<br>Applied | Drained areas with the run-off applied |
|--|------------------|---------------------------|--|
| Soft Landscaping (incl pitch)  | 1.7275           | 0.15                      | 0.2591                                 |
| Hard Landscaping (Impermeable Surfaces drained typically to tree pits/swales/infiltrations trenches) | 1.5043           | 0.8                       | 1.2034                                 |
| Green roof – Extensive   | 1.5609           | 0.7                       | 1.0926                                 |
| Courtyard or mixed hard and soft landscaping   | 0.2668           | 0.6                       | 0.1600                                 |
| Raingarden and pavement draining to raingardens  | 1.1687           | 0.5                       | 0.5843                                 |
| Total Area to Tank   | 6.228            |                           |  |
| Total Drained Area to Tank (ha)  |                  |                           | 3.2994                                 |

Table 2-3: Tanked Attenuation Storage – Tank to East of Players Park within overlap area with the Player Wills site

| Type of areas                   | Areas (Hectares) | Run-off Factor<br>Applied | Drained areas with the run-off applied |
|---------------------------------|------------------|---------------------------|--|
| Conventionally drained roof and | 0.4470           | 0.9                       | 0.4023                                 |
| hard landscaped surfaces        |                  |                           |  |
| Total Drained Area to Tank (ha) |                  |                           | 0.4023                                 |

## 2.6.7 Interception Storage

The GDSDs requires that Interception storage, where provided, should ensure that at a minimum the first 5mm and preferably the first 10mm of rainfall is intercepted on site and does not directly pass to the receiving watercourse.

Interception storage can be attained using SuDS features which allow the rainwater to infiltrate into the ground, evaporate into the atmosphere or transpire through vegetation.

Table 2-4: Interception Storage: Required & Provided

| Interception Storage Required  |                       |
|--|-----------------------|
| Total Impermeable Area within Proposed Development Site  | 66753m <sup>2</sup>   |
| Minimum required level of interception storage as per GDSDS Table 6.3  | 5mm                   |
| ∴ Minimum Required Interception Storage = (0.005 x 62 283) = 311.415m³   |                       |
| Minimum Required Interception Storage  | 333.765m <sup>3</sup> |
| Interception Storage Provided  |                       |
| Extensive and Intensive Green Roof: Area = 15 609m <sup>2</sup>  |                       |
| (Technical Data states up to 12 litres/m² storage)   | 187.308m³             |
| Raingarden and associated paving: Area = 11 687m <sup>2</sup> (Providing up to 15 litres/m <sup>2</sup> storage) | 175.305m <sup>3</sup> |

## Interception Storage Provided

362.613m<sup>3</sup>

## 2.6.8 GDSDS Criterion Compliance

## 2.6.8.1 Criterion 1 GDSDS – River Water Quality Protection

Run-off from natural greenfield areas contributes very little pollution and sediment to rivers and for most rainfall events direct run-off from greenfield sites to rivers does not take place as rainfall percolates into the ground. By contrast, urban run-off, when drained by pipe systems, results in run-off from virtually every rainfall event with high levels of pollution, particularly in the first phase of run-off, with little rainfall percolating to the ground. To prevent this happening, Criterion 1 requires that interception storage and/or treatment storage is provided, thereby replicating the run-off characteristics of the pre-development greenfield site.

As discussed in section 2.6.7 interception storage is provided for the site by a variety of measures.

## 2.6.8.2 Criterion 3 GDSDS – Site Flooding

The GDSDS requires that no flooding should occur on site for storms up to and including the 1 in 30-year event. The pipe network and the attenuation storage volumes should be designed to accommodate such storms to ensure that no site flooding occurs although partial surcharging of the system is allowed if it does not threaten to flood.

For the 1 in 100-year event, the pipe network can fully surcharge and cause site flooding, but the top water level due to any such flooding must be at least 500mm below any vulnerable internal floor levels, and the flood waters should be contained within the site boundaries. In addition, the top water level in any attenuation device during the 100-year storm must be at least 500mm below any vulnerable internal floor levels.

The pipe network is limited in extent due to the medium-rise nature of the proposed development. Therefore, the pipes have been oversized to ensure the following:

- The system does not surcharge for the 1-year event
- The system surcharges but does not flood for the 30-year event.
- The system surcharges but does not flood for the 100-year event.

The surcharging of the system is based on the system being allowed to fill as the attenuation tank fills, because the invert of the incoming pipes is below the top of the attenuation tank. This is not a function of the pipe size.

Detailed modelling of the sewer network has been carried out using Causeway Flow software to confirm the above criteria is adequately met. The outputs are included in Appendix III.

#### 2.6.8.3 Criterion 2 & Criterion 4 GDSDS – River Regime and Flood Protection

Regardless of the rainfall event, unchecked run-off from the developed site through traditional pipe networks will discharge into receiving waters at rates that are an order of magnitude greater than that prior to development. This can cause flash flow in the outfall river / stream that can cause scour, erosion & downstream flooding. Attenuation storage is provided to prevent this occurring by limiting the rate of run-off to that which took place from the pre-development greenfield site. In the design, all the calculations were adjusted with 20% increased volumes to account for climate change. The rate at which storm drainage is discharged into the public system should not exceed the greenfield runoff rate calculated in the chapters above. The greenfield run-off rate, QBAR, can be adjusted upwards by factors appropriate to the various return periods (given in the Flood Studies Report) if long term storage is provided. Notwithstanding that significant long-term storage will be

Document No. 19.117-BGIR-01 Page 22 of 182

provided in the form of interception storage, this does not equate to full long-term storage volume provision and so growth factors will not be applied to QBAR when calculating the attenuation storage volume required.

Qbar for the full catchment has been calculated in Section 2.5.2. A hydrobrake will restrict discharge downstream of the attenuation tank. As the surface runoff flow rate generated on site will not exceed Qbar, there is no requirement for long-term storage to limit the impact on the receiving watercourse and future development.

Criterion 4 is intended to prevent flooding of the receiving system / watercourse by either;

a) limiting the volume of run-off to the pre-development greenfield volume using 'long-term storage' (Option 1) or by limiting the rate of run-off for the 1 in 100-year storm to QBAR without applying growth factors using 'extended attenuation storage' (Option 2).

Option (2) has therefore been used to comply with Criterion 4 and an attenuation volume will be provided in the proposed attenuation tank to limit the rate of discharge in the 1 in 100-year storm +20% event to QBAR without growth factors applied.

## 2.6.9 CIRIA SuDS Manual Pillars of Design

#### 2.6.9.1 Water Quantity

The "Water Quantity" design objective is to ensure that the surface water runoff from a developed site does not have a detrimental impact on people, property, or the environment, it is important to control:

- How fast the runoff is discharged from the site (i.e. the peak runoff rate) and
- How much runoff is discharged from the site (i.e. the runoff volume)

Per section 2.6.2, the attenuation tank has been designed to ensure that the new peak flow does not exceed the existing peak runoff rate. The various other SuDS measures have been implemented to limit the amount of runoff volume in accordance with the guidelines within the site boundary, by the use of interception storage.

## 2.6.9.2 Water Quality

The "Water Quality" design object seeks to ensure the surface water runoff from the site does not compromise the groundwater or surrounding water courses relating to the site.

A pollutant analysis was performed in 2.6.5 of this report which demonstrates that the water quality at discharge point to the public sewer meets with the recommendations of Section 26.7 of CIRIA SuDS Manual (2015).

#### 2.6.9.3 Amenity

The "Amenity" design objective aims to deliver attractive, pleasant, useful and above all liveable urban environments. SuDS measures should be designed to replicate the existing natural environment and blend in with the urban development.

BMCE have worked closely with the architect and landscape architect throughout the SuDS strategy design process to ensure that the measures which have been suggested and incorporated have a high sense of public use.

Document No. 19.117-BGIR-01 Page 23 of 182

## 2.6.9.4 Biodiversity

The encouragement of biodiverse environments within urban environments is incredibly important. The SuDS measures must not only replicate the pre-development surface water runoff and treatment for rainfall, but they must replicate the existing habitats pre-development. By incorporating landscaped areas, filter strips and green roofs, bio-diversity is promoted.

#### 2.6.10 SuDS Conclusion

This section of the report has comprehensively discussed the various SuDS measures which can be applied to the proposed development site and then incorporated them based on the site layout. A pollutant analysis and a series of SuDS management trains have then been developed based upon these SuDS measures to ensure the collected water is adequately treated.

Finally, the chosen SuDS measures and pipe network has been analysed using Causeway Flow Software for various rainfall scenarios to ensure that all the relevant GDSDS and Ciria C753 design criteria are met.

#### 2.7 BASEMENT DRAINAGE

Refer to Section 3.3 for basement drainage, which will be discharged to the foul sewer system in accordance with the requirements of the Greater Dublin Area Regional Code of Practice for Drainage.

Document No. 19.117-BGIR-01 Page 24 of 182

## 3.0 FOUL DRAINAGE SYSTEM

#### 3.1 EXISTING FOUL SEWER INFRASTRUCTURE

A 1060mm brick combined sewer is located within the South Circular Road with a flow direction of west to east, parallel to the southern boundary of the site. A 150mm diameter combined sewer is located in Rehoboth Place to the west of the site. The southwest corner of the proposed development site which is the site of the former Bailey Gibson salvage yard, includes a combined sewer connection to each of these public sewers. There is a combined sewer located within Donore Avenue, to the east of the Player Wills site and the proposed multi-sport playing pitch. This sewer is a 300mm diameter vitrified clay sewer up to the southeast corner of St. Teresa's church. Here, it increases in size to a 990 Brick sewer culvert. It increases again to a 1020 culvert further north along Donore Avenue as it flows towards Cork St. There is an existing 225mm diameter concrete combined sewer which extends from the Coombe hospital site, through the proposed multi-sport playing pitch site and connects to the combined sewer culvert in Donore Avenue.

Refer to Appendix II(a) for existing local authority record drawings.

#### 3.2 PROPOSED FOUL SEWER SYSTEM

The local area gradually falls from southwest to northeast. Hence, the Bailey Gibson site is located at a lower elevation than the South Circular Road, making a gravity connection for foul sewerage to the brick culvert in the South Circular Road unworkable. To facilitate a gravity connection to the public sewerage network, the new foul drainage system for the development will be constructed across the SDRA 12 Lands, connecting to the combined sewer culvert in Donore Avenue, to the east of the multi-sport playing pitch. Given that the development site has a direct connection to the designated discharge point, the foul drainage system for the proposed development will be completed in full, without reliance on drainage infrastructure to be provided as part of any other proposed or permitted development.

The existing 225mm combined sewer, which is currently located within the multi-sport playing pitch site, will be diverted to the north side of the multi-sport playing pitch and increased in size to cater for the proposed Bailey Gibson development flows as well as the adjacent LDA Donore Project flows. The foul sewer design has been carried out in accordance with the Irish Water Code of Practice for Wastewater.

A Pre-connection Enquiry was submitted to Irish Water on 29.04.2022 with details of the development proposals and foul flow calculations. A response to the Pre-Connection Enquiry was received on 11.05.2022 and confirms feasibility of a connection to the Irish Water network at this location. A copy of the Pre-Connection Enquiry and Irish Water's Confirmation of Feasibility response is included in Appendix II. To ensure that the proposed development foul flows can be catered for in the public foul drainage system, Irish Water require the removal of surface water runoff from the receiving combined sewer. As outlined in 2.4.1, the proposed development includes for removal of this area of surface water runoff to the combined public sewer in Donore Avenue and diversion of same to the stormwater drainage network. The minimum area of stormwater discharge to be removed from the combined sewer is calculated as follows:

Peak Flow Offset Ratio 3 Surface Water: 1 Foul Water
Rainfall Intensity from 1Year 15minute storm = 5.8mm
Runoff Coefficient = 0.9 (Conventionally drained impermeable pavement and roof)
Offset Area = 8.363l/s (peak foul flow. Refer to 3.2.2.7) \*3/5.8/4\*60\*60/0.9 = 4326m<sup>2</sup>

Document No. 19.117-BGIR-01 Page 25 of 182

The developed design was submitted to Irish Water for design vetting on 01.06.2022. Irish Water issued a Statement of Design Acceptance on 02.06.2022. A copy of the Statement of Design Acceptance letter is included in Appendix II.

A diversion application for the proposed diversion of the existing combined sewer which currently runs beneath the proposed multi-sport playing pitch was submitted to Irish Water on 21.12.2021. Irish Water issued a Diversion Confirmation of Feasibility on 11.03.2022. A copy of the Diversion Confirmation of Feasibility is included in Appendix II.

#### 3.2.1 Foul Flow Calculations

#### **Bailey Gibson Site**

Using Colebrook White Equation and Flow Charts for foul pipes with a roughness coefficient, ks = 1.5, a 225mm diameter pipe, with a gradient of 1:180 has a flow capacity of 36.5 L/s and velocity of 1.02 m/s. The Relative Velocity and Flow in Circular Pipe for any Depth of Flow chart confirms that for a peak discharge of 8.363 L/s, this gives a depth of flow of 0.23 and proportional velocity of 0.75. Therefore, actual velocity at peak flow = 1.02 \* 0.75 = 0.765m/s. This is between the required 0.75-2 m/s and is therefore considered adequate.

## Bailey Gibson & LDA Donore Project

Using Colebrook White Equation and Flow Charts for foul pipes with a roughness coefficient, ks = 1.5, a 225mm diameter pipe, with a gradient of 1:180 has a flow capacity of 36.5 L/s and velocity of 1.02 m/s. The relative velocity and Flow in Circular Pipe for any Depth of Flow confirms that for a peak discharge of 17.12 L/s (combined flow from Bailey Gibson and LDA Donore Project sites), this gives a depth of flow of 0.469 and a proportional velocity of 0.97. Therefore, actual velocity at peak flow = 0.97\*1.02 = 0.989 m/s. This is between the required 0.75 – 2 m/s and therefore considered adequate.

#### Combined Sewer from The Coombe Hospital – Estimated Existing Flow

The combined sewer coming from the Coombe Hospital is a 225mm diameter pipe travelling at a gradient of approximately 1:170, Using the Colebrook White Equation and Flow Charts, it has been determined that this combined sewer has a peak discharge capacity of 37L/s. It can conservatively be assumed that this pipe is working at 80% of its capacity, therefore the flow from the Coombe Hospital is estimated to be approximately 29.6 l/s.

## Combined Sewer for Bailey Gibson Site, LDA Donore Project & Coombe Hospital

Using Colebrook White Equation and Flow Charts for foul pipes with a roughness coefficient, ks = 1.5, a 300mm diameter pipe, with a gradient of 1:265 has a flow capacity of 61 L/s and velocity of 0.91 m/s. The relative velocity and Flow in Circular Pipe for any Depth of Flow confirms that for a peak discharge of 46.72 L/s (combined flows from Bailey Gibson and LDA Donore Project sites, and estimated Coombe hospital flow), this gives a depth of flow of 0.77 and a proportional velocity of 1.13. Therefore, actual velocity at peak flow = 1.13\*0.91 = 1.028 m/s. this is between the required 0.75 - 2 m/s and therefore considered adequate.

## 3.2.2 Foul Flow Summary

## 3.2.2.1 Foul Flow Calculations

## Residential

Population Equivalent = Units\*2.7

Domestic Discharge Rate = 150 litres/person/day

Daily Discharge = Population Equivalent \* Domestic Discharge Rate \* 1.1

Average Discharge = Daily Discharge/86400

Document No. 19.117-BGIR-01 Page 26 of 182

## Peak Discharge (750<Population<1000) = Average Discharge \* 4.5

## Retail

Population Equivalent = Occupancy rate of  $1/19m^2$ 

Domestic Discharge Rate = 90 litres/person/day

Daily Discharge = Population Equivalent \* Domestic Discharge Rate \* 1.1

Average Discharge = Daily Discharge/86400

Peak Discharge = Average Discharge \* 4.5

# **Childc**are

Population Equivalent = 80

Domestic Discharge Rate = 50 litres/person/day

Daily Discharge = Population Equivalent \* Domestic Discharge Rate \* 1.1

Average Discharge = Daily Discharge/86400

Peak Discharge = Average Discharge \* 4.5

## 3.2.2.2 BG1 Foul Network Summary

| <b>Development Mix</b>  | <u>Units</u>      | Daily Flow (I/day) | Average Flow (I/s) | Peak Flow (I/s) |
|-------------------------|-------------------|--------------------|--------------------|-----------------|
| Residential & Ancillary | 151 Units         | 67320              | 0.779              | 3.506           |
| Childcare               | 74 Persons        | 4070               | 0.047              | 0.212           |
| Commercial              | 322m <sup>2</sup> | 1683               | 0.019              | 0.086           |

## 3.2.2.3 BG2 Foul Network Summary

| <b>Development Mix</b>  | <u>Units</u> | Daily Flow (I/day) | Average Flow (I/s) | Peak Flow (I/s) |
|-------------------------|--------------|--------------------|--------------------|-----------------|
| Residential & Ancillary | 89 Units     | 39765              | 0.460              | 2.071           |
| Commercial              | 163m²        | 891                | 0.010              | 0.045           |

## 3.2.2.4 BG3 Foul Network Summary

| Development Mix         | <u>Units</u> | Daily Flow (I/day) | Average Flow (I/s) | Peak Flow (I/s) |
|-------------------------|--------------|--------------------|--------------------|-----------------|
| Residential & Ancillary | 52 Units     | 23265              | 0.269              | 1.212           |

## 3.2.2.5 BG4 Foul Network Summary

| Development Mix         | <u>Units</u> | Daily Flow (I/day) | Average Flow (I/s) | Peak Flow (I/s) |
|-------------------------|--------------|--------------------|--------------------|-----------------|
| Residential & Ancillary | 49 Units     | 21945              | 0.254              | 1.143           |

## 3.2.2.6 BG5 Foul Network Summary

| Development Mix         | <u>Units</u> | Daily Flow (I/day) | Average Flow (I/s) | Peak Flow (I/s) |
|-------------------------|--------------|--------------------|--------------------|-----------------|
| Residential & Ancillary | 4 Units      | 1815               | 0.021              | 0.095           |

# 3.2.2.7 Bailey Gibson Total Network Summary

| <u>Development Mix</u>  | <u>Units</u> | Daily Flow (I/day) | Average Flow (I/s) | Peak Flow (I/s) |
|-------------------------|--------------|--------------------|--------------------|-----------------|
| Residential & Ancillary | 345 Units    | 153780             | 1.783              | 8.027           |
| Childcare               | 74 Persons   | 4070               | 0.047              | 0.212           |
| Commercial              | 485m²        | 2574               | 0.029              | 0.131           |
| Total                   | -            | 160424             | 1.859              | 8.363           |

#### 3.3 PROPOSED BASEMENT DRAINAGE SYSTEM

The basement car park will be a concrete structure designed to withstand hydrostatic water pressures. The basement will have a series of gullies and drainage channels cast into the floor slab which will cater for the limited amount of run-off that enters the through ramps, service openings and from vehicles. These channels will connect to a buried gravity pipe network that will fall to a petrol interceptor. The outflow from the petrol interceptor will flow to a sump with duty and standby pumps from where it will be pumped through a rising main, to the nearest foul manhole on the main gravity system, via a standoff manhole.

Document No. 19.117-BGIR-01 Page 28 of 182

#### 4.0 WATER SUPPLY

#### 4.1 EXISTING WATER SUPPLY INFRASTRUCTURE

There is an existing 110MOPVC watermain within Rehoboth Place to the west of the site. There are two number 6inch cast iron watermains located in the South Circular Road to the south of the site. There is also an 18inch cast iron watermain located in the South Circular Road. There is a 6inch cast iron watermain located in Donore Avenue to the east of the development site. There is a 110mm MOPVC watermain in Rehoboth Avenue/Rehoboth Place to the west of the development site.

There is an existing watermain which extends through the proposed multi-sport playing pitch site and has a service connection to the Coombe Hospital. This watermain also serves the remaining blocks of St. Teresa's Gardens flats which have planning permission to be demolished.

Refer to Appendix II for existing watermain records.

#### 4.2 PROPOSED WATER SUPPLY SYSTEM

In accordance with Irish Water Code of Practice for Water Infrastructure, a new 250mm diameter watermain is proposed to service the Bailey Gibson development with a connection to the 18inch cast iron watermain in the South Circular Road.

Hydrants will be provided on the loop main in accordance with Part B of the Building Regulations and the Fire Safety Certificate's Requirements. Sluice valves will be provided at appropriate locations to facilitate isolation and purging of the system.

Twenty-four-hour storage will be provided to cater for possible shut-downs in the system.

To facilitate construction of the multi-sport playing pitch, the existing watermain, which has a live connection to the Coombe hospital, will be diverted to the south and west of the pitch, with the connection to the Coombe hospital maintained from the diverted main.

A Pre-connection Enquiry was submitted to Irish Water on 29.04.2022 with details of the development proposals and water demand calculations. A response to the Pre-Connection Enquiry was received on 11.05.2022 and confirms feasibility of a connection to the Irish Water network. A copy of the Pre-Connection Enquiry and Irish Waters letter of feasibility is included in Appendix II.

The developed design was submitted to Irish Water for design vetting on 01.06.2022. Irish Water issued a Statement of Design Acceptance on 02.06.2022. A copy of the Statement of Design Acceptance letter is included in Appendix II.

A diversion application for the proposed diversion of the existing watermain which currently runs beneath the proposed multi-sport playing pitch was submitted to Irish Water on 21.12.2021. Irish Water issued a Diversion Confirmation of Feasibility on 11.03.2022. A copy of the Diversion Confirmation of Feasibility is included in Appendix II.

At the northern end of the Bailey Gibson salvage yard end of the site, a dead end will be provided for future extension of the water supply into the LDA Donore Project site.

Document No. 19.117-BGIR-01 Page 29 of 182

## 4.2.1 Water Demand Summary

#### 4.2.1.1 Water Demand Calculations

#### Residential

Population Equivalent = Units\*2.7

Domestic Discharge Rate = 150 litres/person/day

Daily Discharge = Population Equivalent \* Domestic Discharge Rate \* 1.25

Average Discharge = Daily Discharge/86400

Peak Discharge (<750) = Average Discharge \* 5

## Retail

Population Equivalent = Occupancy rate of 1/19m<sup>2</sup> Domestic Discharge Rate = 90 litres/person/day

Daily Discharge = Population Equivalent \* Domestic Discharge Rate \* 1.25

Average Discharge = Daily Discharge/86400

Peak Discharge = Average Discharge \* 5

## Childcare

Population Equivalent = 80

Domestic Discharge Rate = 50 litres/person/day

Daily Discharge = Population Equivalent \* Domestic Discharge Rate \* 1.25

Average Discharge = Daily Discharge/86400

Peak Discharge = Average Discharge \* 5

## 4.2.1.2 BG1 Watermain Supply Summary

| <b>Development Mix</b>  | <u>Units</u>      | Daily Flow (I/day) | Average Flow (I/s) | Peak Flow (I/s) |
|-------------------------|-------------------|--------------------|--------------------|-----------------|
| Residential & Ancillary | 151 Units         | 76500              | 0.889              | 4.427           |
| Childcare               | 74 Persons        | 4625               | 0.054              | 0.270           |
| Commercial              | 322m <sup>2</sup> | 1913               | 0.022              | 0.110           |

## 4.2.1.3 BG2 Watermain Supply Summary

| <b>Development Mix</b>  | <u>Units</u> | Daily Flow (I/day) | Average Flow (I/s) | Peak Flow (I/s) |
|-------------------------|--------------|--------------------|--------------------|-----------------|
| Residential & Ancillary | 89 Units     | 45188              | 0.523              | 2.615           |
| Commercial              | 163m²        | 1013               | 0.012              | 0.060           |

## 4.2.1.4 BG3 Watermain Supply Summary

| <b>Development Mix</b>  | <u>Units</u> | Daily Flow (I/day) | Average Flow (I/s) | Peak Flow (I/s) |
|-------------------------|--------------|--------------------|--------------------|-----------------|
| Residential & Ancillary | 52 Units     | 26438              | 0.306              | 1.530           |

# 4.2.1.5 BG4 Watermain Supply Summary

| <u>Development Mix</u>  | <u>Units</u> | Daily Flow (I/day) | Average Flow (I/s) | Peak Flow (I/s) |
|-------------------------|--------------|--------------------|--------------------|-----------------|
| Residential & Ancillary | 49 Units     | 24938              | 0.289              | 1.443           |

## 4.2.1.6 BG5 Watermain Supply Summary

| Development Mix         | <u>Units</u> | Daily Flow (I/day) | Average Flow (I/s) | Peak Flow (I/s) |
|-------------------------|--------------|--------------------|--------------------|-----------------|
| Residential & Ancillary | 4 Units      | 2063               | 0.024              | 0.119           |

 Document No. 19.117-BGIR-01
 Page 30 of 182

# 4.2.1.7 Watermain Supply Summary

| <u>Development Mix</u>  | <u>Units</u> | Daily Flow (I/day) | Average Flow (I/s) | Peak Flow (I/s) |
|-------------------------|--------------|--------------------|--------------------|-----------------|
| Residential & Ancillary | 345 Units    | 174750             | 2.031              | 10.134          |
| Childcare               | 74 Persons   | 4625               | 0.054              | 0.270           |
| Commercial              | 485m²        | 2925               | 0.034              | 0.170           |
| Total                   | ı            | 182300             | 2.119              | 10.574          |

Document No. 19.117-BGIR-01 Page 31 of 182

#### **5.0 SITE FLOOD RISK ASSESSMENT**

#### 5.1 INTRODUCTION

This flood risk assessment is carried out in accordance with guidelines outlined in the OPW publication "The Planning System and Flood Risk Assessment Guidelines for Planning Authorities". The stages involved in the assessment of flood risk are listed in that publication as follows:

- Stage 1: Flood Risk Identification
- Stage 2: Initial Flood Risk Assessment
- Stage 3: Detailed Flood Risk Assessment

The OPW publication also outlines a Sequential Approach for determining whether a particular development is appropriate for a specified location in terms of flood risk. The categorization of the subject site in terms of the OPW's sequential approach is further outlined in Section 5.2 below. This Flood Risk Assessment addresses the Bailey Gibson and adjacent Players Park sites as well as the multi-sport playing pitch.

#### **5.2** FLOOD RISK IDENTIFICATION

Stage 1 identifies whether there are any flooding or surface water management issues related to the site i.e. it identifies whether a flood risk assessment is required.

The first source considered is the OPW Flood Hazard Mapping service. The OPW map report for the site shows no flood incidents have been recorded on the site or the areas adjacent to the site. The nearest, most recent flood event occurred in June 1963 on Clanbrassil Street, approximately 700m to the East of the development, and is not indicative of reoccurring events within the site area. However, the CFRAMS flood mapping shows there is a risk of flooding from the Poddle River (stormwater culvert in Donore Avenue) between the 10% the 1% and Annual Exceedance Events (1 in 10 and 1 in 100 year events respectively), occurring within the proposed multi-sport playing pitch area to the north of the site, and the existing church grounds site to the south of the multi-sport

area to the north of the site, and the existing church grounds site to the south of the multi-sport playing pitch site. The flood extents to the north of the site are clearly influenced by the layout of the St Teresa's Gardens complex, which has been significantly altered by the demolition of the majority of the blocks of flats since the flood mapping exercises were completed. Similarly, this area is at a lower elevation than the rest of the development, minimising any risk from overland flow. However, the flooding which occurs will be assumed to remain a risk for the proposed development. The relevant maps are provided in Appendix I.

All rain falling on the site will undergo two stage treatment, and all stormwater drains will be sized based on stormwater flows calculated using the simulation package Causeway Flow. Therefore, the risk of pluvial flooding within the site is negligible.

The possibility of Fluvial or Tidal flooding on the site is considered utilizing the guidelines outlined in Chapter 3 of the OPW publication referenced in section 5.1 and with the Eastern CFRAMS (Catchment Flood Risk Assessment and Management) study, which is an overall study undertaken by the OPW.

Document No. 19.117-BGIR-01 Page 32 of 182

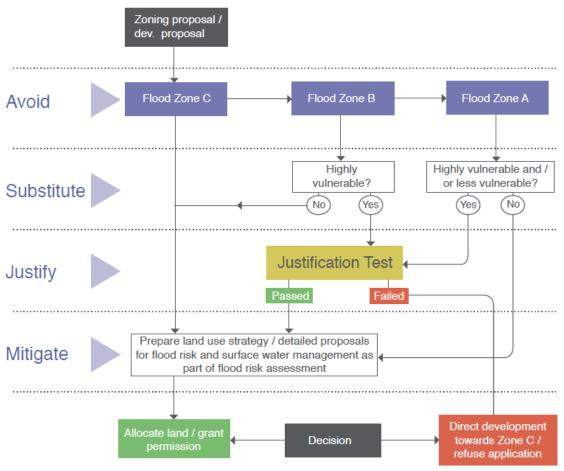


Figure 5.1 – Sequential approach mechanism in the planning process

As outlined in the OPW publication, new developments are divided into three categories which are as follows:

- Highly Vulnerable Development
- Less Vulnerable Development
- Water-compatible Development

The residential component of the proposed development comes under the heading of Highly Vulnerable Development. The portion of the development where the multi-sport playing pitch and surrounding landscaping is proposed, comes under the heading Water Compatible Development. Geographical areas are similarly divided into three categories, based on their risk of river and tidal flooding. The three categories are as follows:

- Flood Zone A where the probability of flooding from rivers and the sea is highest (greater than 1% or 1 in 100 for river flooding or 0.5% or 1 in 200 for coastal flooding).
- Flood Zone B where the probability of flooding from rivers and the sea is moderate (between 0.1% or 1 in 1000 and 1% or 1 in 100 for river flooding and between 0.1% or 1 in 1000 year and 0.5% or 1 in 200 for coastal flooding).
- Flood Zone C where the probability of flooding from rivers and the sea is low (less than 0.1% or 1 in 1000 for both river and coastal flooding i.e. all areas which are not within zone A or B).

Good data is available on possible flooding of the surrounding area to the site in the Eastern CFRAM Study by the OPW. The study is a requirement of the EU 'Floods' Directive (2007/60/EC). The PFRA map is also available and considers flood risk arising from any major source of flooding, including natural sources such as river, sea, groundwater and rainfall as well as infrastructural sources such as urban drainage systems, reservoirs, water supply systems, ESB and Waterways Ireland.

Both the OPW Flood Hazard Mapping service and the Dublin City Development Plan 2016-2022 Strategic Flood Risk Assessment (SFRA) Composite Flood Map indicate that the multi-sport playing pitch and surrounding landscaping at the north of the pitch are in Zone A, with the probability of flooding from rivers and the sea is between 10% - High Probability and 1% - Medium Probability. OPW Flood Hazard mapping indicated that flood depths in the worst case of a 0.1% Fluvial Flood event are limited to between 0-250mm above surface level for the almost the entirety of both the

event are limited to between 0-250mm above surface level for the almost the entirety of both the proposed multi-sport playing pitch, with a small area within the multi-sport playing pitch having a predicted flood depth of 250-500mm.

The Bailey Gibson and Players Park sites, are located within Flood Zone C. That is, they are not at risk of flooding from sea or rivers in events at least up to 0.1% - low probability.

The matrix shown in Figure 5.1, which is an extract from the OPW document, states whether a particular development is deemed 'Appropriate' for a geographical location.

| Development Vulnerability  | Flood Zone A       | Flood Zone B       | Flood Zone C |
|--|--------------------|--------------------|--------------|
| Highly vulnerable<br>development (including<br>essential infrastructure) | Justification Test | Justification Test | Appropriate  |
| Less vulnerable development  | Justification Test | Appropriate        | Appropriate  |
| Water-compatible<br>development  | Appropriate        | Appropriate        | Appropriate  |

Table 5.1 – Matrix of vulnerability versus flood zone

Given that the development is proposed for various uses, incorporating both external amenity development as well as residential development, the assessment of 'appropriateness' will be applied to the different types of development within the site. In accordance with the flood zone definitions outlined above, the proposed multi-sport playing pitch is located in Flood Zone A. As a water compatible development, in accordance with Figure 3.1, this is deemed Appropriate. The Bailey Gibson and Players Park sites are both within Flood Zone C. Hence, both of these sections

#### 5.2.1 River Poddle Flood Alleviation Scheme

of the development are deemed Appropriate.

A planning application has been lodged on behalf of Dublin City Council and South Dublin County Council to An Bord Pleanála, Ref 306725-20, with proposals for Flood Alleviation works on the River Poddle. The proposed works include various flood alleviation measures, principal among them being flow controls and additional flood storage upstream of the development site. The planning documentation, which is available at the website <a href="http://www.poddlefas.ie/">http://www.poddlefas.ie/</a>, includes predicated flood depth maps, based on the completed proposed flood alleviation works. Map No: E09PE\_DPOCD\_C1 Revision 0, dated Nov'18, indicates that no flooding is present across the entire St. Teresa's Gardens SDRA or the surrounding street network for the 1% AEP event. Essentially, this indicates that the proposed Poddle Flood Alleviation Scheme will result in a reduced flood risk on the proposed development site, when compared against current conditions. Since the proposed Poddle Flood Alleviation Scheme is still subject to a planning application and it is unknown at what stage the proposed works will be completed, this Flood Risk Assessment will be based upon the current CFRAM flood map information, in the knowledge that the Poddle Flood Alleviation Scheme, once completed, will result in a reduced flood risk at the proposed development site. Based on the

Document No. 19.117-BGIR-01 Page 34 of 182

latest information on the above referenced website, A decision for this application was targeted for the 26.03.2021 but has been extended on 4 occasions due to the current An Bord Pleanála workload. The latest target date for a decision stated on the website is the 24.11.2021 and has expired.

#### 5.3 INITIAL FLOOD RISK ASSESSMENT

The initial flood risk assessment should ensure that all relevant flood risk issues are assessed in relation to the decisions to be made and potential conflicts between flood risk and development are addressed. It should assess the adequacy of existing information and any flood defences. The possible sources of flood water are assessed in the table below using the "Source – Pathway – Receptor Model".

| Table5.2: The | possible | sources | of | flood | water |
|---------------|----------|---------|----|-------|-------|
|---------------|----------|---------|----|-------|-------|

| Source                   | Pathway                         | Receptor           | Likelihood     | Consequence | Risk        |
|--------------------------|---------------------------------|--------------------|----------------|-------------|-------------|
| Tidal                    | Overtop<br>Breach               | People<br>Property | Very<br>Remote | Very high   | Very<br>Low |
| Fluvial                  | Overtop<br>Breach               | People<br>Property | Remote         | High        | Low         |
| Pluvial<br>Surface water | Overflow /<br>Blockage          | People<br>Property | Unlikely       | High        | Low         |
| Groundwater              | Rising<br>groundwater<br>levels | People<br>Property | Unlikely       | Low         | Low         |

#### 5.3.1 Appraisal of the Availability and Adequacy of Existing Information and Flood Zone Maps

#### a) Tidal / Fluvial

Good data is available on possible tidal / fluvial flood risks. As discussed in detail in Section 5.2 previously, the predictive flood maps published by the OPW as part of the PRFA study provides detailed information on possible flooding of the site. These indicate that the entirety of the residential component of the proposed development site is within Flood Zone C, meaning that is not subject to flooding in events up to the 1000Year AEP event, and is therefore deemed Appropriate.

#### b) Pluvial / Surface Water

The GDSDS includes extensive information on the storm and combined sewer network for this area. Performance Maps are available giving flooding prediction and cataloguing existing hydraulic deficiencies in the network in this area – see GDSDS map given in Appendix I of this document. An extract from the 2031 System Performance Assessment Maps is also shown in Figure 3.1 below. The colour coding is as follows:

- Brown Line: Foul/Combined Sewer floods for 30year return period or less.
- Pink Line: Foul/Combined Sewer surcharges for 1 or 2year return period events
- Dark Green Line: Foul/Combined Sewer does not surcharge for 1 or 2year return period event and does not flood for a 30year return period event or below.
- Green Dot: Modelled Manhole does not flood for 5year Return Period Event

- Light Green Line: Stormwater Sewer does not surcharge for 1 or 2year return period event and does not flood for a 30year return period event or below.
- Light Blue Line: Stormwater Sewer surcharges for 1 or 2 year return period events
- Dark Blue Line: Stormwater Sewer floods for the 30year return period or less.

#### The development site is bounded by:

- 1. A 1050mm concrete stormwater sewer pipe running along the south boundary of the St. Teresa's church grounds. The Stormwater Sewer does not surcharge for 1 or 2year return period and the Modelled Manhole does not flood for 5year Return Period Event.
- 2. A 300mm combined sewer in Donore Avenue which surcharges for the 1 or 2year return period events. The proposed development will result in removal of stormwater over a surface area of 4470m² discharging into this combined sewer. All stormwater from the developed site will be attenuated before being discharged to the stormwater culvert in Donore Avenue. No stormwater from the proposed development will be discharged to the combined sewer.
- 3. A 450mm diameter stormwater sewer in adjoining DCC lands parallel to the east boundary of the Player Park, which does not surcharge for the 1 or 2year return period event and does not flood for a 30year return period event or below and the other half of which Floods for the 30year return period or less. Modelled Manhole does not flood for 5year Return Period Event. This sewer is planned to be diverted as part of the proposed development and will be connected through that development site into the stormwater culvert in Donore Avenue.
- 4. A 910-1210mm concrete culvert in Donore Avenue to the northeast of the development which does not surcharge for the 1 or 2year return period event and does not flood for a 30year return period event or below.
- 5. A 300mm diameter stormwater sewer which flows through the St. Teresa's Gardens site. The hydraulic performance map indicates that the portion of the sewer which extends through the St. Teresa's Gardens Flats floods in the 30Year event or less but that both upstream and downstream, the sewer surcharges in the 1Year or 2Year events. The maps consider the contribution of the full unattenuated hardstand area of the St. Teresa's gardens flats in the flow in this sewer. As part of this development, the sewer shall be diverted around the proposed multi-sport playing pitch. All unattenuated stormwater previously received from the St. Teresa's Gardens Flats will be removed from this sewer and no new stormwater flows from any part of the proposed development will contribute to flow in the pipe.

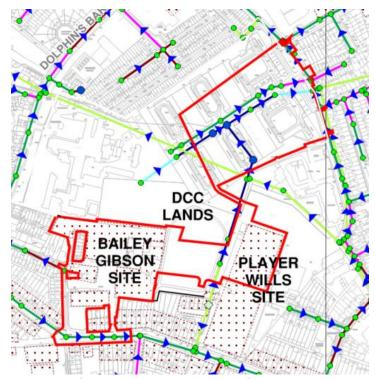


Figure 5.2 Extract from GDSDS Existing Hydraulic Performance Map 2031

#### 5.3.2 Determination of What Technical Studies are Appropriate

Given the comprehensive and detailed nature of the existing information available regarding flooding, it is not considered necessary to carry out any further analysis of the risk of tidal and fluvial flooding.

#### 5.4 DETAILED FLOOD RISK ASSESSMENT

Stage 3 involves examining potential residual risks in detail and proposing measures to mitigate or eliminate same. A detailed flood risk assessment involves the estimation of the level of flooding on the site and the performance of the development under these conditions so that a "fit for purpose" development can be delivered. Once the likely maximum flood level has been estimated, the design should be developed so that the internal ground floor levels are at a minimum, 500mm above this level. Residual flood risk may remain in other areas that for operational reasons have to be below the maximum flood level (street access, bin stores, etc.) and these areas will have to incorporate flood resilient design features and flood risk management procedures so that the risk is mitigated in so far as possible.

#### 5.4.1 Maximum Flood Levels

Maximum flood levels for the site have been established from the CFRAMS flood level and flood extents maps which is included in Appendix I. In the area to the north of the proposed development site, the 0.1% AEP (low probability) flood level map shows flood depths within part of the area of the proposed multi-sport playing pitch varying from 0-250mm and 250-500mm. The zone with flood depth of 250-500mm is limited to a localized area with existing surface level of approximately 18.00m, indicating a maximum flood level of up to 18.50m in this area. The majority of the St. Teresa's Gardens flats have been demolished since the flood study and flood maps were produced, with likely moderate changes in surface levels across the site. However, the surface levels in the area where predicted flood levels of 250-500mm in the 0.1% AEP event occurs, are unchanged from the time of preparation of the study, since the asphalt surface here forms the only vehicle entrance to the two remaining blocks of flats. Hence, the levels here are the most reliable in terms of estimating flood levels from the flood depths maps.

Document No. 19.117-BGIR-01 Page 37 of 182

On the flood extents maps, there are nodal points at which tabulated data is provided, showing predicted flood levels in the 10%, 1% and 0.1% AEP events. The nodal point closest to the proposed development site is in Donore Avenue directly east of the existing St. Teresa's church. The predicted flood level in the 0.1% AEP event here is 18.49m. This correlates well with the predicted flood level from the flood depths map. Hence 18.49m is accepted as the applicable flood level across the site.

#### 5.4.2 Check if Development Increases Flood Risk Elsewhere

The predicted flooding storage volumes within the St. Teresa's Gardens flats site was limited by the presence of the tower blocks on the site. The proposed multi-sport playing pitch, being a "Water Compatible" and hence 'Appropriate' development shall significantly increase the open surface area of the site. To ensure that flood storage is not decreased on the site, the proposed new multi-sport playing pitch levels will be maintained at or below the pre-demolition surface levels. This will effectively result in a significant increase in the available flood storage volume on the site in an area which is compatible with the predicted flooding frequency. While there is predicted flooding of the multi-sport playing pitch in events less than the 1% AEP event, it is also noted that there have been no recorded flood events at the site, to date. Hence, the proposed development will result in no change to flood storage or volumes on other sites.

Attenuation storage is to be provided on the site, designed to allow rainwater runoff from new impermeable areas to be discharged from the site at a controlled rate. The rate of discharge of the flow control, and the size of the attenuation tank, ensure there is no risk of flooding on the proposed site based on the simulation of the 1:1, 1:30 and 1:100yr storms + 20% Climate Change. The increased hard landscaped area shall be further limited by the provision of Sustainable Urban Drainage Systems, SuDS, such as green roofs, which, in conjunction with the attenuation storage, will reduce the runoff rate from the site in all storm events, further reducing the risk of flooding to other sites as a result of the development of this site.

#### 5.4.3 Check Possibility of New Surface Water Network Flooding

As part of the surface water system design, to comply with GDSDS Criterion 3 (Site Flooding), a 1year, 30year & 100year storm stimulation has been carried out on the proposed drainage system using the Causeway Flow software. The input & output data for this simulation are included in Appendix III. A 20% climate change factor has been applied. According to the Greater Dublin Strategic Drainage Study, flooding in a stormwater sewer should not occur up to the 30year event and the flood levels during a 100year event should not reach within 500mm of the finished floor levels of any building. From the simulation results it can be shown that there is no site flooding in any storm event and in all cases during the 1 in 100year storm event the top water level of surcharged manholes, is at least 500mm below the nearest vulnerable internal ground floor level. The proposed diversions and decommissioning of the existing stormwater sewers flowing through the site, shall further minimise the risk to flooding on the proposed development site.

#### 5.4.4 Justification Testing

As outlined above, the proposed development can be split into three separate zones. The Bailey Gibson and Players Park sites to the south of the development, are within Flood Zone C. Development in these areas is 'Appropriate' and no justification test is required.

Development of the proposed multi-sport playing pitch and surrounding soft and hard landscaping is classed as water compatible development. In ensuring that the development of this site does not increase flood risk elsewhere by maintaining existing surface levels, development in this zone is also 'Appropriate'.

Finally, the Dublin City Development Plan 2016-2022 Strategic Flood Risk Assessment (SFRA) has carried out Justification Testing for the assorted flood zones within the urban area. The River Poddle catchment is addressed in Appendix 3 of the above document and has identified that development on this site is essential for regeneration and expansion while achieving compact and sustainable

urban growth, as a brownfield site, and no alternate suitable lands exist within the region. As such, Dublin City Council class development within this area as Justified despite the potential flooding risks.

#### 5.5 CONCLUSION

The flood risk assessment has been carried out in accordance with the OPW publication "The Planning System and Flood Risk Assessment Guidelines for Planning Authorities".

It has been shown that the entire residential portion of the development is within Flood Zone C and not subject to flooding in events up to the 1000Year event and, therefore, deemed 'Appropriate'. It has also been shown that the multi-sport playing pitch is in Flood Zone A, but also deemed 'Appropriate' based on its classification as Water Compatible Development.

# Appendix I Flood Maps

# Appendix I (a)

# **OPW Historic Flood Mapping**



#### Summary Local Area Report

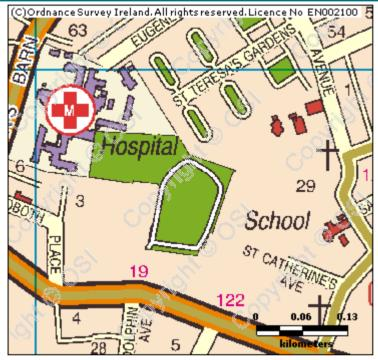
This Flood Report summarises all flood events within 2.5 kilometres of the map centre.

The map centre is in:

County: Dublin

NGR: O 142 328

This Flood Report has been downloaded from the Web site www.floodmaps.ie. The users should take account of the restrictions and limitations relating to the content and use of this Web site that are explained in the Disclaimer box when entering the site. It is a condition of use of the Web site that you accept the User Declaration and the Disclaimer.



Map Scale 1:5,229

| aı | ration | and the Disclaimer.                  |
|----|--------|--------------------------------------|
|    | Мар    | Legend                               |
|    |        | Flood Points                         |
|    |        | Multiple / Recurring<br>Flood Points |
|    |        | Areas Flooded                        |
|    | V      | Hydrometric Stations                 |
|    | /      | Rivers                               |
|    |        | Lakes                                |
|    |        | River Catchment Areas                |
|    |        | Land Commission *                    |
|    |        | Drainage Districts *                 |
|    |        | Benefiting Lands *                   |

#### \* Important: These maps do not indicate flood hazard or flood extent. Thier purpose and scope is explained in the Glossary.

#### 30 Results



1. Flooding at Lady's Lane, Kilmainham, Co. Dublin on 24th Oct

2011
County: Dublin

Start Date: 24/Oct/2011
Flood Quality Code:2

Additional Information: Reports (1) More Mapped Information



2. Flooding at Kearns Place, Kilmainham, Dublin 8 on 24th Oct
 2011
County: Dublin
 Start Date: 24/Oct/2011
 Flood Quality Code: 2

Additional Information: Reports (1) More Mapped Information



3. Flooding at Harold's Cross, Dublin City on 24th Oct 2011
 County: Dublin
 Flood Quality Code:3

Additional Information: Reports (1) More Mapped Information



4. Flooding at Bow Lane, Kilmainham, Dublin 8 on 24th Oct 2011 Start Date: 24/Oct/2011County: Dublin Flood Quality Code:3

Additional Information: Reports (1) More Mapped Information



5. Flooding at Blarney Park, Crumlin, Dublin 12 on 24th Oct 2011County: DublinFlood Quality Code:3

|     | Additional Information: Reports (1) More Mapped Information                   |                         |  |
|-----|---|-------------------------|--|
| 8   | 6. Dublin City Tidal Feb 2002   | Start Date: 01/Feb/2002 |  |
|     | County: Dublin  | Flood Quality Code:1    |  |
|     | Additional Information: Photos (32) Reports (10) Press Archive (27) More N    | Aapped Information      |  |
| 8   | 7. Liffey Lower - Dec 1954  | Start Date: 08/Dec/1954 |  |
| 8   | County: Kildare, Dublin   | Flood Quality Code:2    |  |
|     | Additional Information: Reports (4) Press Archive (2) More Mapped Information | ation                   |  |
| \   | 8. Flooding at Mount Argus Road and Kimmage Road Lower on                     | Start Date: 24/Oct/2011 |  |
| 2   | 24th Oct 2011<br>County: Dublin   | Flood Quality Code:2    |  |
|     | Additional Information: Reports (1) More Mapped Information                   |                         |  |
|     | 9. Poddle August 1986   | Start Date: 25/Aug/1986 |  |
| 9   | County: Dublin  | Flood Quality Code:2    |  |
|     | Additional Information: Reports (9) Press Archive (1) More Mapped Information | ation                   |  |
| 8   | 10. Camac August 1986   | Start Date: 25/Aug/1986 |  |
| 81  | County: Dublin  | Flood Quality Code:2    |  |
|     | Additional Information: Reports (3) More Mapped Information                   |                         |  |
|     | 11. Camac Turvey Ave Recurring  | Start Date:             |  |
| 77  | County: Dublin  | Flood Quality Code:3    |  |
|     | Additional Information: Reports (1) More Mapped Information                   |                         |  |
|     | 12. Camac Bow Bridge Recurring  | Start Date:             |  |
| 77  | County: Dublin  | Flood Quality Code:3    |  |
|     | Additional Information: Reports (1) More Mapped Information                   |                         |  |
| 1   | 13. Camac Carrickfoyle Terrace Recurring                                      | Start Date:             |  |
| Th. | County: Dublin  | Flood Quality Code:3    |  |
|     | Additional Information: Reports (1) More Mapped Information                   |                         |  |
| 1   | 14. Camac Kearns Place Recurring  | Start Date:             |  |
| 71  | County: Dublin  | Flood Quality Code:3    |  |
|     | Additional Information: Reports (1) More Mapped Information                   |                         |  |
| \   | 15. Clanbrassil Street June 1963  | Start Date: 11/Jun/1963 |  |
|     | County: Dublin  | Flood Quality Code:3    |  |
|     | Additional Information: Reports (3) Press Archive (2) More Mapped Information | ation                   |  |
| \   | 16. Rathmines Lower June 1963   | Start Date: 11/Jun/1963 |  |
|     | County: Dublin  | Flood Quality Code:3    |  |
|     | Additional Information: Reports (3) Press Archive (2) More Mapped Information | ation                   |  |
| \   | 17. Kimmage June 1963   | Start Date: 11/Jun/1963 |  |
| _   | County: Dublin  | Flood Quality Code:3    |  |
|     | Additional Information: Reports (3) Press Archive (2) More Mapped Information | ation                   |  |

Start Date: 11/Jun/1963

Flood Quality Code:3

18. Harold's Cross June 1963

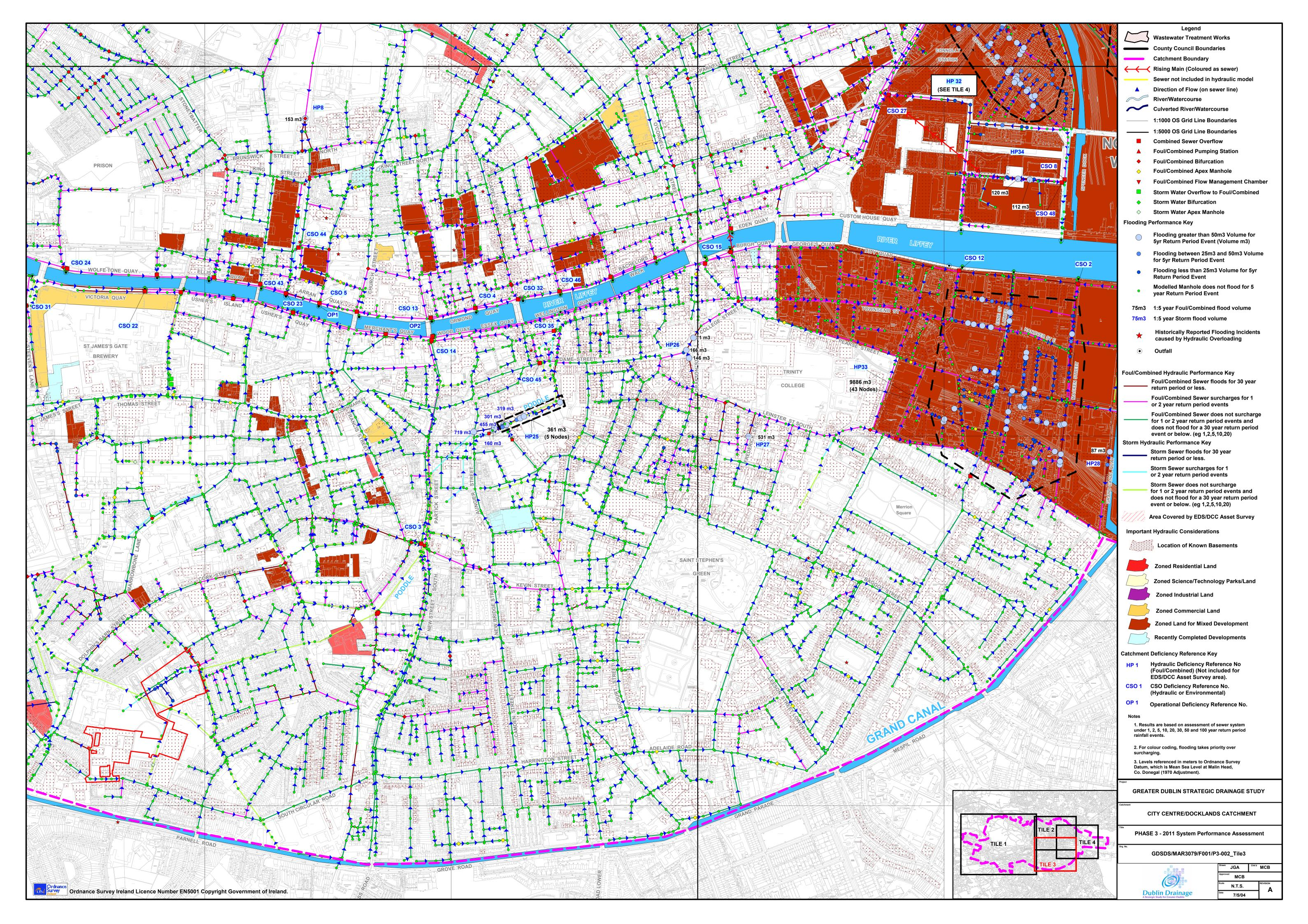
Additional Information: Reports (3) Press Archive (2) More Mapped Information

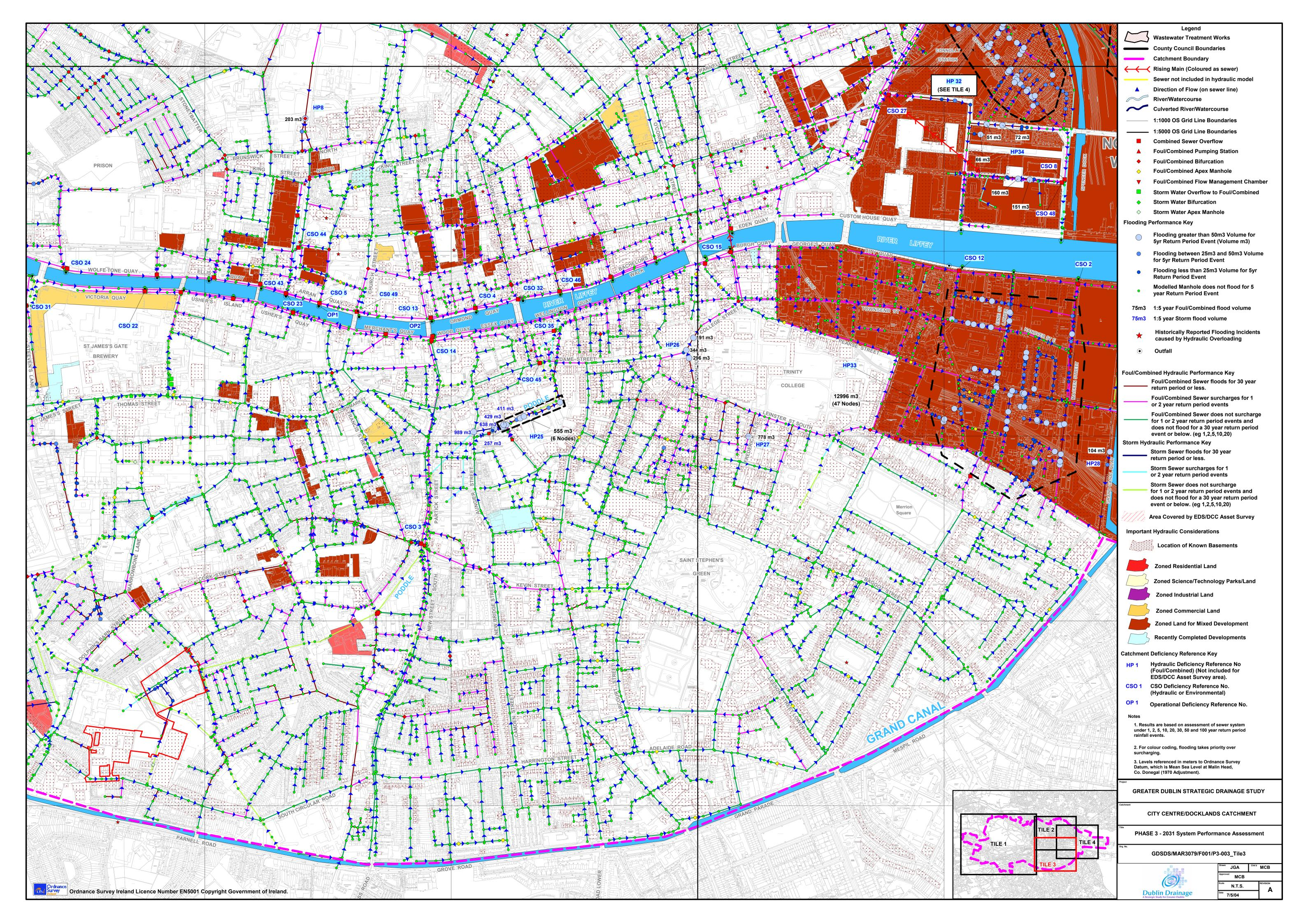
County: Dublin

| Λ        | 19. Mount Jerome Harold's Cross June 1963                                     | Start Date: 11/Jun/1963 |
|----------|---|-------------------------|
| <u> </u> | County: Dublin  | Flood Quality Code:3    |
|          | Additional Information: Reports (3) Press Archive (2) More Mapped Information | on                      |
| Α        | 20. Kimmage Mount Argus June 1963   | Start Date: 11/Jun/1963 |
| 4        | County: Dublin  | Flood Quality Code:3    |
|          | Additional Information: Reports (3) Press Archive (2) More Mapped Information | on                      |
| Α        | 21. Grafton Street June 1963  | Start Date: 11/Jun/1963 |
| <b>4</b> | County: Dublin  | Flood Quality Code:3    |
|          | Additional Information: Reports (3) Press Archive (2) More Mapped Information | on                      |
| Α        | 22. Poddle Park Nov 2000  | Start Date: 05/Nov/2000 |
| <b>4</b> | County: Dublin  | Flood Quality Code:3    |
|          | Additional Information: Reports (1) More Mapped Information                   |                         |
| Α        | 23. Poddle Tributary Marrowbone Lane Jan 1941                                 | Start Date: 21/Jan/1941 |
| 4        | County: Dublin  | Flood Quality Code:4    |
|          | Additional Information: Reports (1) More Mapped Information                   |                         |
| Α        | 24. Poddle St Claires Ave Sept 1931   | Start Date: 03/Sep/1931 |
| 4        | County: Dublin  | Flood Quality Code:3    |
|          | Additional Information: Reports (1) More Mapped Information                   |                         |
| Α        | 25. Poddle Limekiln Lane Sept 1931  | Start Date: 03/Sep/1931 |
| 44       | County: Dublin  | Flood Quality Code:3    |
|          | Additional Information: Reports (1) More Mapped Information                   |                         |
| Λ        | 26. Poddle Limekiln Lane Aug 1905   | Start Date: 24/Aug/1905 |
| 4        | County: Dublin  | Flood Quality Code:3    |
|          | Additional Information: Reports (1) More Mapped Information                   |                         |
| Α        | 27. Poddle Larkfield Mills Undated 1940s                                      | Start Date:             |
| 4        | County: Dublin  | Flood Quality Code:4    |
|          | Additional Information: Reports (1) More Mapped Information                   |                         |
| Λ        | 28. Poddle Harold's Cross undated 1940's                                      | Start Date:             |
| 4        | County: Dublin  | Flood Quality Code:4    |
|          | Additional Information: Reports (1) More Mapped Information                   |                         |
| Α        | 29. Flooding at Bridgewater Quay Apartments, Islandbridge,                    | Start Date: 24/Oct/2011 |
| 4        | Dublin 8 on 24th Oct 2011<br>County: Dublin                                   | Flood Quality Code:2    |
|          | Additional Information: Reports (1) More Mapped Information                   |                         |
| Α        | 30. Flooding at Ashling Hotel, Parkgate Street, Dublin 8 on 24th              | Start Date: 24/Oct/2011 |
|          | Oct 2011<br>County: Dublin  | Flood Quality Code:2    |
|          | Additional Information: Reports (1) More Mapped Information                   |                         |
|          |   |                         |

# Appendix I(b)

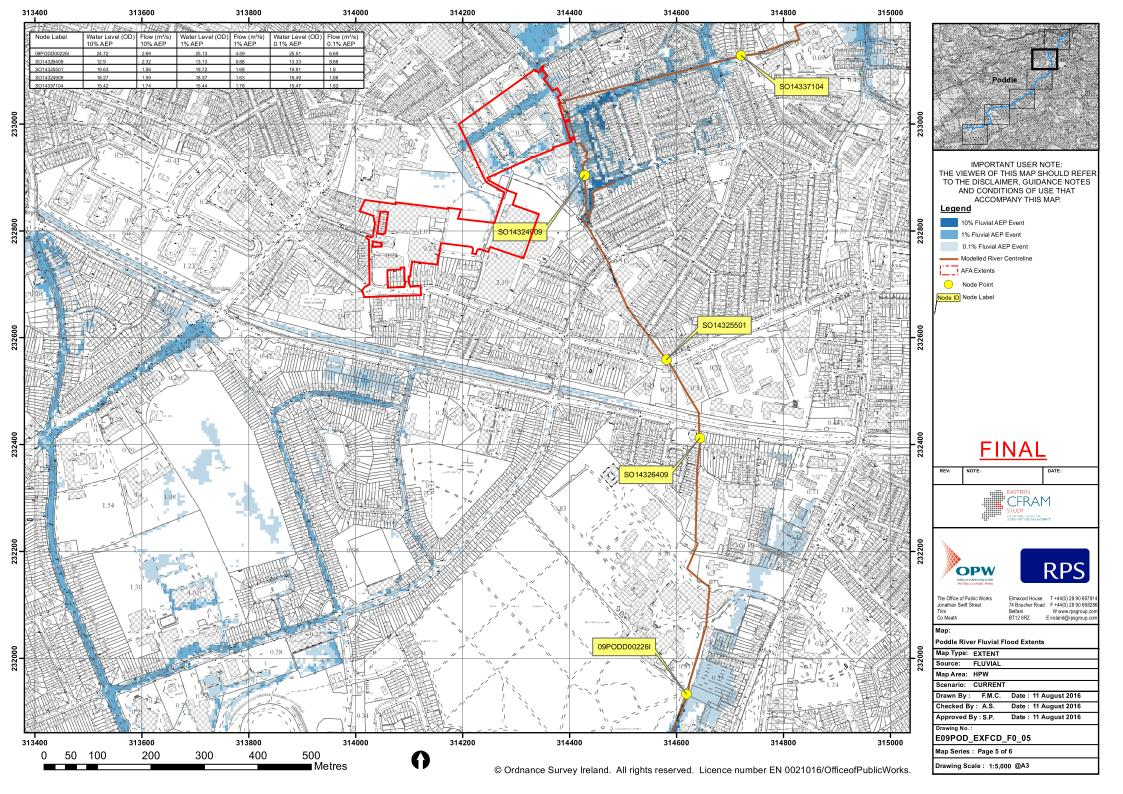
# GDSDS 2011 & 2031 Hydraulic Performance Maps

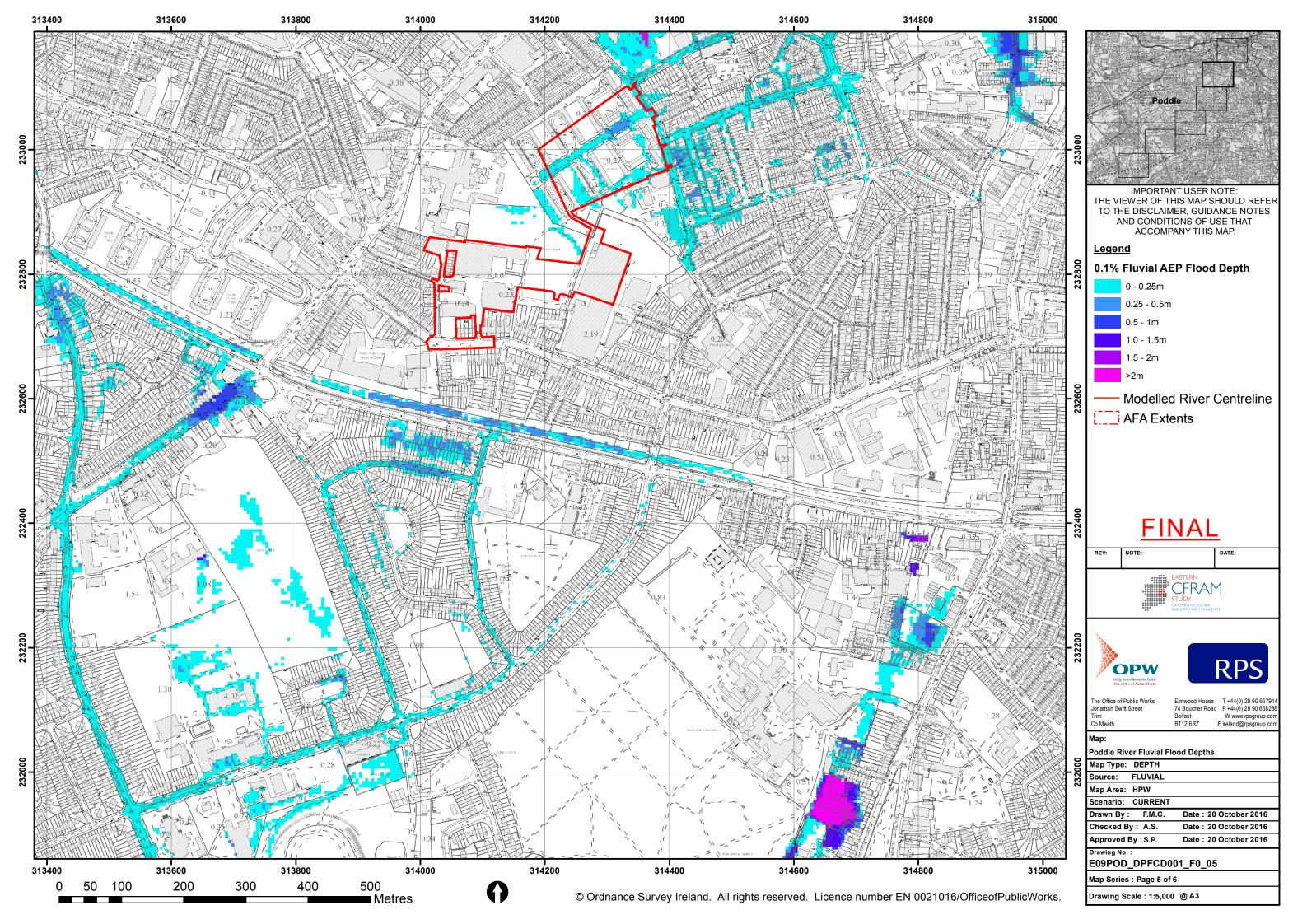


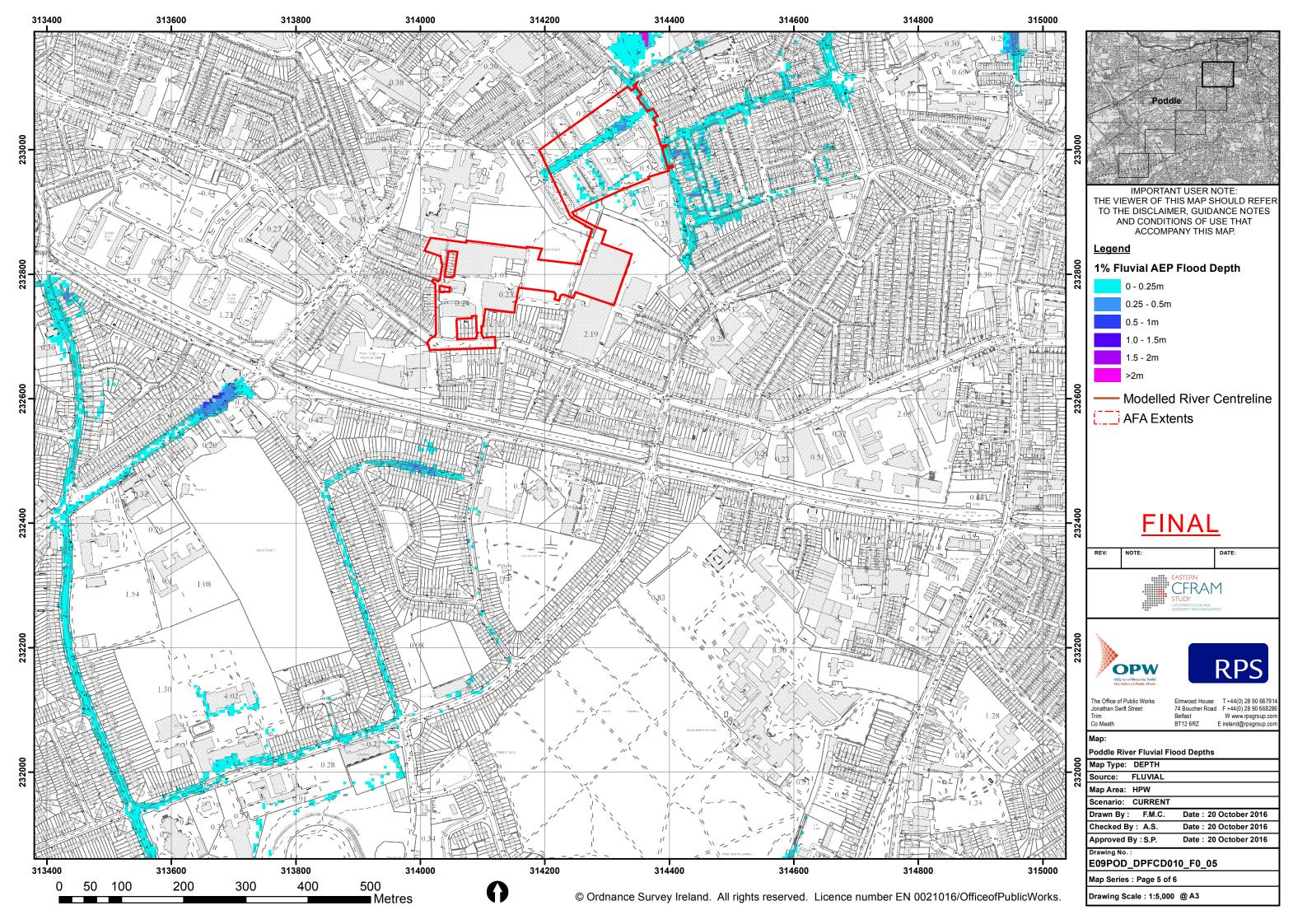


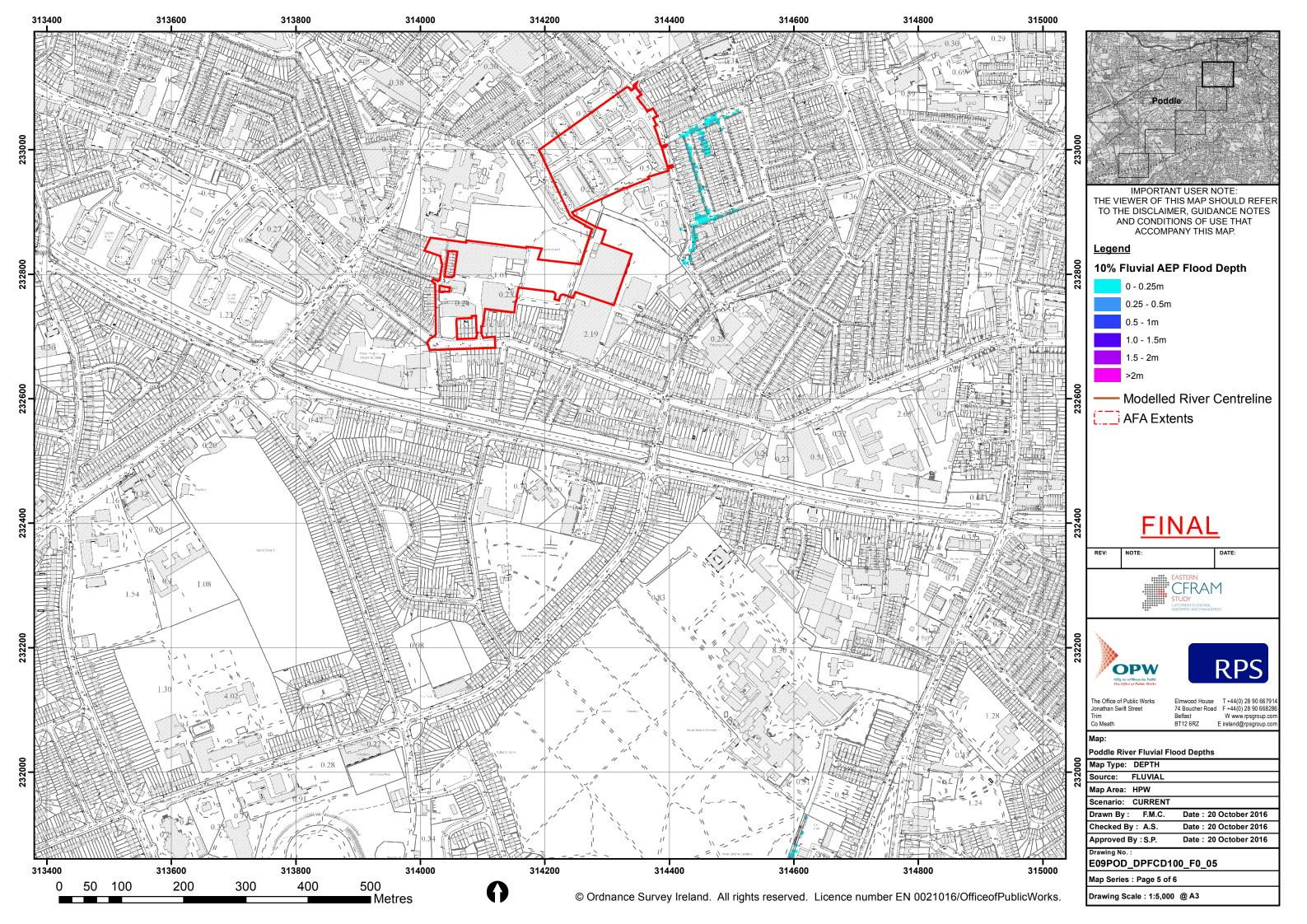
# Appendix I (c)

# **CFRAMS Predictive Flood Mapping**









# Appendix I (d)

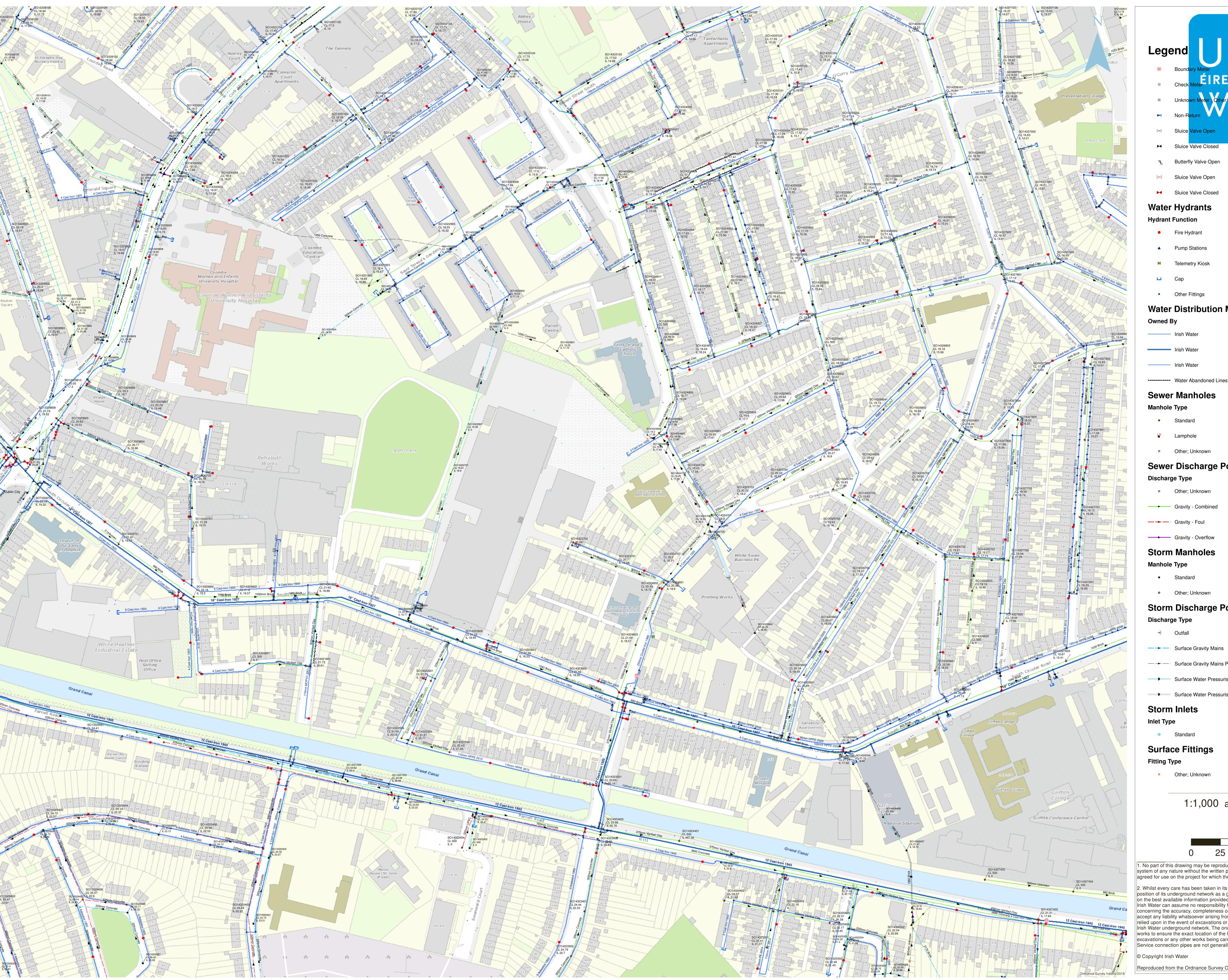
# Dublin City Development Plan (2016 – 2022) SFRA – Composite Flood Map

# **Appendix II**

# **Foul Drainage and Water Supply**

# Appendix II(a)

# Public Record Map of Receiving Sewers and Watermains



# Legend Boundary Meter Legend Boundary Meter

- © Check Meter Scheck Check Meter Scheck Meter Scheck Meter Scheck Meter Scheck Meter Scheduling Sch
- Sluice Valve Open
- ► Sluice Valve Closed
- Sluice Valve Open
- Sluice Valve Closed

# **Water Hydrants**

- **Hydrant Function**
- Fire Hydrant

# **Water Distribution Mains**

- ----- Water Abandoned Lines

# **Sewer Manholes**

# Manhole Type

- Other; Unknown

# Sewer Discharge Points Discharge Type

- Other; Unknown
- Gravity Combined
- Gravity Overflow

# Manhole Type

- Standard
- Other; Unknown

# **Storm Discharge Points**

- Discharge Type
- → Surface Gravity Mains Private
- Surface Water Pressurised Mains
- Surface Water Pressurised Mains Private

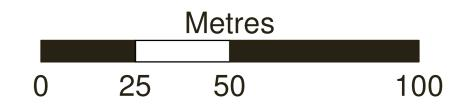
# Storm Inlets

# Surface Fittings Fitting Type

Other; Unknown

1:1,000 at A0

Last edited: 04/02/2019



1. No part of this drawing may be reproduced or transmitted in any form or stored in any retrieval system of any nature without the written permission of Irish Water as copyright holder except as agreed for use on the project for which the document was originally issued.

2. Whilst every care has been taken in its compilation, Irish Water gives this information as to the 2. Whilst every care has been taken in its compilation, Irish Water gives this information as to the position of its underground network as a general guide only on the strict understanding that it is based on the best available information provided by each Local Authority in Ireland to Irish Water. Irish Water can assume no responsibility for and give no guarantees, undertakings or warranties concerning the accuracy, completeness or up to date nature of the information provided and does not accept any liability whatsoever arising from any errors or omissions. This information should not be relied upon in the event of excavations or any other works being carried out in the vicinity of the Irish Water underground network. The onus is on the parties carrying out excavations or any other works to ensure the exact location of the Irish Water underground network is identified prior to excavations or any other works being carried out.

Service connection pipes are not generally shown but their presence should be anticipated.

© Copyright Irish Water

Reproduced from the Ordnance Survey Of Ireland by Permission of the Government. License No. 3-3-34

# Appendix II (b)

# Bailey Gibson Irish Water Pre-Connection Enquiry Application

## **Pre-connection enquiry form**



# Business developments, mixed use developments, housing developments

This form is to be filled out by applicants enquiring about the feasibility of a water and/or wastewater connection to Irish Water infrastructure. If completing this form by hand, please use BLOCK CAPITALS and black ink. Please note that this is a digital PDF form and can be filled in electronically

Please refer to the **Guide to completing the pre-connection enquiry form** on page 14 of this document when completing the form.

\* Denotes mandatory/ required field. Please note, if mandatory fields are not completed the application will be returned.

| . •                     |  | \  | ₹pp   | lica  | ant         | de          | tai   | IS     |       |               |      |       |        |        |      |      |       |     |       |      |     |     |   |   |              |   |   |
|-------------------------|--|--|-------|-------|-------------|-------------|-------|--------|-------|---------------|------|-------|--------|--------|------|------|-------|-----|-------|------|-----|-----|---|---|--------------|---|---|
| tio                     |  |  |       |       |             |             |       |        |       |               |      |       |        |        |      |      |       |     |       |      |     |     |   |   |              |   |   |
| *A                      | ppli   | ican   | t de  | etail | s:          |             |       |        |       |               |      |       |        |        |      |      |       |     |       |      |     |     |   |   |              |   |   |
| Reg                     | giste  | ered   | l cor | npa   | ny r        | am          | e (if | app    | olica | ble           | ):   |       |        |        |      |      |       |     |       |      |     |     |   |   |              |   | _ |
| DE                      | BTR-   | -SCI   | R1 F  | unc   | l, a S      | Sub-        | Fur   | nd of  | f the | CV            | VTC  | Mu    | lti Fa | amil   | y IC | AV   |       |     |       |      |     |     |   |   |              |   |   |
| Tra                     | din  | g na   | me    | (if a | ppli        | cab         | le):  |        |       |               |      |       |        |        |      |      |       |     |       |      |     |     |   |   |              |   |   |
|                         |  |  |       |       |             |             |       |        |       |               |      |       |        |        |      |      |       |     |       |      |     |     |   |   |              |   | _ |
| Cor                     | Company registration number (if applicable):   |  |       |       |             |             |       |        |       |               |      |       |        |        |      |      |       |     |       |      |     |     |   |   |              | - |   |
| Par                     | Company registration number (if applicable):<br>Parent company registered company name (if applic  |  |       |       |             |             |       |        |       |               |      |       |        |        | Le): |      |       |     |       | ı    |     | 1   | ı |   | _            |   |   |
|                         |  |  |       | Ĺ     |             |             |       |        |       | -             |      |       |        |        |      |      |       |     |       |      |     | _   |   |   |              |   |   |
|                         | <u> </u>   |  | _     | L     |             |             |       |        |       | !<br>         |      |       |        |        |      |      |       |     |       |      |     |     |   |   |              | l | _ |
| 1                       | 1  |  |       |       |             |             |       |        |       |               |      |       |        |        |      |      |       |     |       |      |     |     |   |   |              |   | - |
| L<br>Par                | Parent company registration number (if applicable):  If you are not a registered company/business, please  |  |       |       |             |             |       |        |       |               |      |       |        |        |      |      |       |     |       |      |     |     |   |   | ]            |   | _ |
|                         |  |  |       |       |             |             |       |        |       |               |      |       |        |        | rovi | de t | the a | арр | licaı | nt's | nan | ne: |   |   |              |   | _ |
| If y                    | ou a   | are i  | not a | a re  | giste       |             | l co  |        | any/  | bus           |      | ss, p | oleas  | se p   |      |      |       | арр | licai | nt's | nan | ne: |   |   |              |   |   |
| If y<br>*Co             | ou a   | are i  | not a | a re  | giste       | ered        |       | mpa    |       | bus           |      | ss, p | oleas  | se p   | r    | de t | у     |     |       |      |     |     |   |   |              |   |   |
| *Cc                     | ou a   | are i  | not a | a re  | giste C 7   | l<br>0      | a     |        | any/  | bus<br>e<br>r |      | P J   | oleas  | se p   |      |      |       | о   | lica: | nt's | nan | ne: | 0 | n | <br> <br>  s |   |   |
| If y<br>*Co             | ou a   | are i  | not a | a re  | giste       | ered        | l co  | mpa    | any/  | bus           |      | ss, p | oleas  | se p   | r    |      | у     |     |       |      |     |     | 0 | n | s            |   |   |
| *Cc                     | ou a   | are i  | not a | a re  | giste C 7   | l<br>0      | a     | mpa    | any/  | bus<br>e<br>r |      | P J   | oleas  | se p   | r    |      | у     |     |       |      |     |     | 0 | n | s            |   |   |
| *C0 *P0                 | ou a   | are i  | not a | a re  | giste C 7   | l<br>0      | a     | mpa    | any/  | bus<br>e<br>r |      | P J   | oleas  | se p   | r    |      | у     |     |       |      |     |     | 0 | n | s            |   |   |
| *Ccc *Pcc Q *Ei         | ou a   | are i  | not a | e:    | giste C 7 D | l<br>0<br>u | a b   | i<br>S | r i   | e<br>r<br>n   | ines | P J 2 | o o    | m<br>h | r    |      | у     |     |       |      |     |     | 0 | n | s            |   |   |
| *Ccc *Pcc Q *Ei         | ou a contact c | nt company registered company name (if applica place):  nt company registration number (if applicable):  u are not a registered company/business, please  ntact name:  C I a i r e P o m  tal address:  7 0 S i r J o h  |       |       |             |             |       |        |       |               |      |       |        |        |      |      | у     |     |       |      |     |     | 0 | n | s            |   |   |
| *Ccc *Pcc Q *Ei Ple Lar | ou a contact c | ng name (if applicable):  Doany registration number (if applicable):  Int company registered company name (if applicable):  Int company registration number (if applicable):  Int are not a registered company/business, please  Itact name:  C I a i r e P o n  Ital address:  7 0 S i r J o r  Ital address:  O D U D I i n 2  Ital address:  D D U D I I I N D  D U D I I N D  D U D I I N D  D U D I I N D  D U D I I N D  D U D I I N D  D U D I I N D  D U D I I N D  D U D I I N D  D U D I I N D  D U D I N D  D U D I N D |       |       |             |             |       |        |       |               |      |       |        |        |      |      | у     |     |       |      |     |     | 0 | n | S            |   |   |

| 2      | Age  | nt det  | ails      | (if a | pp   | ica           | ble)      | :         |          |                  |       |          |      |      |       |            |          |          |      |     |      |      |      |      |      |       |     |      |          |
|--------|--|---------|-----------|-------|------|---------------|-----------|-----------|----------|------------------|-------|----------|------|------|-------|------------|----------|----------|------|-----|------|------|------|------|------|-------|-----|------|----------|
|        | The  | fields  | mar       | ked   | witl | า * i         | n th      | is s      | ecti     | on a             | are i | man      | dat  | ory  | if us | sing       | an       | age      | nt   |     |      |      |      |      |      |       |     |      |          |
|        | *Co  | ntact n | ame       | e:    | С    | I             | Α         | R         | Α        | N                |       | 0        | •    | R    | Α     | F          | F        | Е        | R    | Т   | Υ    |      |      |      |      |       |     |      |          |
|        | Com  | npany i | nam       | e (if | арр  | olica         | ble       | ):        | В        | Α                | R     | R        | Е    | Т    | Т     |            | М        | Α        | Н    | 0   | Ν    | Υ    |      |      |      |       |     |      |          |
|        | *Po  | stal ad | dres      | ss:   | S    | Α             | N         | D         | W        | I                | Т     | Н        |      | Н    | 0     | U          | S        | Е        | ,    |     |      |      |      |      |      |       |     |      |          |
|        | 5  | 2 -     | 5         | 4     |      | L             | W         | R         |          | S                | Α     | Ν        | D    | W    | J     | Т          | Н        |          | S    | Т   | R    | Е    | Е    | Т    |      |       |     |      |          |
|        |  |         |           |       |      |               |           |           |          |                  |       |          |      |      |       |            |          |          |      |     |      |      |      |      |      |       |     |      |          |
|        | *Eir   | code:   |           |       | D    | 0             | 2         | W         | R        | 2                | 6     |          |      |      |       |            |          |          |      |     |      |      |      |      |      |       |     |      |          |
|        | Plea   | se pro  | vide      | eitl  | ner  | a <b>l</b> ai | ndli      | ne c      | r a      | mol              | oile  | nun      | nbe  | r    |       |            |          |          |      |     |      |      |      |      |      |       |     |      |          |
|        | Land   | dline:  |           |       | 0    | 1             | 6         | 7         | 7        | 3                | 2     | 0        | 0    |      |       |            |          |          |      |     |      |      |      |      |      |       |     |      |          |
|        | *Mc  | bile    |           |       |      |               |           |           |          |                  |       |          |      |      |       |            |          |          |      |     |      |      |      |      |      |       |     |      |          |
|        | *Em  | ıail:   |           |       | b    | m             | С         | е         | @        | b                | m     | С        | е    |      | i     | е          |          |          |      |     |      |      |      |      |      |       |     |      |          |
|        |  |         |           |       |      |               |           |           |          |                  |       |          |      |      |       |            |          |          |      |     |      |      |      |      |      |       |     |      |          |
| 3      | *Ple   | ease in | ndic      | ate   | wh   | eth           | er i      | t is      | th       | e a <sub>l</sub> | pli   | can      | t o  | r ag | ent   | wł         | no s     | sho      | ıld  | rec | eive | e fu | tur  | e c  | orre | spo   | nde | ence | e in     |
|        |  |         |           | )     | 9    | 4 y           | •         |           |          |                  |       | Δσι      | ≏nt  | •    | )     |            |          |          |      |     |      |      |      |      |      |       |     |      |          |
|        | ,,,,,  | nearie  |           | ,     |      |               |           |           |          |                  |       | , ,6,    |      | C    | ,     |            |          |          |      |     |      |      |      |      |      |       |     |      |          |
|        |  |         |           |       |      |               |           |           |          |                  |       |          |      |      |       |            |          |          |      |     |      |      |      |      |      |       |     |      |          |
| Se     | ction  | 1 B   S | ite       | de    | tai  | S             |           |           |          |                  |       |          |      |      |       |            |          |          |      |     |      |      |      |      |      |       |     |      |          |
| 4      | *Sit   | e addr  | ess       | 1 (ir | clu  | de S          | ite       | nan       | ne/l     | 3uil             | ding  | g na     | me   | /Bui | ldir  | ıg n       | um       | ber)     | :    |     |      |      |      |      |      |       |     |      |          |
|        | 3  | 2 6     | -         | 3     | 2    | 8             |           | S         | 0        | U                | Т     | Н        |      | С    | I     | R          | С        | U        | L    | Α   | R    |      | R    | 0    | Α    | D     |     |      |          |
|        | *Ad  | dress 2 | 2         |       |      |               |           |           |          |                  |       |          |      |      |       |            |          |          |      |     |      |      |      |      |      |       |     |      |          |
|        | *Ad  | dress 3 | 3         |       |      |               |           |           |          |                  |       |          |      |      |       |            |          |          |      |     |      |      |      |      |      |       |     |      |          |
|        | *Cit   | y/Tow   | n         | D     | U    | В             | L         | I         | Ν        |                  |       |          |      |      |       |            |          |          |      |     |      |      |      |      |      |       |     |      |          |
|        | *Co  | unty    |           |       |      |               |           |           |          |                  |       |          |      |      |       |            |          |          |      | E   | irco | de   | D    | 0    | 8    | R     | 8   | Н    | 3        |
|        |  |         |           |       |      |               |           |           |          |                  |       |          |      |      |       |            |          |          |      |     |      |      |      |      |      |       |     |      |          |
| 5      | *Iris  | sh Grid | d co      | -ord  | lina | tes           | (pr       | оро       | sed<br>_ | cor              | nne   | ctio     | n p  | oint | t):   |            |          |          |      |     |      |      |      |      |      |       |     |      |          |
|        | East   | ings (X | 3)        | 3 1   | 4    | 0             | 7         | 6         | 1        | Vort             | :hin; | gs (\    | ()   | 2 3  | 3 2   | 2 7        | 7 9      | 9 8      | 3    |     |      |      |      |      |      |       |     |      |          |
|        |  |         |           |       |      | _             |           |           |          |                  |       |          |      |      |       |            |          |          |      | _   |      | vee  | n 02 | 29,0 | 00 a | ind : | 362 | ,000 | )        |
|        | Eg. (  | co-ordi | nate      | es o  | t GH | 'O, (         | )'Cc      | nne       | ell S    | t., D            | ubli  | n: I     | =(X) | 315  | ,878  | 3          | N        | I(Y) 2   | 234, | 619 |      |      |      |      |      |       |     |      |          |
|        |  |         |           |       |      |               |           |           |          |                  |       |          |      |      |       |            |          |          |      |     |      |      |      |      |      |       |     |      |          |
| 6      | *Lo  | cal Aut | hor       |       |      | re r          | oron      | ose       | d d      | eve              | lopr  | nen      | t is | loca | atec  | <b>1</b> : |          |          |      |     |      |      |      |      |      |       |     |      |          |
| 6      |  |         | :hor      |       | whe  | re p          |           | ose       |          |                  | lopr  |          |      |      |       |            | <u> </u> | <u> </u> |      |     |      |      |      |      |      |       |     |      |          |
| 6      | * <b>Lo</b>  |         | thor<br>L |       |      | re p          | orop<br>C | ose       | d d      | eve<br>Y         | lopr  | nen<br>C | t is | U    | N     |            | I        | L        |      |     |      |      |      |      |      |       |     |      |          |
| 6<br>7 | D  | U B     | L         | ity v | whe  |               | С         | I         | Т        | Υ                |       | С        | 0    |      |       |            | I        | L        |      |     |      | Y    | es   |      | ]    |       |     | No   | <b>✓</b> |
|        | *Eircode: Please provid Landline: *Mobile *Email:  *Please indirelation to Applicant  *Site addres 3 2 6 - *Address 2 *Address 3 *City/Town *County  *Irish Grid c Eastings (X) [ Note: Values Eg. co-ordina *Local Author |         | L         | ity v | whe  | erm           | C         | l<br>on l | T        | Y<br>n gr        | ant   | C<br>ed? | 0    | U    | N     | С          |          |          | nbe  | r:  |      | Y    | es   |      | ]    |       |     | No   | <b>✓</b> |
|        | D<br>*Ha   | U B     | L         | ity v | whe  | erm           | C         | l<br>on l | T        | Y<br>n gr        | ant   | C<br>ed? | 0    | U    | N     | С          |          |          | nbe  | r:  |      | Y    | es   |      | ]    |       |     | No   | <b>✓</b> |

| Eg. | . [      | ЭA,         | HS    | E, L  | DA,    | etc   | :.            |       |       |     |      |       |      |      |      |      |      |          |       |       |       |      |     |      |      |       |      |       |     |
|-----|----------|-------------|-------|-------|--------|-------|---------------|-------|-------|-----|------|-------|------|------|------|------|------|----------|-------|-------|-------|------|-----|------|------|-------|------|-------|-----|
|     |          |             |       |       |        |       |               |       |       |     |      |       |      |      |      |      |      |          |       |       |       |      |     |      |      |       |      |       |     |
| tio | n        | С           |       | ev    | elo    | pn    | ne            | nt c  | leta  | ils |      |       |      |      |      |      |      |          |       |       |       |      |     |      |      |       |      |       |     |
|     |          |             |       |       |        |       |               |       |       |     |      |       |      |      |      |      |      |          |       |       |       |      |     |      |      |       |      |       |     |
|     |          | ase<br>iest |       | ıtlir | ie t   | he    | doı           | mes   | tic a | nd/ | or i | ndu   | ıstr | y/bu | usin | ess  | use  | e pr     | ор    | oseo  | d:    |      |     |      |      |       |      |       |     |
| D0  | ,,,      |             |       | oert  | y ty   | pe    |               |       |       | Nu  | mbe  | er of | uni  | ts   |      |      |      | Prop     | oer   | ty ty | ре    |      |     |      | Nu   | mbe   | r of | uni   | ts  |
|     |          |             |       | Hou   | se     |       |               |       |       |     |      |       |      |      |      |      |      | Ap       | artr  | nent  | .s    |      |     |      |      | 3     | 45   |       |     |
|     |          | Duplex      |       |       |        |       |               |       |       |     |      |       |      |      |      |      | Α    |          |       | per o |       |      |     |      |      |       |      |       |     |
| Inc | du       | str         | y/k   | usi   | nes    | s:    |               |       |       |     |      |       |      |      |      |      |      |          |       |       |       |      |     |      |      |       |      |       |     |
|     |          | F           | ro    | oert  | y ty   | pe    |               |       |       | Nu  | mbe  | er of | uni  | ts   |      |      |      | Prop     | per   | ty ty | pe    |      |     |      | Nu   | mbe   | r of | uni   | ts  |
|     |          |             | Ag    | ricu  | ltura  | al    |               |       |       |     |      |       |      |      |      |      | Br   | ewe      | ry /  | Dist  | iller | y    |     |      |      |       |      |       |     |
|     | R        | esta        | ura   | ant / | Caf    | é / ſ | Pub           |       |       |     |      |       |      |      |      |      | Ca   | r Wa     | ash   | / Val | letin | g    |     |      |      |       |      |       |     |
|     |          |             |       | Cred  | he     |       |               |       |       |     |      | 1     |      |      |      |      |      | Da       | ta C  | Centr | ·e    |      |     |      |      |       |      |       |     |
|     |          |             | Fir   | e Hy  | drar   | nt    |               |       |       |     |      |       |      |      |      |      |      | Fir      | e St  | tatio | n     |      |     |      |      |       |      |       |     |
|     |          | Fo          | ood   | Pro   | cess   | sing  | ;<br><b>)</b> |       |       |     |      |       |      |      |      |      | Hote | el Ad    | cor   | nmo   | dati  | on   |     |      |      |       |      |       |     |
| I   | nc       | ust         | rial  | / Ma  | anuf   | act   | urin          | ıg    |       |     |      |       |      |      |      |      | Lau  | ındr     | y / L | _aun  | dret  | te   |     |      |      |       |      |       |     |
|     |          |             |       | Offi  | ce     |       |               |       |       |     |      |       |      |      |      |      | Pri  | mar      | y Ca  | are C | enti  | e    |     |      |      |       |      |       |     |
| Re  | esi      | dent        | ial / | Nurs  | sing ( | Care  | : Hor         | ne    |       |     |      |       |      |      |      |      |      |          | Ret   | ail   |       |      | -   | 1    |      |       |      |       |     |
|     |          |             |       | Scho  | ool    |       |               |       |       |     |      |       |      |      |      |      |      | Spo      | rts   | Facil | ity   |      |     |      |      |       |      |       |     |
|     | St       | abu         | nt A  | Acco  | mm     | oda   | atior         | 1     |       |     |      |       |      |      |      |      |      | Wa       | arel  | nous  | e     |      |     |      |      |       |      |       |     |
| 0   | )th      | er (        | ple   | ase : | spec   | ify : | type          | e)    |       |     |      |       |      |      |      |      |      |          |       |       |       |      |     | No.  | of L | Jnits |      |       |     |
|     |          |             |       |       |        |       |               |       |       |     |      |       |      |      |      |      |      |          |       |       |       |      |     |      |      |       |      |       |     |
| Ple |          |             |       |       |        |       |               | al de |       |     |      |       |      |      | usii | ness | s us | e ar     | e ir  | n the | e Fo  | od P | roc | essi | ing, | Indu  | ustr | ial ι | ıni |
|     | <i>.</i> |             |       |       | ,, Jr  |       | .3 T          |       |       |     |      |       | 501  | 103. |      |      |      |          |       |       |       |      |     | Τ    |      |       |      |       |     |
| Ma  | Ţ        |             |       | l     | ı      |       |               |       |       |     | 1    | 1     | 1    | 1    |      | 1    |      | <u> </u> | 1     | 1     | 1     | 1    | L   |      | 1    | 1     | i    | 1     | ш   |

|    | development you selected, e.g                             | expected occupancy in number of peop<br>g. Number of office workers, number of<br>tel beds, number of retail workers: |  |
|----|---|---|--|
| 10 | *Approximate start date of                                | proposed development:   | 0 1 / 0 2 / 2 0 2 3                      |
| 11 | *Is the development multi-p                               | hased?  | Yes No 🗸                                 |
|    | If 'Yes', application must include                        | e a master-plan identifying the developme   | ent phases and the current phase number. |
|    | If 'Yes', please provide details phasing requirements.    | of variations in water demand volumes   | and wastewater discharge loads due to    |
|    |   |   |  |
| 12 | *Please indicate the type of                              | connection required by ticking the a  | ppropriate box below:                    |
| 12 | *Please indicate the type of<br>Both Water and Wastewater |   |  |
| 12 |   |   |  |
| 12 | Both Water and Wastewater                                 | Please complete both Sections D   |  |
| 12 | Both Water and Wastewater Water only                      | Please complete both Sections D  Please go to Section D  Please go to Section E                                       |  |
| 12 | Both Water and Wastewater Water only Wastewater only      | Please complete both Sections D  Please go to Section D  Please go to Section E                                       |  |
| 12 | Both Water and Wastewater Water only Wastewater only      | Please complete both Sections D  Please go to Section D  Please go to Section E                                       |  |

| 13   | *Is there an existing connection to public water   | er mains at the site?          | Yes 🗸 No 🗌                       |
|------|--|--------------------------------|----------------------------------|
| 13.1 | If yes, is this enquiry for an additional connection   | to one already installed?      | Yes No 🗸                         |
| 13.2 | If yes, is this enquiry to increase the size of an ex  | isting connection?             | Yes No 🗸                         |
|      |  |                                |                                  |
| 14   | Approximate date water connection is require   | <b>d</b> :                     | 1 / 1 2 / 2 0 2 3                |
| 45   |  | ada a a sada ada ada ada ada a |                                  |
| 15   | *What diameter of water connection is require  | ed to service the developme    | <b>nt?</b> 2 5 0 mm              |
| 16   | *Is more than one connection required to the to service this development?                            | public infrastructure          | Yes 🗸 No 🗍                       |
|      | If 'Yes', how many?  |                                | 3                                |
|      |  |                                |                                  |
| 17   | Please indicate the business water demand (s   | hops, offices, schools, hote   | ls, restaurants, etc.):          |
|      | Post-development peak hour water demand  | 10.75                          | l/s                              |
|      | Post-development average hour water demand   | 2.15                           | l/s                              |
|      | Please include calculations on the attached sheet in the water demand profile, please provide all so |                                | a daily/weekly/seasonal variatio |
| 18   | Please indicate the industrial water demand (  | industry-specific water req    | uirements):                      |
|      | Post-development peak hour water demand  | -                              | l/s                              |
|      | Post-development average hour water demand   | -                              | l/s                              |
|      | Please include calculations on the attached sheet in the water demand profile, please provide all st |                                | a daily/weekly/seasonal variatio |
| 19   | What is the existing ground level at the prope Head Ordnance Datum?                                  | erty boundary at connection    | point (if known) above Malin     |
| 20   | What is the highest finished floor level of the pr   | oposed development above       | Malin Head Ordnance Datum?       |
| 21   | Is on-site water storage being provided?   |                                | Yes 🗸 No 🗌                       |

Section D | Water connection and demand details

Please include calculations on the attached sheet provided.

| 22   | Are there                        | e fire         | tio\   | w re          | quir      | rem         | nent   | s?     |      |      |       |       |      |       |       |      |       |      |     |       |     |      | Yes  | •   |        |      |        | No [    |          |
|------|----------------------------------|----------------|--------|---------------|-----------|-------------|--------|--------|------|------|-------|-------|------|-------|-------|------|-------|------|-----|-------|-----|------|------|-----|--------|------|--------|---------|----------|
|      | Addition<br>those ide            |                |        |               |           | eme         | ents o | over   | and  | l ab | ove   | 2     | 25   |       |       |      |       |      |     |       |     |      |      |     |        | l/s  |        |         |          |
|      | Please in<br>Fire Auth           |                |        | culat         | ions      | s or        | the    | atta   | iche | ed s | shee  | et pr | ovi  | ded   | , and | d in | clu   | de d | or  | ıfirı | ma  | atio | n of | fre | qui    | rem  | ents   | from t  | :he      |
| 23   | Do you p                         | ropo           | se to  | sup           | ple       | me          | nt y   | our    | pot  | abl  | le w  | ate   | r su | pply  | / fro | m    | oth   | er s | ου  | ırce  | es? | ?    | Yes  |     |        |      |        | No [    | <b>✓</b> |
|      | If 'Yes', pl<br>(see <b>Guic</b> |                |        |               |           |             |        |        |      |      |       |       |      |       |       |      |       |      |     |       |     |      |      |     |        |      |        | S       |          |
|      |                                  |                |        |               |           |             |        |        |      |      |       |       |      |       |       |      |       |      |     |       |     |      |      |     | T      |      | $\Box$ |         |          |
|      |                                  | Ī              |        |               |           |             |        |        |      |      |       |       |      |       |       |      |       |      |     |       |     |      |      |     |        |      |        |         |          |
|      |                                  |                |        |               |           |             |        |        |      |      |       |       |      |       |       |      |       |      |     |       |     |      |      |     |        |      |        |         |          |
|      |                                  |                |        |               |           |             |        |        |      |      |       |       |      |       |       |      |       |      |     |       |     |      |      |     |        |      |        |         |          |
| Sec  | tion E                           | Was            | stev   | wat           | er (      | cor         | nne    | ctic   | on a | an   | d d   | lisc  | ha   | rge   | de    | ta   | ils   |      |     |       |     |      |      |     |        |      |        |         |          |
| 24   | *Is there                        | an e           | exist  | ing           | con       | ne          | ctior  | n to   | а р  | ub   | lic s | ew    | er a | it th | ie si | te?  | ?     |      |     |       |     |      | Yes  | •   |        |      |        | No      |          |
| 24.1 | If yes, is t                     |                | ·      | •             |           |             |        |        |      |      |       |       |      |       |       |      | •     | inst | all | eď    | ?   |      | Yes  |     |        |      |        | No [    |          |
| 24.2 | If yes, is t                     | his e          | nqui   | iry to        | o inc     | crea        | se t   | he s   | ize  | of a | an e  | xist  | ing  | con   | nect  | tior | า?    |      |     |       |     |      | Yes  |     |        |      |        | No [    |          |
| 25   | *Approx                          | imat           | e da   | ite t         | hat       | wa          | istev  | wate   | er c | on   | nec   | tior  | ı is | req   | uire  | d:   |       |      |     | 0     | 1   | ]/   |      |     | 2 ,    | /[:  | 2 0    | 2       | 3        |
| 26   | *What d                          | ame            | ter o  | of wa         | aste      | ewa         | ater   | con    | nec  | tio  | n is  | req   | Juir | ed t  | o se  | ervi | ice   | the  | de  | eve   | lo  | pm   | ent  | ?   |        | 3    | 0      | 0 m     | nm       |
| 27   | *ls more<br>to servic            | thar<br>e thi: | n one  | e coi<br>velo | nne<br>pm | ctio<br>ent | on re  | equi   | red  | l to | the   | e pu  | blic | inf   | rast  | rue  | ctu   | re   |     |       |     |      | Yes  |     |        |      |        | No [    | <b>✓</b> |
|      | If 'Yes', h                      | ow m           | nany:  | ?             |           |             |        |        |      |      |       |       |      |       |       |      |       |      |     |       |     |      |      |     |        |      |        |         |          |
| 28   | Please in                        | dicat          | e th   | е со          | mm        | erc         | cial v | vast   | ewa  | ate  | r hy  | ⁄dra  | ulic | : loa | d (s  | hop  | os, ( | offi | ces | 5, S( | ch  | ool  | s, h | ote | ıls, ı | esta | aura   | nts, et | c.):     |
|      | Post-dev                         | /elop          | men    | t pea         | ak d      | iscł        | narge  | •      |      |      |       | 8     | .52  | 2     |       |      |       |      |     |       |     |      |      |     |        | l/s  |        |         |          |
|      | Post-dev                         | /elop          | men    | t ave         | erag      | e di        | ischa  | rge    |      |      |       | 1     | .89  | 9     |       |      |       |      |     |       |     |      |      |     |        | l/s  |        |         |          |
|      | Please in                        | clude          | e calo | culat         | ions      | s or        | n the  | e atta | ach  | ed:  | she   | et p  | rov  | idec  | l.    |      |       |      |     |       |     |      |      |     |        |      |        |         |          |
| 29   | Please ir                        | ıdica          | te tl  | he ir         | ndu       | stri        | ial w  | asto   | ewa  | ate  | r hy  | /dra  | auli | c lo  | ad (i | ind  | ust   | ry-  | spo | eci   | fic | dis  | scha | arg | e re   | equi | rem    | ents):  |          |
|      | Post-dev                         | /elop          | men    | t pea         | ak d      | isch        | narge  | •      |      |      |       | -     |      |       |       |      |       |      |     |       |     |      |      |     |        | l/s  |        |         |          |
|      | Post-dev                         | /elop          | men    | t ave         | erag      | e di        | ischa  | ırge   |      |      |       | -     |      |       |       |      |       |      |     |       |     |      |      |     |        | l/s  |        |         |          |

Please include calculations on the attached sheet provided.

| 30 | Wastewater  | organic | load: |
|----|-------------|---------|-------|
| 30 | vvascewater | organic | ouu.  |

| Characteristic   | Max concentration (mg/l)   | Average concentration (mg/l)   | Maximum daily load<br>(kg/day)   |
|--|--|--------------------------------|--|
| Biochemical oxygen<br>demand (BOD)   |  |                                |  |
| Chemical oxygen demand<br>(COD)  |  |                                |  |
| Suspended solids (SS)  |  |                                |  |
| Total nitrogen (N)   |  |                                |  |
| Total phosphorus (P)   |  |                                |  |
| Other  |  |                                |  |
| Temperature range  |  |                                |  |
| pH range   |  |                                |  |
| 'Yes', please give reason  | for discharge and commer   | nt on adequacy of SUDS/atter   |  |
| f 'Yes', please give reason  | for discharge and commer   | nt on adequacy of SUDS/atter   |  |
| f 'Yes', please give reason  | for discharge and commer   | nt on adequacy of SUDS/atte    |  |
| f 'Yes', please give reason  | for discharge and commer   | nt on adequacy of SUDS/atter   |  |
| lease submit detailed cal  | culations on discharge volu  | nt on adequacy of SUDS/atter   | nuation measures proposed  |
| lease submit detailed calcith this application   | culations on discharge volu  |                                | nuation measures proposed in the proposed in t |
| lease submit detailed calcith this application  Do you propose to pum  'Yes', please include just  | culations on discharge volu  | imes, peak flows and attenua   | nuation measures proposed in the proposed in t |
| lease submit detailed calcith this application  Do you propose to pum 'Yes', please include justi  | culations on discharge volu  | imes, peak flows and attenua   | nuation measures propose   |
| lease submit detailed calcith this application  Do you propose to pum  'Yes', please include justion  I hat is the existing groue and Ordnance Datum?                        | culations on discharge voluing the wastewater?  ification for your pumped sund level at the property                               | imes, peak flows and attenua   | nuation measures proposed in the street of t |
| lease submit detailed calcith this application  Do you propose to pum  'Yes', please include justi  /hat is the existing groue ad Ordnance Datum?  /hat is the lowest finish | culations on discharge voluing the wastewater?  ification for your pumped sund level at the property  ed floor level on site above | solution with this application | nuation measures proposed in the proposed in t |

#### **Section F | Supporting documentation**

#### Please provide the following additional information (all mandatory):

Site location map: A site location map to a scale of 1:1000, which clearly identifies the land or structure to which the enquiry relates. The map shall include the following details:

**✓** 

- i. The scale shall be clearly indicated on the map.
- ii. The boundaries shall be delineated in red.
- iii. The site co-ordinates shall be marked on the site location map.
- > Details of planning and development exemptions (if applicable).

> Calculations (calculation sheets provided below).

- Site layout map to a scale of 1:500 showing layout of proposed development, water network and wastewater network layouts, additional water/wastewater infrastructure if proposed, connection points to Irish Water infrastructure.



Conceptual design of the connection asset from the proposed development to the existing Irish Water infrastructure, including service conflicts, gradients, pipe sizes and invert levels.

| • |
|---|
|   |
|   |

> Any other information that might help Irish Water assess this pre-connection enquiry.

### **/**

#### **Section G | Declaration**

I/We hereby make this application to Irish Water for a water and/or wastewater connection as detailed on this form.

I/We understand that any alterations made to this application must be declared to Irish Water.

The details that I/we have given with this application are accurate.

I/We have enclosed all the necessary supporting documentation.

Any personal data you provide will be stored and processed by Irish Water and may be transferred to third parties for the purposes of the water and/or wastewater connection process. I hereby give consent to Irish Water to store and process my personal data and to transfer my personal data to third parties, if required, for the purposes of the connection process.

If you wish to revoke consent at any time or wish to see Irish Water's full Data Protection Notice, please see https://www.water.ie/privacy-notice/

Signature:



Date:



5 /

2 0 2

Your full name (in BLOCK CAPITALS):

Irish Water will carry out a formal assessment based on the information provided on this form.

Any future connection offer made by Irish Water will be based on the information that has been provided here.

Please submit the completed form to **newconnections@water.ie** or alternatively, post to:

Irish Water PO Box 860 South City Delivery Office Cork City Please note that if you are sending us your application form and any associated documentation by email, the maximum file size that we can receive in any one email is 35MB.

#### Please note, if mandatory fields are not completed the application will be returned.

Irish Water is subject to the provisions of the Freedom of Information Act 2014 ("FOIA") and the codes of practice issued under FOIA as may be amended, updated or replaced from time to time. The FOIA enables members of the public to obtain access to records held by public bodies subject to certain exemptions such as where the requested records may not be released, for example to protect another individual's privacy rights or to protect commercially sensitive information. Please clearly label any document or part thereof which contains commercially sensitive information. Irish Water accepts no responsibility for any loss or damage arising as a result of its processing of freedom of information requests.

#### **Calculations**

#### Water demand

| Residential W              | ater D | Demand Calculation    |
|----------------------------|--------|-----------------------|
| No. of Units               | 345    | with occupancy of 2.7 |
| Population Equivalent      | =      | 932 persons           |
| Domestic Demand Rate       | =      | 150 litres/person/day |
| Avg Day/Peak Weekly Demand | =      | 1.25                  |
| Daily Demand               | =      | 174750 L/day          |
| Average Demand             | =      | 2.023 L/s             |
| Peaking Factor             | =      | 5                     |
| Peak Demand                | =      | 10.113 L/s            |

| Creche Water Demand Calculation |     |                    |                   |
|---------------------------------|-----|--------------------|-------------------|
| Area (m²)                       | 347 | number of children | 102               |
| No. of children                 | =   | 102                | children          |
| 1 Staff member per 4.5 children | =   | 23                 | staff             |
| Population Equivalent           | =   | 125                | persons           |
| Domestic Demand Rate            | =   | 50                 | litres/person/day |
| Avg Day/Peak Weekly Demand      | =   | 1.25               |                   |
| Daily Demand                    | =   | 7813               | L/Day             |
| Average Demand                  | =   | 0.09               | L/s               |
| Peaking Factor                  | =   | 5                  |                   |
| Peak Demand                     | =   | 0.450              | L/s               |

| Commercial Water Demand Calculations |     |   |  |
|--------------------------------------|-----|---|--|
| Area (m²)                            | 485 | with occupancy of 1/19m <sup>2</sup> 19 |  |
| Population Equivalent                | =   | 26 persons                              |  |
| Domestic Demand Rate                 | =   | 90 litres/person/day                    |  |
| Avg Day/Peak Weekly Demand           | =   | 1.25                                    |  |
| Daily Demand                         | =   | 2925 L/day                              |  |
| Average Demand                       | =   | 0.034 L/s                               |  |
| Peaking Factor                       | =   | 5                                       |  |
| Peak Demand                          | =   | 0.17 L/s                                |  |

| Water Demand   | Calc | culations |
|----------------|------|-----------|
| Average Demand | =    | 2.15      |
| Peak Demand    | =    | 10.75     |

#### On-site storage

| 24 hour water demand storage break tank to MEP consultants details                                |     |
|---|-----|
|   |     |
|   |     |
|   |     |
|   |     |
|   |     |
|   |     |
|   |     |
|   |     |
|   |     |
|   |     |
|   |     |
|   |     |
|   |     |
|   |     |
|   |     |
|   |     |
|   |     |
|   |     |
|   |     |
|   |     |
|   |     |
|   |     |
|   |     |
| Fire flow requirements  |     |
| The now requirements  |     |
|   |     |
| Standard 25l/s for street hydrants on the public watermains to be constructed in the street netwo | ork |
| on the site.  |     |
|   |     |
| Official site.  |     |
|   |     |
|   |     |
| Off the Site.   |     |
|   |     |
|   |     |
| Off the Site.   |     |
|   |     |
|   |     |
| Official Site.  |     |
|   |     |
|   |     |
|   |     |
|   |     |
|   |     |
|   |     |
|   |     |

| Residential Waste          | wate | r Discharge Calculation |
|----------------------------|------|-------------------------|
| No. of Units               | 345  | with occupancy of 2.7   |
| Population Equivalent      | =    | 932 persons             |
| Domestic Demand Rate       | =    | 150 litre/person/day    |
| Avg Day/Peak Weekly Demand | =    | 1.1                     |
| Daily Demand               | =    | 153780 L/day            |
| Average Demand             | =    | 1.780 L/s               |
| Peaking Factor             | =    | 4.5                     |
| Peak Demand                | =    | 8.009 L/s               |

| Creche Wastew                   | ater | Discharge Calculation  |
|---------------------------------|------|------------------------|
| Area (m²)                       | 347  | number of children 102 |
| No. of children                 | =    | 102 children           |
| 1 Staff member per 4.5 children | =    | 23 staff               |
| Population Equivalent           | =    | 125 persons            |
| Domestic Demand Rate            | =    | 50 litres/person/day   |
| Avg Day/Peak Weekly Demand      | =    | 1.1                    |
| Daily Demand                    | =    | 6875 L/Day             |
| Average Demand                  | =    | 0.08 L/s               |
| Peaking Factor                  | =    | 4.5                    |
| Peak Demand                     | =    | 0.360 L/s              |

| Commercial W               | /astev | vater Discharge Calculations            |
|----------------------------|--------|---|
| Area (m²)                  | 485    | with occupancy of 1/19m <sup>2</sup> 19 |
| Population Equivalent      | =      | 26 persons                              |
| Domestic Demand Rate       | =      | 90 litres/person/day                    |
| Avg Day/Peak Weekly Demand | =      | 1.1                                     |
| Daily Demand               | =      | 2574 L/day                              |
| Average Demand             | =      | 0.03 L/s                                |
| Peaking Factor             | =      | 4.5                                     |
| Peak Demand                | =      | 0.135 L/s                               |

| /astewater Discha | rge | Calculatior |
|-------------------|-----|-------------|
| Average Demand    | =   | 1.89        |
| Peak Demand       | =   | 8.52        |

| Flow balancing and pumpir | ıg |  |  |
|---------------------------|----|--|--|
|                           |    |  |  |
|                           |    |  |  |
|                           |    |  |  |
|                           |    |  |  |
|                           |    |  |  |
|                           |    |  |  |
|                           |    |  |  |
|                           |    |  |  |
|                           |    |  |  |
|                           |    |  |  |
|                           |    |  |  |
|                           |    |  |  |
|                           |    |  |  |
|                           |    |  |  |
|                           |    |  |  |
|                           |    |  |  |
|                           |    |  |  |
|                           |    |  |  |
|                           |    |  |  |
|                           |    |  |  |
|                           |    |  |  |
|                           |    |  |  |
|                           |    |  |  |
|                           |    |  |  |
|                           |    |  |  |
|                           |    |  |  |
|                           |    |  |  |
|                           |    |  |  |
|                           |    |  |  |
|                           |    |  |  |
|                           |    |  |  |
|                           |    |  |  |
|                           |    |  |  |
|                           |    |  |  |

#### Guide to completing the pre-connection enquiry form

This form should be completed by applicants enquiring about the feasibility of a water and/or wastewater connection to Irish Water infrastructure.

The Irish Water Codes of Practice are available at **www.water.ie** for reference.

#### **Section A | Applicant Details**

- **Question 1:** This question requires the applicant or company enquiring about the feasibility of a connection to identify themselves, their postal address, and to provide their contact details.
- **Question 2:** If the applicant has employed a consulting engineer or an agent to manage the enquiry on their behalf, the agent's address and contact details should be recorded here.
- **Question 3:** Please indicate whether it is the applicant or the agent who should receive future correspondence in relation to the enquiry.

#### **Section B** | Site details

- **Question 4:** This is the address of the site requiring the water/wastewater service connection and for which this enquiry is being made.
- **Question 5:** Please provide the Irish Grid co-ordinates of the proposed site. Irish grid positions on maps are expressed in two dimensions as Eastings (E or X) and Northings (N or Y) relative to an origin. You will find these coordinates on your Ordnance Survey map which is required to be submitted with an application.
- **Question 6:** Please identify the Local Authority that is or will be dealing with your planning application, for example Cork City Council.
- **Question 7:** Please indicate if planning permission has been granted for this application, and if so, please provide the planning permission reference number.
- Question 8: Please indicate if this development is affiliated with a government body/agency, and if so, specify

#### **Section C** | **Development details**

- **Question 9:** Please specify the number of different property/premises types by filling in the tables provided.
- **Question 9.1:** Please provide additional details if your proposed business use are in the Food Processing, Industrial unit/ Manufacturing, Sports Facility or Other Categories.
- **Question 9.2:** Please indicate the maximum expected occupancy in numbers of people according to the proposed development you selected.
- **Question 10:** Please indicate the approximate commencement date of works on the development.
- **Question 11:** Please indicate if a phased building approach is to be adopted when developing the site. If so, please provide details of the phase master-plan and the proposed variation in water demand/wastewater discharge as a result of the phasing of the development.
- **Question 12:** Please indicate the type of connection required by ticking the appropriate box and proceed to complete the appropriate section or sections.

#### Section D | Water connection and demand details

- **Question 13:** Please indicate if a water connection already exists for this site.
- **Question 13.1:** Please indicate if this enquiry concerns an additional connection to one already installed on the site.
- **Question 13.2:** Please indicate if you are proposing to upgrade the water connection to facilitate an increase in water demand. Irish Water will determine what impact this will have on our infrastructure.
- **Question 14:** Please indicate the approximate date that the proposed connection to the water infrastructure will be required.
- **Question 15:** Please indicate what diameter of water connection is required to service this development.

- **Question 16:** Please indicate if more than one connection is required to service this development. Please note that the connection size provided may be used to determine the connection charge.
- **Question 17:** If this connection enquiry concerns a business premises, please provide calculations for the water demand and include your calculations on the calculation sheet provided. Business premises include shops, offices, hotels, schools, etc. Demand rates (peak and average) are site specific. Average demand is the total daily volume divided by a 24-hour time period and expressed in litres per second (l/s). For design purposes, please refer to the Irish Water Codes of Practice for Water Infrastructure.
- **Question 18:** If this connection enquiry is for an industrial premises, please calculate the water demand and include your calculations on the calculation sheet provided. Demand rates (peak and average) are site specific. Average demand is the total daily volume divided by a 24-hour time period and expressed in litres per second (l/s). The peak demand for sizing of the pipe network will be as per the specific business production requirements. For design purposes, please refer to the Irish Water Codes of Practice for Water Infrastructure.
- **Question 19:** Please specify the ground level at the location where connection to the public water mains will be made. This is required in order to determine if there is sufficient pressure in the existing water infrastructure to serve your proposed development. Levels should be quoted in metres relative to Malin Head Ordnance Datum.
- **Question 20:** Please specify the highest finished floor level on site. This is required in order to determine if there is sufficient pressure in the existing water infrastructure to serve your proposed development. Levels should be quoted in metres relative to Malin Head Ordnance Datum.
- **Question 21:** If storage is required, water storage capacity of 24-hour water demand must usually be provided at the proposed site. In some cases, 24-hour storage capacity may not be required, for example 24-hour storage for a domestic house would be provided in an attic storage tank. Please calculate the 24-hour water storage requirements and include your calculations on the attached sheet provided. Please also confirm that on-site storage is being provided by ticking the appropriate box.
- Question 22: The water supply system shall be designed and constructed to reliably convey the water flows that are required of the development including fire flow requirements by the Fire Authority. The Fire Authority will provide the requirement for fire flow rates that the water supply system will have to carry. Please note that while flows in excess of your required demand may be achieved in the Irish Water network and could be utilised in the event of a fire, Irish Water cannot guarantee a flow rate to meet your fire flow requirement. To guarantee a flow to meet the Fire Authority requirements, you should provide adequate fire storage capacity within your development. Please include your calculations on the attached sheet provided, and further provide confirmation of the Fire Authority requirements.
- **Question 23:** Please identify proposed additional water supply sources, that is, do you intend to connect to the public water mains or the public mains and supplement from other sources? If supplementing public water supply with a supply from another source, please provide details as to how the potable water supply is to be protected from cross contamination at the premises.

#### Section E | Wastewater connection and discharge details

- **Question 24:** Please indicate if a wastewater connection to a public sewer already exists for this site.
- **Question 24.1:** Please indicate if this enquiry relates to an additional wastewater connection to one already installed.
- **Question 24.2:** Please indicate if you are proposing to upgrade the wastewater connection to facilitate an increased discharge. Irish Water will determine what impact this will have on our infrastructure.
- **Question 25:** Please specify the approximate date that the proposed connection to the wastewater infrastructure will be required.
- **Question 26:** Please indicate what diameter of wastewater connection is required to service this development.
- **Question 27:** Please indicate if more than one connection is required to service this development. Please indicate number required.
- **Question 28:** If this enquiry relates to a business premises, please provide calculations for the wastewater discharge and include your calculations on the attached sheet provided. Business premises include shops, offices, hotels, schools, etc. Discharge rates (peak and average) are site specific. Average discharge is the total daily volume divided by a 24-hour time period and expressed in litres per second (l/s). For design purposes, please refer to the Irish Water Codes of Practice for Wastewater Infrastructure.

- **Question 29:** If this enquiry relates to an industrial premises, please provide calculations for the wastewater discharge and include your calculations on the calculation sheet provided. Discharge rates (peak and average) are site specific. Average discharge is the total daily volume divided by a 24-hour time period and expressed in litres per second (I/s). The peak discharge for sizing of the pipe network will be as per the specific business production requirements. For design purposes, please refer to the Irish Water Codes of Practice for Wastewater Infrastructure.
- Question 30: Please specify the maximum and average concentrations and the maximum daily load of each of the wastewater characteristics listed in the wastewater organic load table (if not domestic effluent), and also specify if any other significant concentrations are expected in the effluent. Please complete the table and provide additional supporting documentation if relevant. Note that the concentration shall be in mg/l and the load shall be in kg/day. Note that for business premises (shops, offices, schools, hotels, etc.) for which only domestic effluent will be discharged (excluding discharge from canteens/ restaurants which would require a Trade Effluent Discharge licence), there is no need to complete this question.
- **Question 31:** In exceptional circumstances, such as brownfield sites, where the only practical outlet for storm/ surface water is to a combined sewer, Irish Water will consider permitting a restricted attenuated flow to the combined sewer. Storm/surface water will only be accepted from brownfield sites that already have a storm/surface water connection to a combined sewer and the applicant must demonstrate how the storm/surface water flow from the proposed site is minimised using sustainable urban drainage system (SUDS). This type of connection will only be considered on a case by case basis. Please advise if the proposed development intends discharging surface water to the combined wastewater collection system.
- **Question 32:** Please specify if the development needs to pump its wastewater discharge to gain access to Irish Water infrastructure.
- **Question 33:** Please specify the ground level at the location where connection to the public sewer will be made. This is required to determine if the development can be connected to the public sewer via gravity discharge. Levels should be quoted in metres relative to Malin Head Ordnance Datum.
- **Question 34:** Please specify the lowest floor level of the proposed development. This is required in order to determine if the development can be connected to the public sewer via gravity discharge. Levels should be quoted in metres relative to Malin Head Ordnance Datum.
- **Question 35:** Please specify the proposed invert level of the pipe exiting the property to the public road.

#### Section F | Supporting documentation

Please provide additional information as listed.

#### Section G | Declaration

Please review the declaration, sign, and return the completed application form to Irish Water by email or by post using the contact details provided in Section G.

The first water connection is the main connection to provide potable water supply to the development. This is the connection to the 18Inch Cast Iron watermain in the South Circular Road.

The second water connection noted in the application is associated with the existing watermain which currently crosses the proposed pitch and serves the Coombe hospital. This will be diverted to the south side of the pitch to maintain the existing supply to the Coombe. (right hand side of C1032) A diversion Confirmation of Feasibility has already been issued by Irish Water for both the foul sewer and watermain diversions which are required to the north end of the site.

The third water connection is in Rehoboth Avenue (top left corner of drawing C1030). There is a requirement from the fire engineering consultant to provide two sources of supply to the hydrants providing coverage to the development. This connection will remain closed during normal operation, as noted on the drawing. This was agreed with the SODA team in their review.

To facilitate new peak foul flows from the proposed Bailey Gibson Development of 8.52l/s to the combined sewer culvert in Donore Avenue, an offset equivalent surface area with stormwater runoff currently discharging to the same culvert will be removed and directed to the surface water network with attenuated discharge details to be agreed with the local authority engineers. The surface area where SW drainage will be removed and redirected to the surface water network is calculated as follows:

Offset ration 3SW to 1F
Rainfall intensity from 1 Year 15min storm = 5.8mm
Runoff Coefficient = 0.9
Area = 8.52\*3/5.8/4\*60\*60/.9=4470m2

The existing area of SW discharge to the combined sewer in Donore Avenue has been proven by dye testing and inspected by Mr. Colum Creaven of Irish Water already.

| Notes |  |  |  |
|-------|--|--|--|
|       |  |  |  |
|       |  |  |  |
|       |  |  |  |
|       |  |  |  |
|       |  |  |  |
|       |  |  |  |
|       |  |  |  |
|       |  |  |  |
|       |  |  |  |
|       |  |  |  |
|       |  |  |  |
|       |  |  |  |
|       |  |  |  |
|       |  |  |  |
|       |  |  |  |
|       |  |  |  |
|       |  |  |  |
|       |  |  |  |
|       |  |  |  |
|       |  |  |  |
|       |  |  |  |
|       |  |  |  |
|       |  |  |  |
|       |  |  |  |
|       |  |  |  |
|       |  |  |  |
|       |  |  |  |
|       |  |  |  |
|       |  |  |  |
|       |  |  |  |
|       |  |  |  |
|       |  |  |  |
|       |  |  |  |
|       |  |  |  |
|       |  |  |  |

## **Appendix II (c)**

# Irish Water Confirmation of Feasibility Letter

Bailey Gibson SHD SD06.IR/Rev0



Ciaran O'Rafferty

Barrett Mahony Consulting Engineers 52-54 Sandwith St. Lower Dublin 2 D02WR26

11 May 2022

Uisce Éireann Bosca OP 448 Oifig Sheachadta na Cathrach Theas Cathair Chorcaí

Irish Water PO Box448, South City Delivery Office Cork City

www.water.ie

Re: CDS22003138 pre-connection enquiry - Subject to contract | Contract denied Connection for Multi/Mixed Use Development of 347 units at 326-328, South Circular Road, Dublin

Dear Sir/Madam,

Irish Water has reviewed your pre-connection enquiry in relation to a Water & Wastewater connection at 326-328, South Circular Road, Dublin (the **Premises**). Based upon the details you have provided with your pre-connection enquiry and on our desk top analysis of the capacity currently available in the Irish Water network(s) as assessed by Irish Water, we wish to advise you that your proposed connection to the Irish Water network(s) can be facilitated at this moment in time.

| SERVICE               | OUTCOME OF PRE-CONNECTION ENQUIRY  THIS IS NOT A CONNECTION OFFER. YOU MUST APPLY FOR A CONNECTION(S) TO THE IRISH WATER NETWORK(S) IF YOU WISH TO PROCEED.   |
|-----------------------|---|
| Water Connection      | Feasible without infrastructure upgrade by Irish Water  |
| Wastewater Connection | Feasible without infrastructure upgrade by Irish Water  |
|                       | SITE SPECIFIC COMMENTS  |
| Water Connection      | The proposed Development indicates that Irish Water assets are present on the site. The Developer has to demonstrate that proposed structures and works will not inhibit access for maintenance or endanger structural or functional integrity of the assets during and after the works. Drawings (showing clearance distances, changing to ground levels) and Method |

Statements should be included in the Detailed Design of the Development. A wayleave in favour of Irish Water will be required over the assets that are not located within the Public Space. For design submissions and queries related to diversion/build near or over, please contact IW Diversion Team via email address <a href="mailto:diversions@water.ie">diversions@water.ie</a>

Removal of storm water in the existing combined network to facilitate the provision of capacity will be required. Minimum reduction should be at a ratio of 3 SW:1 WW-peak for design flow 1 in 1-year event. Further information, verified by surveys, should be provided at a connection application stage and before any existing infrastructure is demolished, regarding the current storm connection.

Separate storm and foul water connection services should be provided for the Development. Storm water from the site must be discharged only into the existing storm water network or associated alternative to a combined drainage discharge. The connection arrangement should be agreed with Dublin City County Council Drainage Division.

#### Wastewater Connection

Proposed basement car park should be designed such that surface water from the site and/or surrounding areas cannot flow down to the car park. Wastewater from the car park (contaminated water generated from run off from cars/tyres) must be pumped to ground level to discharge by gravity to the Irish Water Network via a petrol interceptor.

The proposed Development indicates that Irish Water assets are present on the site. The Developer has to demonstrate that proposed structures and works will not inhibit access for maintenance or endanger structural or functional integrity of the assets during and after the works. Drawings (showing clearance distances, changing to ground levels) and Method Statements should be included in the Detailed Design of the Development. A wayleave in favour of Irish Water will be required over the assets that are not located within the Public Space. For design submissions and queries related to diversion/build near or over, please contact IW Diversion Team via email address <a href="mailto:diversions@water.ie">diversions@water.ie</a>

The design and construction of the Water & Wastewater pipes and related infrastructure to be installed in this development shall comply with the Irish Water Connections and Developer Services Standard Details and Codes of Practice that are available on the Irish Water website. Irish Water reserves the right to supplement these requirements with Codes of Practice and these will be issued with the connection agreement.

# 100 Page 180 Page 180

#### The map included below outlines the current Irish Water infrastructure adjacent to your site:

Reproduced from the Ordnance Survey of Ireland by Permission of the Government. License No. 3-3-34

Whilst every care has been taken in its compilation Irish Water gives this information as to the position of its underground network as a general guide only on the strict understanding that it is based on the best available information provided by each Local Authority in Ireland to Irish Water. Irish Water can assume no responsibility for and give no guarantees, undertakings or warranties concerning the accuracy, completeness or up to date nature of the information provided and does not accept any liability whatsoever arising from any errors or omissions. This information should not be relied upon in the event of excavations or any other works being carried out in the vicinity of the Irish Water underground network. The onus is on the parties carrying out excavations or any other works to ensure the exact location of the Irish Water underground network is identified prior to excavations or any other works being carried out. Service connection pipes are not generally shown but their presence should be anticipated.

#### **General Notes:**

 The initial assessment referred to above is carried out taking into account water demand and wastewater discharge volumes and infrastructure details on the date of the assessment. The availability of capacity may change at any date after this assessment.

- 2) This feedback does not constitute a contract in whole or in part to provide a connection to any Irish Water infrastructure. All feasibility assessments are subject to the constraints of the Irish Water Capital Investment Plan.
- 3) The feedback provided is subject to a Connection Agreement/contract being signed at a later date.
- 4) A Connection Agreement will be required to commencing the connection works associated with the enquiry this can be applied for at <a href="https://www.water.ie/connections/get-connected/">https://www.water.ie/connections/get-connected/</a>
- 5) A Connection Agreement cannot be issued until all statutory approvals are successfully in place.
- 6) Irish Water Connection Policy/ Charges can be found at <a href="https://www.water.ie/connections/information/connection-charges/">https://www.water.ie/connections/information/connection-charges/</a>
- 7) Please note the Confirmation of Feasibility does not extend to your fire flow requirements.
- 8) Irish Water is not responsible for the management or disposal of storm water or ground waters. You are advised to contact the relevant Local Authority to discuss the management or disposal of proposed storm water or ground water discharges
- 9) To access Irish Water Maps email <a href="mailto:datarequests@water.ie">datarequests@water.ie</a>
- 10) All works to the Irish Water infrastructure, including works in the Public Space, shall have to be carried out by Irish Water.

If you have any further questions, please contact Marina Byrne from the design team via email mzbyrne@water.ie For further information, visit www.water.ie/connections.

Yours sincerely,

Gronne Haceis

**Yvonne Harris** 

**Head of Customer Operations** 

## Appendix II (d)

# Irish Water Statement of Design Acceptance

Bailey Gibson SHD SD06.IR/Rev0



Malcolm McCabe 70 Sir John Rogersons Quay Dublin Co. Dublin

2 June 2022

Uisce Éireann Bosca OP 448 Oifig Sheachadta na Cathrach Theas Cathair Chorcaí

Irish Water PO Box 448, South City Delivery Office, Cork City.

www.water.ie

Re: Design Submission for 326-328 South Circular Road, Dublin, Co. Dublin (the "Development")

(the "Design Submission") / Connection Reference No: CDS22003138

Dear Malcolm McCabe,

Many thanks for your recent Design Submission.

We have reviewed your proposal for the connection(s) at the Development. Based on the information provided, which included the documents outlined in Appendix A to this letter, Irish Water has no objection to your proposals.

This letter does not constitute an offer, in whole or in part, to provide a connection to any Irish Water infrastructure. Before you can connect to our network you must sign a connection agreement with Irish Water. This can be applied for by completing the connection application form at <a href="https://www.water.ie/connections">www.water.ie/connections</a>. Irish Water's current charges for water and wastewater connections are set out in the Water Charges Plan as approved by the Commission for Regulation of Utilities (CRU)(<a href="https://www.cru.ie/document\_group/irish-waters-water-charges-plan-2018/">https://www.cru.ie/document\_group/irish-waters-water-charges-plan-2018/</a>).

You the Customer (including any designers/contractors or other related parties appointed by you) is entirely responsible for the design and construction of all water and/or wastewater infrastructure within the Development which is necessary to facilitate connection(s) from the boundary of the Development to Irish Water's network(s) (the "Self-Lay Works"), as reflected in your Design Submission. Acceptance of the Design Submission by Irish Water does not, in any way, render Irish Water liable for any elements of the design and/or construction of the Self-Lay Works.

If you have any further questions, please contact your Irish Water representative:

Name: Dario Alvarez Email: dalvarez@water.ie

Yours sincerely,

**Yvonne Harris** 

Monne Hassis

**Head of Customer Operations** 

#### Appendix A

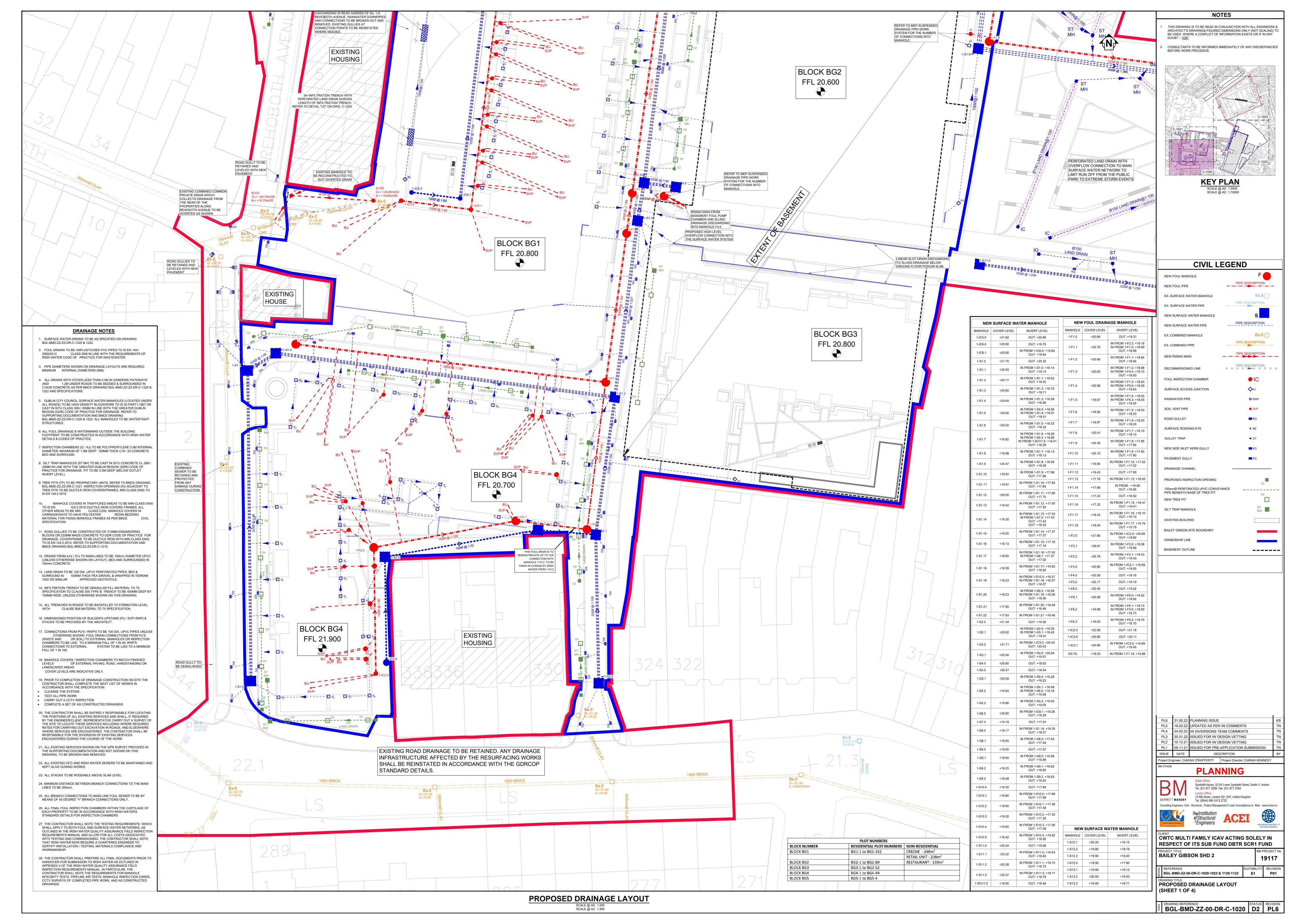
#### **Document Title & Revision**

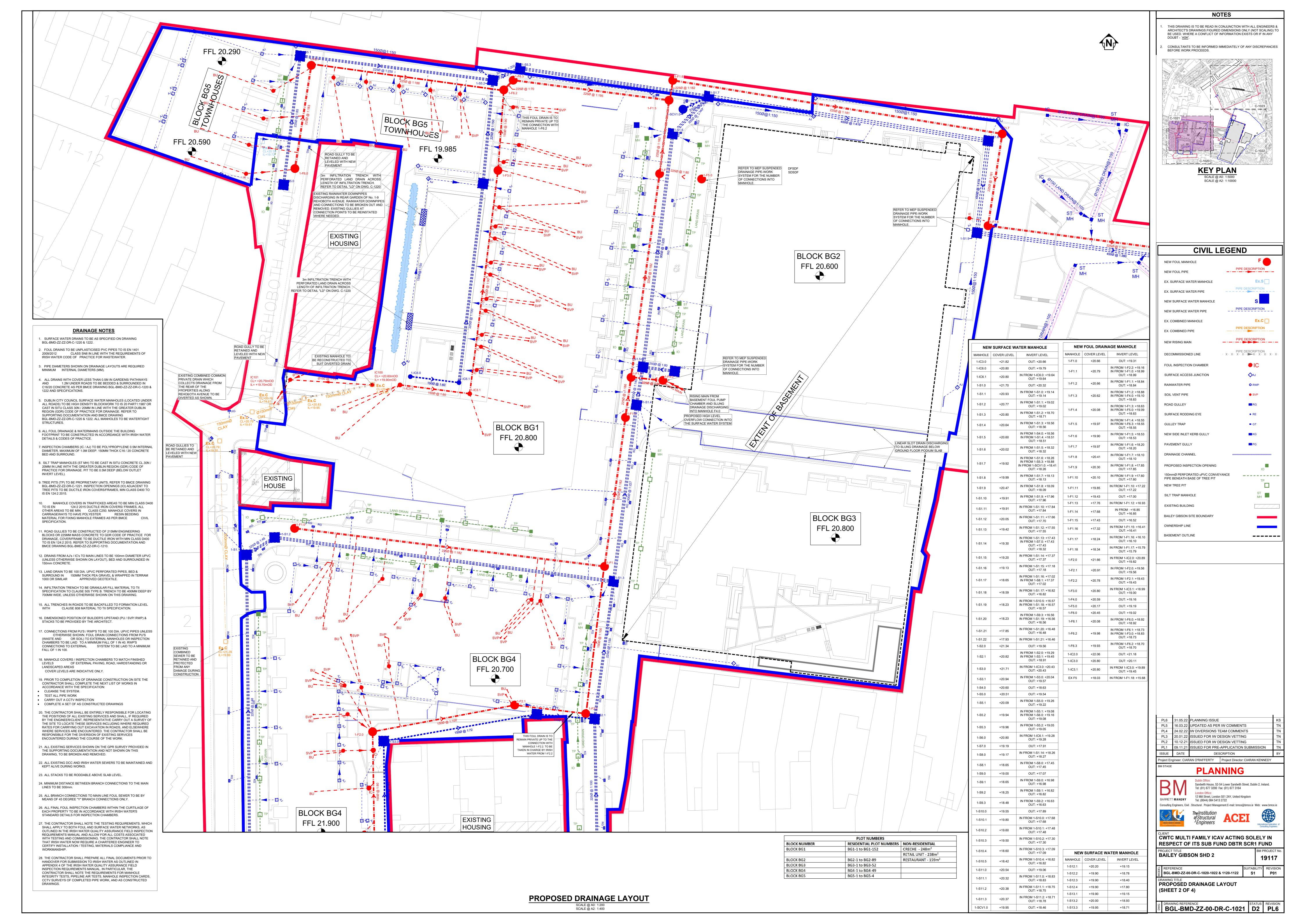
- [BGL-BMD-ZZ-00-DR-C-1030 Rev. PL6]
- [BGL-BMD-ZZ-00-DR-C-1031 Rev. PL6]
- [BGL-BMD-ZZ-00-DR-C-1032 Rev. PL6]
- [BGL-BMD-ZZ-00-DR-C-1020 Rev. PL6]
- [BGL-BMD-ZZ-00-DR-C-1021 Rev. PL6]
- [BGL-BMD-ZZ-00-DR-C-1022 Rev. PL6]
- [BGL-BMD-ZZ-00-DR-C-1120 Rev. PL4]
- [BGL-BMD-ZZ-00-DR-C-1121 Rev. PL4]

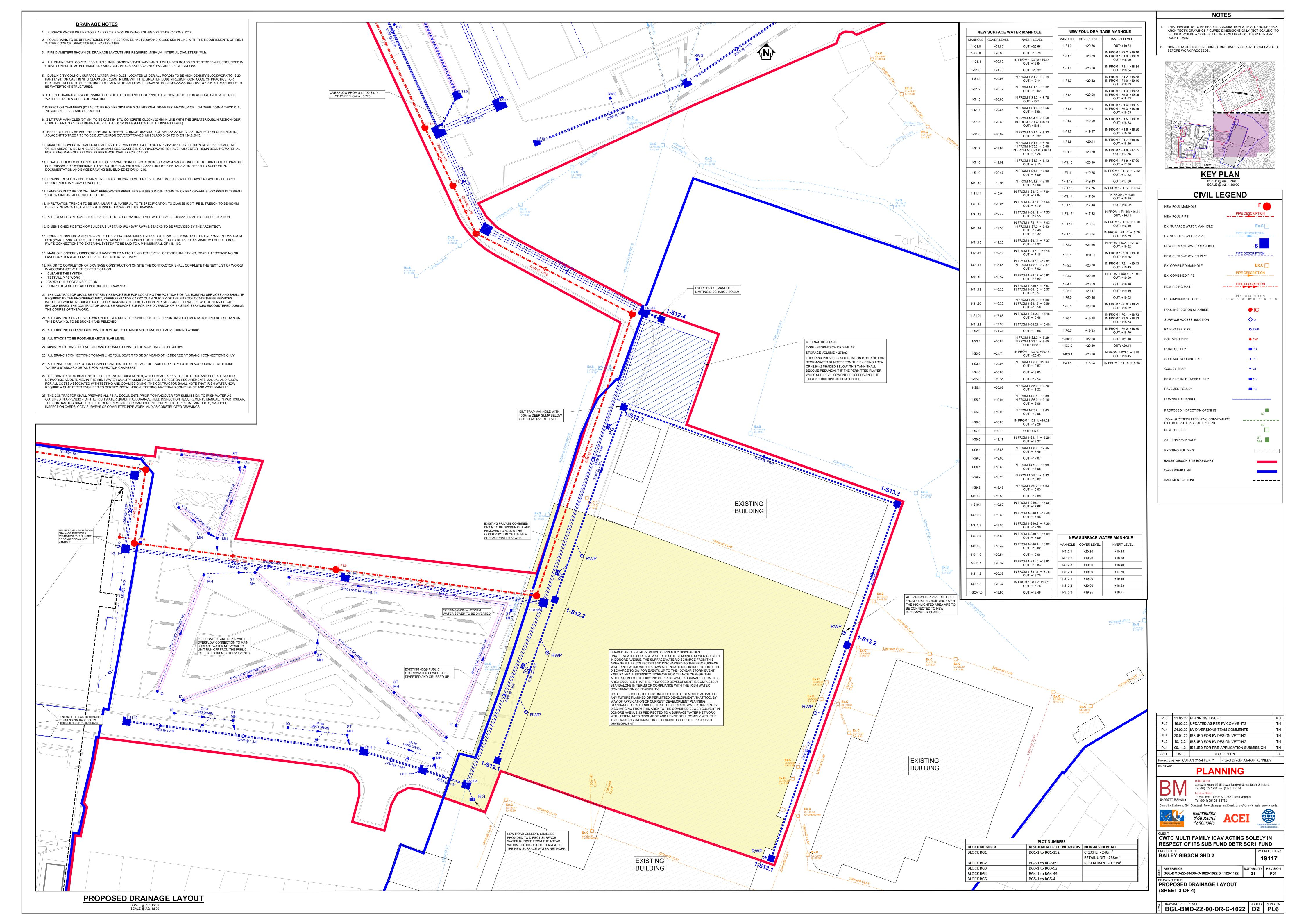
#### Standard Details/Code of Practice Exemption: N/A

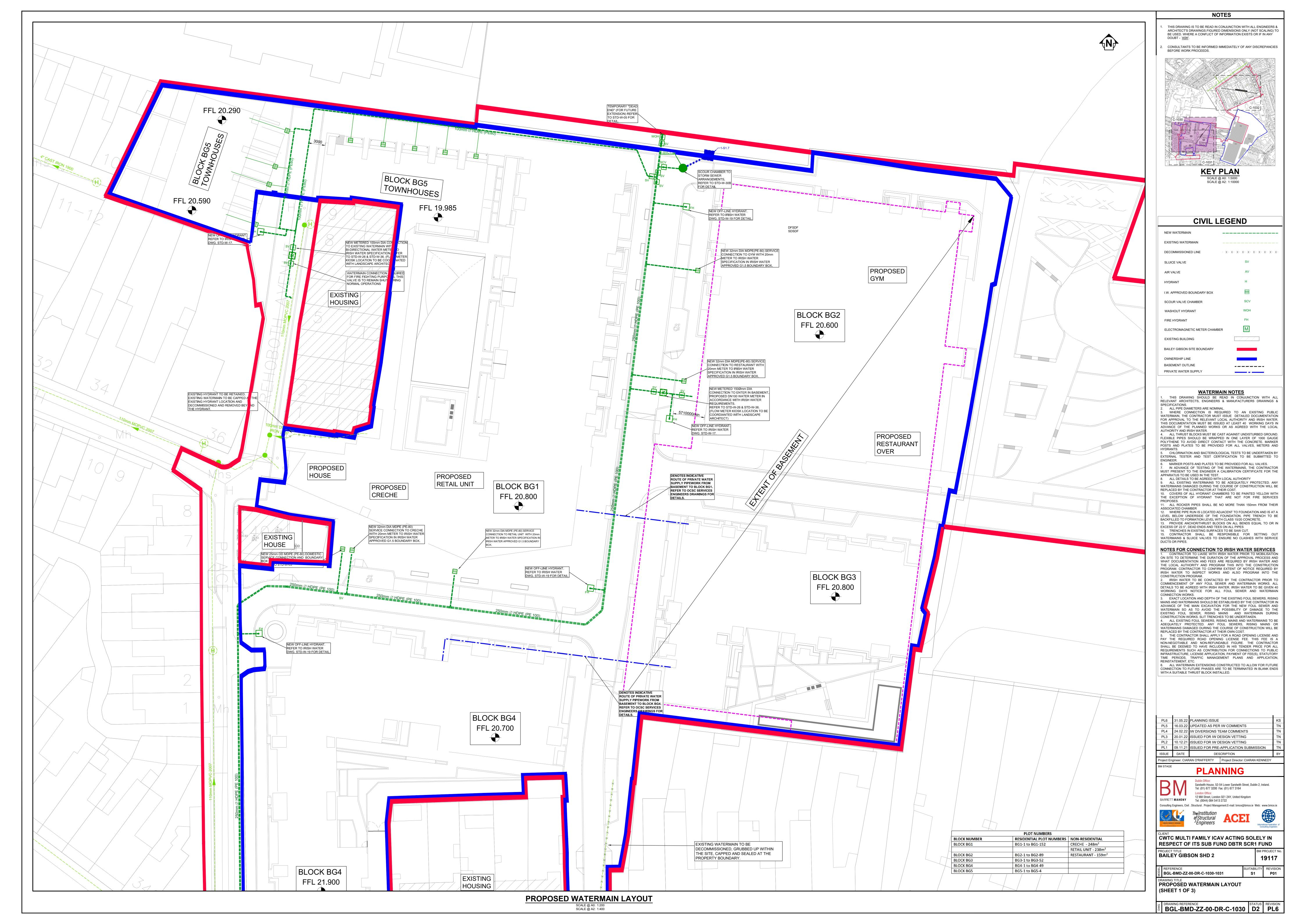
For further information, visit www.water.ie/connections

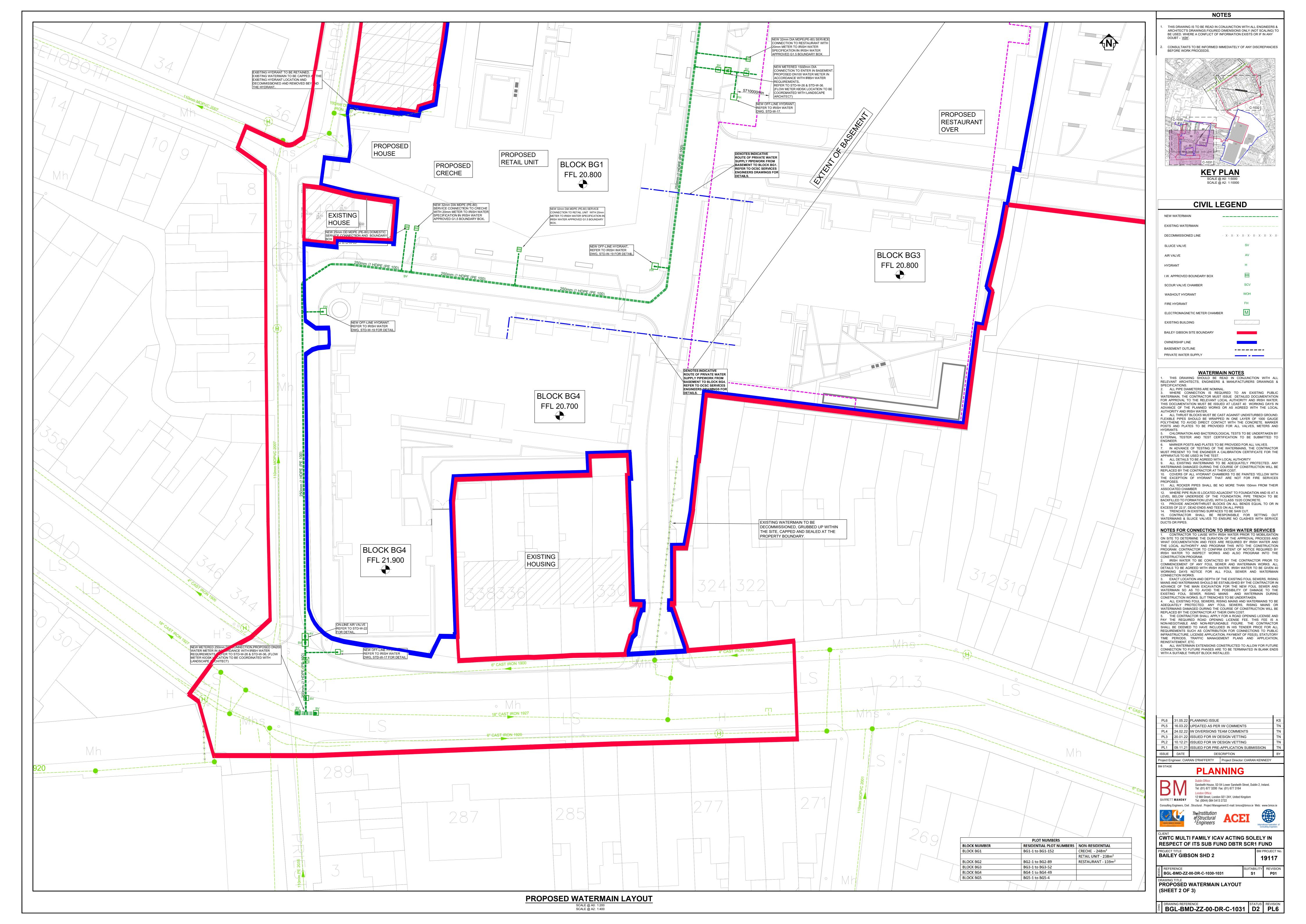
Notwithstanding any matters listed above, the Customer (including any appointed designers/contractors, etc.) is entirely responsible for the design and construction of the Self-Lay Works. Acceptance of the Design Submission by Irish Water will not, in any way, render Irish Water liable for any elements of the design and/or construction of the Self-Lay Works.




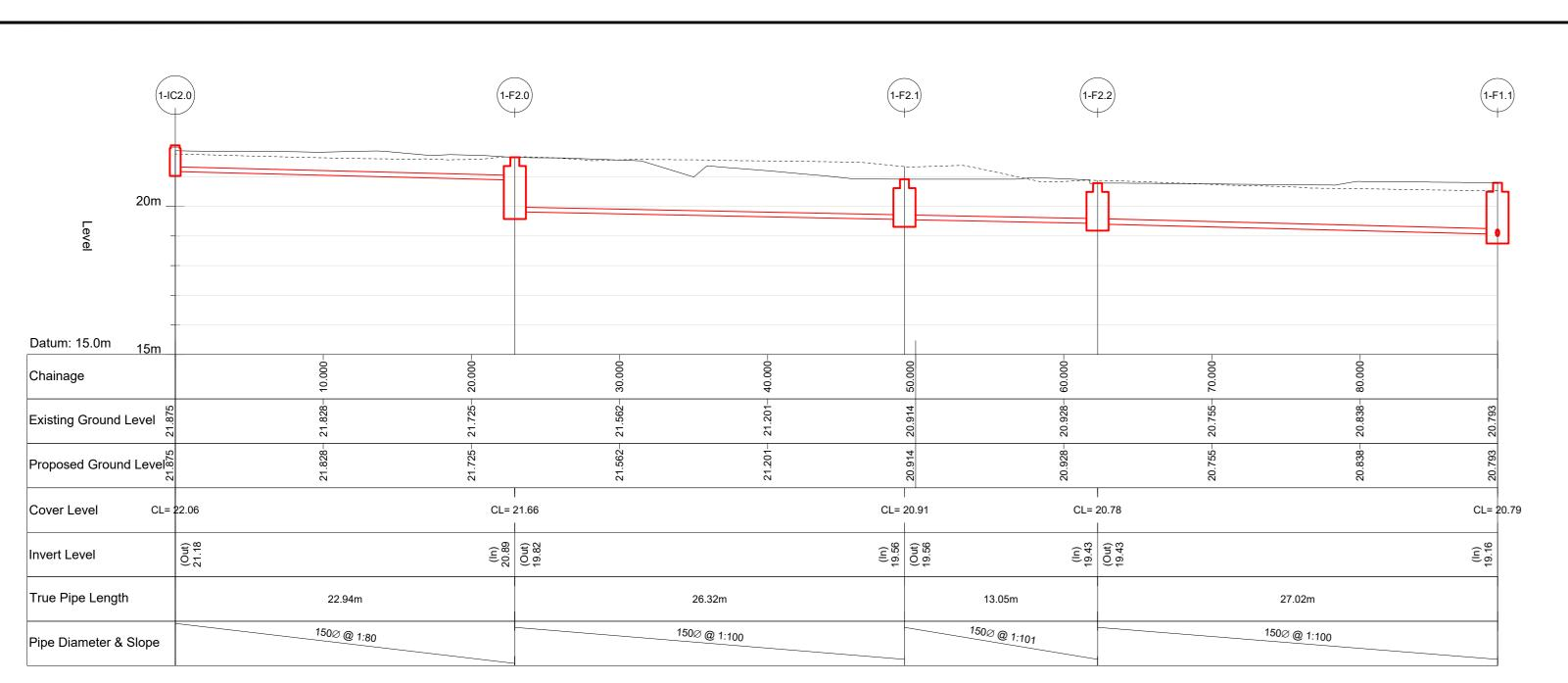




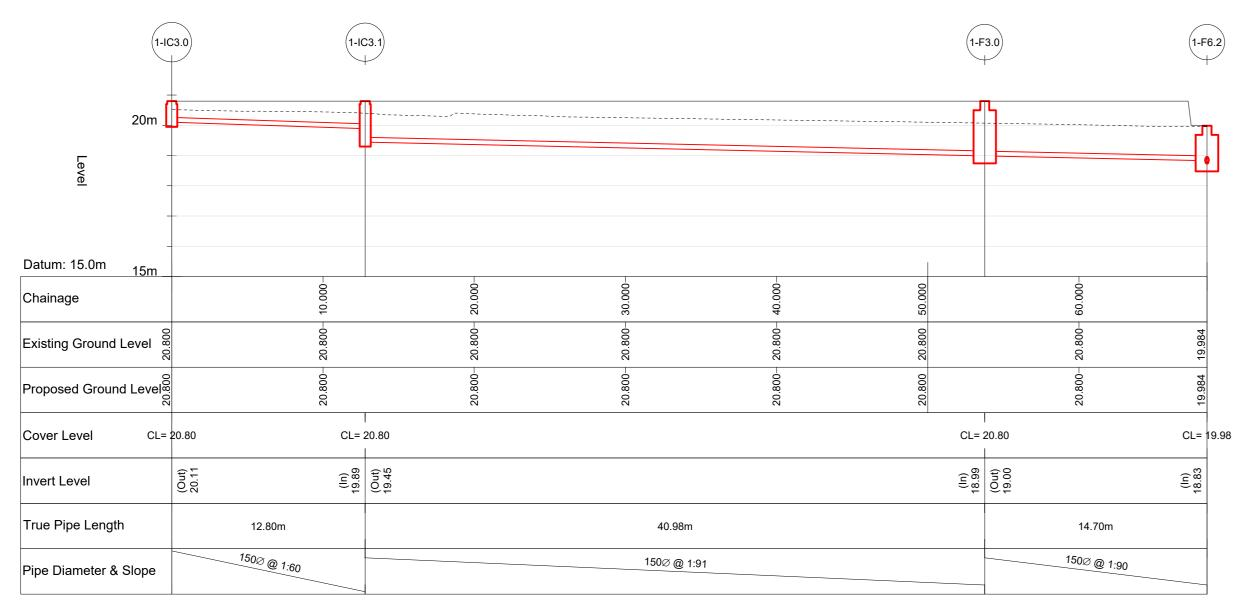




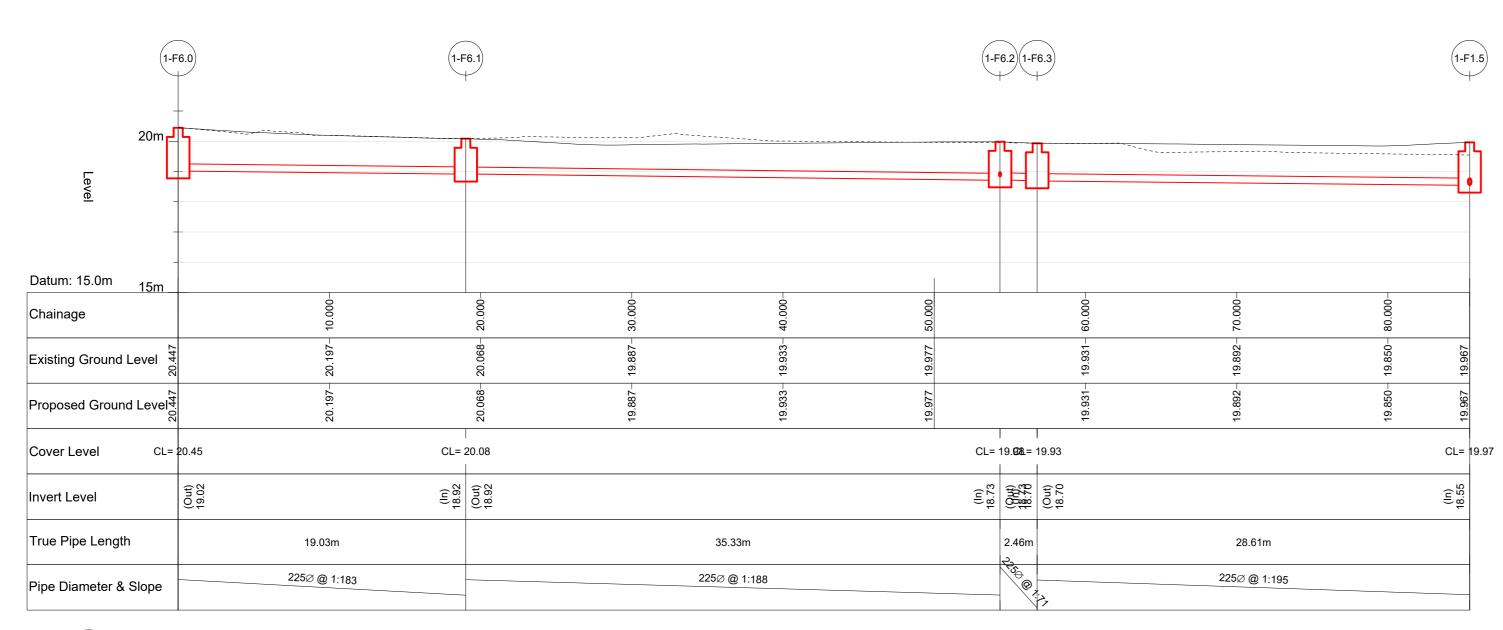




# F2 SECTION - SCALE @ A0: H=1:250; V=1:125 SCALE @ A2: H=1:500; V=1:250




# F3 SECTION - SCALE @ A0: H=1:250; V=1:125 SCALE @ A2: H=1:500; V=1:250



F6 SECTION

- SCALE @ A0: H=1:250; V=1:125
SCALE @ A2: H=1:500; V=1:250



NOTES

THIS DRAWING IS TO BE READ IN CONJUNCTION WITH ALL ENGINEERS & ARCHITECT'S DRAWINGS.FIGURED DIMENSIONS ONLY (NOT SCALING) TO

## Appendix II (e)

# Irish Water Diversions Confirmation of Feasibility

Bailey Gibson SHD SD06.IR/Rev0



Claire Pomroy C/O DBTR-SCR1 Fund, a Sub-Fund of the CWTC Multi Family ICAV 70 Sir John Rogerson's Quay Dublin 2 D02 R296

11 March 2022

Dear Claire

Uisce Éireann Bosca OP 448 Oifig Sheachadta na Cathrach Theas Cathair Chorcal

Irish Water PO Box 448, South City Delivery Office, Cark City.

www.water.ie

Re: DIV21315 - 326-328 South Circular Road, Dublin 8, Dublin- Diversion enquiry.

Irish Water has reviewed your enquiry in relation to the diversion of existing 225mm concrete foul main and 150mm DI water main to facilitate the new housing development at 326-328 South Circular Road, Dublin 8, Dublin as indicated on drawings 1023 rev. PL4, 1032 rev. PL5 & 1120 rev. PL3.

Based upon the details you have provided with your enquiry and as assessed by Irish Water, we wish to advise you that, in this instance, Irish Water will accept the proposed diversion of existing 225mm concrete foul main with new 300mm uPVC foul main and existing 150mm DI water main with new 150mm HDPE water main to accommodate the new housing development. Subject to the conditions set out below being in place.

- 1. The construction shall be constructed in strict accordance to drawings 1023 rev. PL4, 1032 rev. PL5 & 1120 rev. PL3.
- 2. Applicant has to upgrade the existing 300mm to 375mm foul crossing road main section on Donore Ave.
- 3. Applicant has to register new wayleaves over the new diverted mains.
- 4. Coombe Women and Infants University Hospital is being fed from the proposal 150mm DI water main. Hospital will need to be notified in advance for the proposal diversion works.

You are advised that this correspondence does not constitute an agreement in whole or in part to provide a diversion of Irish Water infrastructure and is provided subject to diversion agreement being executed at a later date.

If you have any further questions, please contact Juan Antonio Gragera Rubio from the diversions team on email diversions@water.ie. For further information, visit www.water.ie/connections

Yours sincerely,

Gronne Haceis

Yvonne Harris Head of Customer Operations

# **Appendix III**

# **Surface Water Drainage**

Computer Output for Full Network Simulation for the 1, 30 and 100 Year Storm Events

Bailey Gibson SHD SD06.IR/Rev0

0.277

## Met Eireann Return Period Rainfall Depths for sliding Durations Irish Grid: Easting: 314256, Northing: 232888,

|          | Interval        |              |          |        |        | Years  |        |        |        |        |        |        |        |        |
|----------|-----------------|--------------|----------|--------|--------|--------|--------|--------|--------|--------|--------|--------|--------|--------|
| DURATION | 6months, lyear, | 2,           | , 4,     | 5,     | 10,    | 20,    | 30,    | 50,    | 75,    | 100,   | 150,   | 200,   | 250,   | 500,   |
| 5 mins   | 2.4, _3.5,_     | 4.1, 5.0     | , 5.6,   | 6.1,   | 7.7,   | 9.6,   | 10.8,  | 12.6,  | 14.1,  | 15.4,  | 17.3,  | 18.8,  | 20.0,  | N/A ,  |
| 10 mins  | 3.4, 4.9,       | 5.7, 7.0     | , 7.9,   | 8.5,   | 10.8,  | 13.3,  | 15.1,  | 17.5,  | 19.7,  | 21.4,  | 24.1,  | 26.1,  | 27.9,  | N/A ,  |
| 15 mins  | 4.0, 5.8,       | 6.8, 8.2     | , 9.3,   | 10.0,  | 12.7,  | 15.7,  | 17.7,  | 20.6,  | 23.2,  | 25.2,  | 28.3,  | 30.7,  | 32.8,  | N/A ,  |
| 30 mins  | 5.3, 7.5,       | 8.8, 10.6    | , 11.9,  | 12.8,  | 16.1,  | 19.7,  | 22.2,  | 25.6,  | 28.7,  | 31.1,  | 34.8,  | 37.7,  | 40.1,  | N/A ,  |
| 1 hours  | 7.0, 9.8,       | 11.4, 13.    | , 15.2,  | 16.4,  | 20.4,  | 24.8,  | 27.8,  | 31.9,  | 35.6,  | 38.5,  | 42.9,  | 46.3,  | 49.1,  | N/A ,  |
| 2 hours  | 9.2, 12.8,      | 14.7, 17.6   | , 19.5,  | 21.0,  | 25.8,  | 31.2,  | 34.8,  | 39.8,  | 44.2,  | 47.6,  | 52.8,  | 56.8,  | 60.2,  | N/A ,  |
| 3 hours  | 10.9, 15.0,     | 17.2, 20.4   | , 22.5,  | 24.2,  | 29.6,  | 35.7,  | 39.7,  | 45.2,  | 50.1,  | 53.9,  | 59.6,  | 64.1,  | 67.8,  | N/A ,  |
| 4 hours  | 12.2, 16.7,     | 19.1, 22.6   | , 25.0,  | 26.8,  | 32.7,  | 39.3,  | 43.5,  | 49.5,  | 54.8,  | 58.8,  | 65.0,  | 69.8,  | 73.7,  | N/A ,  |
| 6 hours  | 14.4, 19.5,     | 22.2, 26.2   | , 28.9,  | 31.0,  | 37.6,  | 44.9,  | 49.7,  | 56.3,  | 62.1,  | 66.6,  | 73.4,  | 78.6,  | 83.0,  | N/A ,  |
| 9 hours  | 16.9, 22.8,     | 25.9, 30.4   | , 33.4,  | 35.7,  | 43.2,  | 51.4,  | 56.7,  | 64.0,  | 70.4,  | 75.4,  | 82.9,  | 88.7,  | 93.4,  | N/A ,  |
| 12 hours | 19.0, 25.5,     | 28.8, 33.8   | , 37.1,  | 39.6,  | 47.6,  | 56.5,  | 62.2,  | 70.1,  | 77.0,  | 82.3,  | 90.4,  | 96.5,  | 101.6, | N/A ,  |
| 18 hours | 22.4, 29.8,     | 33.6, 39.2   | , 42.9,  | 45.7,  | 54.7,  | 64.6,  | 70.9,  | 79.7,  | 87.4,  | 93.2,  | 102.0, | 108.8, | 114.4, | N/A ,  |
| 24 hours | 25.1, 33.2,     | 37.4, 43.    | , 47.5,  | 50.6,  | 60.4,  | 71.0,  | 77.9,  | 87.3,  | 95.5,  | 101.8, | 111.2, | 118.5, | 124.4, | 144.7, |
| 2 days   | 30.8, 40.0,     | 44.6, 51.4   | , 55.8,  | 59.1,  | 69.7,  | 81.1,  | 88.4,  | 98.3,  | 106.9, | 113.4, | 123.2, | 130.7, | 136.8, | 157.5, |
| 3 days   | 35.4, 45.4,     | 50.5, 57.    | , 62.5,  | 66.1,  | 77.3,  | 89.4,  | 97.1,  | 107.5, | 116.5, | 123.2, | 133.4, | 141.1, | 147.4, | 168.7, |
| 4 days   | 39.4, 50.1,     | 55.6, 63.3   | , 68.3,  | 72.1,  | 84.0,  | 96.7,  | 104.7, | 115.5, | 124.8, | 131.9, | 142.4, | 150.4, | 156.9, | 178.8, |
| 6 days   | 46.4, 58.4,     | 64.4, 72.9   | , 78.4,  | 82.6,  | 95.5,  | 109.2, | 117.8, | 129.5, | 139.4, | 146.9, | 158.1, | 166.5, | 173.3, | 196.3, |
| 8 days   | 52.5, 65.7,     | 72.2, 81.4   | , 87.3,  | 91.7,  | 105.6, | 120.2, | 129.3, | 141.6, | 152.1, | 160.0, | 171.7, | 180.5, | 187.7, | 211.7, |
| 10 days  | 58.2, 72.3,     | 79.2, 89.0   | , 95.3,  | 100.0, | 114.7, | 130.1, | 139.7, | 152.6, | 163.5, | 171.8, | 184.0, | 193.2, | 200.6, | 225.6, |
| 12 days  | 63.4, 78.4,     | 85.7, 96.3   | , 102.7, | 107.7, | 123.1, | 139.2, | 149.2, | 162.7, | 174.1, | 182.6, | 195.4, | 204.9, | 212.6, | 238.3, |
| 16 days  | 73.1, 89.7,     | 97.8, 109.3  | , 116.3, | 121.8, | 138.5, | 155.9, | 166.7, | 181.1, | 193.3, | 202.4, | 216.0, | 226.1, | 234.3, | 261.6, |
| 20 days  | 82.1, 100.0,    | 108.8, 121.0 | , 128.8, | 134.6, | 152.5, | 171.0, | 182.5, | 197.8, | 210.7, | 220.4, | 234.6, | 245.3, | 253.9, | 282.5, |
| 25 days  | 92.5, 112.1,    | 121.6, 134.8 | , 143.2, | 149.4, | 168.6, | 188.4, | 200.7, | 217.0, | 230.7, | 240.9, | 256.0, | 267.3, | 276.4, | 306.5, |
| NOTES:   |                 |              |          |        |        |        |        |        |        |        |        |        |        |        |

N/A Data not available

These values are derived from a Depth Duration Frequency (DDF) Model

For details refer to:

'Fitzgerald D. L. (2007), Estimates of Point Rainfall Frequencies, Technical Note No. 61, Met Eireann, Dublin', Available for download at www.met.ie/climate/dataproducts/Estimation-of-Point-Rainfall-Frequencies\_TN61.pdf



Barrett Mahony Consulting Engineers Sandwith House 52-54 Lower Sandwith Street Dublin 2, D02 WR26 File: Drainage Model 2022-06-09.pfd

Network: Storm Network

DH

26/01/2021

Page 1 Players Site

South Circular Road

Site 3

## MAIN NETWORK AND PITCH SIDE ATTENUATION TANK

#### **Design Settings**

Rainfall Methodology FSR Return Period (years) 5 Additional Flow (%) 0

FSR Region England and Wales

M5-60 (mm) 16.400 Ratio-R 0.277

CV 1.000 Time of Entry (mins) 4.00 Maximum Time of Concentration (mins) 30.00

Maximum Rainfall (mm/hr) 50.0

Minimum Velocity (m/s) 1.00

Connection Type Level Inverts

Minimum Backdrop Height (m) 0.200
Preferred Cover Depth (m) 1.200
Include Intermediate Ground
✓

Enforce best practice design rules x

#### **Circular Link Type**

Shape Circular Barrels 1 Auto Increment (mm) 75 Follow Ground x

#### **Available Diameters (mm)**

100 150

#### (Trench) Link Type

Shape Rectangular Height (mm) 1725 Follow Ground x
Barrels 1 Auto Increment (mm) 75

#### **Available Diameters (mm)**

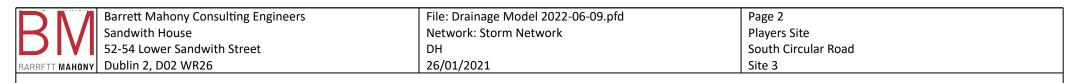
100

#### (Trench) Link Type

Shape Rectangular Height (mm) 900 Follow Ground x
Barrels 1 Auto Increment (mm) 75

#### **Available Diameters (mm)**

100



#### (Trench) Link Type

Shape Rectangular Height (mm) 1838 Follow Ground x
Barrels 1 Auto Increment (mm) 75

#### **Available Diameters (mm)**

100

#### (Trench) Link Type

Shape Rectangular Height (mm) 1838 Follow Ground x
Barrels 1 Auto Increment (mm) 75

#### **Available Diameters (mm)**

100

#### (Trench) Link Type

Shape Rectangular Height (mm) 1323 Follow Ground x
Barrels 1 Auto Increment (mm) 75

#### **Available Diameters (mm)**

100

#### (Trench) Link Type

Shape Rectangular Height (mm) 1610 Follow Ground x
Barrels 1 Auto Increment (mm) 75

#### **Available Diameters (mm)**

100



**Barrett Mahony Consulting Engineers** Sandwith House 52-54 Lower Sandwith Street

File: Drainage Model 2022-06-09.pfd

Network: Storm Network

DH

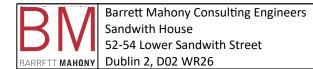
26/01/2021

Page 3 Players Site South Circular Road

Site 3

#### **Nodes**

|              | Name     | Area<br>(ha) | T of E<br>(mins) | Cover<br>Level<br>(m) | Node<br>Type | Manhole<br>Type | Diameter<br>(mm) | Easting<br>(m) | Northing<br>(m) | Depth<br>(m) |
|--------------|----------|--------------|------------------|-----------------------|--------------|-----------------|------------------|----------------|-----------------|--------------|
| $\checkmark$ | 1-S1.10  |              |                  | 20.025                | Manhole      | Adoptable       | 1200             | 714140.677     | 732840.912      | 2.044        |
| $\checkmark$ | 1-S1.11  |              |                  | 19.898                | Manhole      | Adoptable       | 1350             | 714186.401     | 732835.447      | 2.008        |
| $\checkmark$ | 1-S1.12  | 0.178        | 4.00             | 20.053                | Manhole      | Adoptable       | 1350             | 714208.512     | 732896.868      | 2.350        |
| $\checkmark$ | 1-S1.13  | 0.047        | 4.00             | 19.850                | Manhole      | Adoptable       | 1500             | 714174.394     | 732916.481      | 2.278        |
| $\checkmark$ | DCC_S1.0 | 0.176        | 4.00             | 19.800                | Manhole      | Adoptable       | 1500             | 714040.144     | 732900.742      | 1.425        |
| $\checkmark$ | DCC_S1.1 | 0.052        | 4.00             | 19.800                | Manhole      | Adoptable       | 1500             | 714043.940     | 732930.904      | 1.594        |
| $\checkmark$ | DCC_S1.2 | 0.434        | 4.00             | 19.800                | Manhole      | Adoptable       | 1500             | 714125.586     | 732926.048      | 2.048        |
| $\checkmark$ | 1-S1.14  | 0.505        | 4.00             | 19.300                | Manhole      | Adoptable       | 1500             | 714161.987     | 732942.365      | 1.824        |
| $\checkmark$ | 1-S1.15  | 0.014        | 4.00             | 19.200                | Manhole      | Adoptable       | 1500             | 714175.823     | 732948.556      | 1.775        |
| $\checkmark$ | 1-S1.16  | 0.000        |                  | 19.300                | Manhole      | Adoptable       | 1500             | 714156.128     | 732992.789      | 2.036        |
| $\checkmark$ | 1-S8.0   | 0.110        | 4.00             | 19.170                | Manhole      | Adoptable       | 1500             | 714166.138     | 732950.517      | 0.900        |
| $\checkmark$ | 1-58.1   | 0.000        |                  | 18.650                | Manhole      | Adoptable       | 1500             | 714132.776     | 733025.449      | 1.196        |
| $\checkmark$ | 1-S1.17  | 0.042        | 4.00             | 18.650                | Manhole      | Adoptable       | 1500             | 714140.145     | 733028.688      | 1.517        |
| $\checkmark$ | 1-\$1.18 | 0.087        | 4.00             | 18.590                | Manhole      | Adoptable       | 1500             | 714186.037     | 733048.740      | 1.624        |
| $\checkmark$ | 1-S10.0  | 0.035        | 4.00             | 19.250                | Manhole      | Adoptable       | 750              | 714184.268     | 732939.780      | 0.900        |
| $\checkmark$ | 1-S10.1  | 0.038        | 4.00             | 19.700                | Manhole      | Adoptable       | 1500             | 714218.415     | 732953.407      | 1.589        |
| $\checkmark$ | 1-S10.2  | 0.029        | 4.00             | 19.600                | Manhole      | Adoptable       | 1500             | 714248.301     | 732973.800      | 1.725        |
| $\checkmark$ | 1-S10.3  | 0.025        | 4.00             | 19.500                | Manhole      | Adoptable       | 1500             | 714280.361     | 732981.019      | 1.838        |
| <b>√</b>     | 1-S10.4  | 0.036        | 4.00             | 18.600                | Manhole      | Adoptable       | 1500             | 714311.560     | 733001.855      | 1.182        |
| $\checkmark$ | 1-S10.5  | 0.042        | 4.00             | 18.415                | Manhole      | Adoptable       | 1500             | 714290.727     | 733046.995      | 1.323        |
| $\checkmark$ | 1-S1.19  | 0.065        | 4.00             | 18.410                | Manhole      | Adoptable       | 1800             | 714272.398     | 733086.706      | 1.758        |
| $\checkmark$ | 1-S1.20  | 0.042        | 4.00             | 18.250                | Manhole      | Adoptable       | 1500             | 714278.895     | 733089.595      | 1.622        |
| $\checkmark$ | 1-S1.21  |              |                  | 18.325                | Manhole      | Adoptable       | 1500             | 714302.118     | 733066.558      | 1.806        |
| ,            |          |              |                  |                       |              |                 |                  |                |                 |              |
| ✓            | 1-\$4.0  | 0.175        | 4.00             | 20.600                | Manhole      | Adoptable       | 1200             | 714035.858     | 732822.105      | 1.970        |
| <b>√</b>     | 1-S3.1   | 0.095        | 4.00             | 20.940                | Manhole      | Adoptable       | 1200             | 714010.299     | 732759.711      | 1.370        |
| <b>√</b>     | 1-S2.0   | 0.034        | 4.00             | 21.340                | Manhole      | Adoptable       | 1200             | 714021.622     | 732731.676      | 1.780        |
| <b>√</b>     | 1-S2.1   | 0.019        | 4.00             | 20.820                | Manhole      | Adoptable       | 1200             | 714021.026     | 732758.674      | 1.530        |
| <b>√</b>     | 1-S1.0   | 0.075        | 4.00             | 21.700                | Manhole      | Adoptable       | 1200             | 713958.265     | 732733.098      | 1.380        |
| <b>√</b>     | 1-S1.1   | 0.059        | 4.00             | 20.930                | Manhole      | Adoptable       | 1200             | 713957.681     | 732788.737      | 1.769        |
| <b>√</b>     | 1-S1.2   | 0.046        | 4.00             | 20.770                | Manhole      | Adoptable       | 1200             | 713962.785     | 732791.803      | 1.733        |
| $\checkmark$ | 1-S1.3   | 0.170        | 4.00             | 20.810                | Manhole      | Adoptable       | 1350             | 714024.123     | 732784.179      | 2.082        |



Network: Storm Network

DH

26/01/2021

Page 4 Players Site South Circular Road

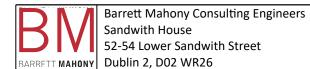
Site 3

#### **Nodes**

|              | Name   | Area<br>(ha) | T of E<br>(mins) | Cover<br>Level<br>(m) | Node<br>Type | Manhole<br>Type | Diameter<br>(mm) | Easting<br>(m) | Northing<br>(m) | Depth<br>(m) |
|--------------|--------|--------------|------------------|-----------------------|--------------|-----------------|------------------|----------------|-----------------|--------------|
| $\checkmark$ | 1-S1.4 | 0.007        | 4.00             | 20.640                | Manhole      | Adoptable       | 1350             | 714028.662     | 732815.929      | 2.055        |
| $\checkmark$ | 1-S1.5 | 0.065        | 4.00             | 20.600                | Manhole      | Adoptable       | 1350             | 714029.822     | 732822.844      | 2.065        |
| $\checkmark$ | 1-S1.6 | 0.030        | 4.00             | 20.020                | Manhole      | Adoptable       | 1350             | 714035.293     | 732865.476      | 1.676        |
| $\checkmark$ | 1-S5.0 | 0.050        | 4.00             | 20.510                | Manhole      | Adoptable       | 1200             | 713964.471     | 732855.975      | 0.970        |
| $\checkmark$ | 1-S5.1 | 0.048        | 4.00             | 20.090                | Manhole      | Adoptable       | 1200             | 713967.439     | 732879.507      | 0.829        |
| $\checkmark$ | 1-S5.2 | 0.035        | 4.00             | 19.940                | Manhole      | Adoptable       | 1200             | 714002.549     | 732875.135      | 0.915        |
| $\checkmark$ | 1-S5.3 | 0.065        | 4.00             | 19.960                | Manhole      | Adoptable       | 1200             | 714007.563     | 732877.193      | 0.962        |
| $\checkmark$ | 1-S1.7 | 0.050        | 4.00             | 19.920                | Manhole      | Adoptable       | 1500             | 714041.873     | 732872.233      | 1.643        |
| $\checkmark$ | 1-S1.8 | 0.034        | 4.00             | 19.990                | Manhole      | Adoptable       | 1500             | 714092.873     | 732864.122      | 1.836        |
| $\checkmark$ | 1-S1.9 | 0.031        | 4.00             | 20.470                | Manhole      | Adoptable       | 1500             | 714090.662     | 732847.303      | 2.356        |

#### Links (Results)

|              | Name  | US<br>Node | DS<br>Node | Vel<br>(m/s) | Cap<br>(I/s) | Flow<br>(I/s) | US<br>Depth<br>(m) | DS<br>Depth<br>(m) | Minimum<br>Depth<br>(m) | Maximum<br>Depth<br>(m) | Σ Area<br>(ha) | Σ Add<br>Inflow<br>(I/s) | Pro<br>Depth<br>(mm) | Pro<br>Velocity<br>(m/s) |
|--------------|-------|------------|------------|--------------|--------------|---------------|--------------------|--------------------|-------------------------|-------------------------|----------------|--------------------------|----------------------|--------------------------|
| ?            | 1.010 | 1-S1.10    | 1-S1.11    | 1.049        | 227.1        | 189.1         | 1.508              | 1.483              | 1.483                   | 1.508                   | 1.088          | 0.0                      | 368                  | 1.168                    |
| $\checkmark$ | 1.011 | 1-S1.11    | 1-S1.12    | 1.191        | 257.9        | 173.0         | 1.483              | 1.825              | 1.483                   | 1.825                   | 1.088          | 0.0                      | 316                  | 1.273                    |
| $\checkmark$ | 1.012 | 1-S1.12    | 1-S1.13    | 1.288        | 278.8        | 199.0         | 1.825              | 1.753              | 1.753                   | 1.825                   | 1.266          | 0.0                      | 329                  | 1.394                    |
| ?            | 1.013 | 1-\$1.13   | 1-S1.14    | 1.542        | 593.5        | 205.0         | 1.578              | 1.124              | 1.124                   | 1.578                   | 1.313          | 0.0                      | 283                  | 1.406                    |
| ?            | 6.000 | DCC_S1.0   | DCC_S1.1   | 1.666        | 360.7        | 31.8          | 0.900              | 1.069              | 0.900                   | 1.069                   | 0.176          | 0.0                      | 104                  | 1.044                    |
| ?            | 6.001 | DCC_S1.1   | DCC_S1.2   | 1.666        | 360.7        | 41.2          | 1.069              | 1.523              | 1.069                   | 1.523                   | 0.228          | 0.0                      | 119                  | 1.124                    |
| $\checkmark$ | 6.002 | DCC_S1.2   | 1-S1.14    | 1.666        | 360.7        | 119.6         | 1.523              | 1.245              | 1.245                   | 1.523                   | 0.662          | 0.0                      | 207                  | 1.503                    |
| ?            | 1.014 | 1-\$1.14   | 1-S1.15    | 1.803        | 1147.3       | 384.5         | 0.924              | 0.875              | 0.875                   | 0.924                   | 2.480          | 0.0                      | 357                  | 1.633                    |
| ?            | 1.015 | 1-\$1.15   | 1-S1.16    | 1.803        | 1147.3       | 379.7         | 0.875              | 1.136              | 0.875                   | 1.136                   | 2.494          | 0.0                      | 355                  | 1.627                    |
| ?            | 1.016 | 1-S1.16    | 1-S1.17    | 1.803        | 1147.3       | 370.4         | 1.136              | 0.617              | 0.617                   | 1.136                   | 2.494          | 0.0                      | 350                  | 1.618                    |
| ?            | 7.000 | 1-\$1.14   | 1-58.0     | 0.648        | 25.7         | 0.0           | 0.550              | 0.443              | 0.443                   | 0.550                   | 0.000          | 0.0                      | 0                    | 0.000                    |
| ?            | 7.001 | 1-\$8.0    | 1-58.1     | 1.000        | 39.8         | 19.9          | 0.675              | 0.638              | 0.638                   | 0.675                   | 0.110          | 0.0                      | 112                  | 0.999                    |
| ?            | 7.002 | 1-58.1     | 1-S1.17    | 1.173        | 46.7         | 19.9          | 0.971              | 1.036              | 0.971                   | 1.036                   | 0.110          | 0.0                      | 102                  | 1.127                    |
| ?            | 1.017 | 1-S1.17    | 1-\$1.18   | 1.803        | 1147.3       | 382.5         | 0.617              | 0.724              | 0.617                   | 0.724                   | 2.646          | 0.0                      | 356                  | 1.631                    |
| ?            | 1.018 | 1-S1.18    | 1-S1.19    | 1.803        | 1147.3       | 385.2         | 0.724              | 0.858              | 0.724                   | 0.858                   | 2.733          | 0.0                      | 358                  | 1.634                    |
| ?            | 8.000 | 1-S10.0    | 1-S10.1    | 1.052        | 41.8         | 6.3           | 0.675              | 1.364              | 0.675                   | 1.364                   | 0.035          | 0.0                      | 59                   | 0.765                    |



Network: Storm Network

DH

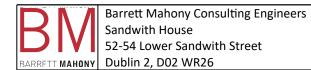
26/01/2021

Page 5 Players Site South Circular Road

Site 3

|--|

|              | Name  | US<br>Node | DS<br>Node       | Vel<br>(m/s) | Cap<br>(I/s) | Flow<br>(I/s) | US<br>Depth<br>(m) | DS<br>Depth<br>(m) | Minimum<br>Depth<br>(m) | Maximum<br>Depth<br>(m) | Σ Area<br>(ha) | Σ Add<br>Inflow<br>(I/s) | Pro<br>Depth<br>(mm) | Pro<br>Velocity<br>(m/s) |
|--------------|-------|------------|------------------|--------------|--------------|---------------|--------------------|--------------------|-------------------------|-------------------------|----------------|--------------------------|----------------------|--------------------------|
| $\checkmark$ | 8.001 | 1-S10.1    | 1-S10.2          | 1.053        | 41.9         | 13.2          | 1.364              | 1.500              | 1.364                   | 1.500                   | 0.073          | 0.0                      | 87                   | 0.935                    |
| $\checkmark$ | 8.002 | 1-S10.2    | 1-S10.3          | 1.050        | 41.7         | 18.4          | 1.500              | 1.613              | 1.500                   | 1.613                   | 0.102          | 0.0                      | 105                  | 1.020                    |
| ?            | 8.003 | 1-S10.3    | 1-S10.4          | 1.052        | 41.8         | 22.9          | 1.613              | 0.957              | 0.957                   | 1.613                   | 0.127          | 0.0                      | 119                  | 1.076                    |
| ?            | 8.004 | 1-S10.4    | 1-S10.5          | 1.056        | 42.0         | 29.5          | 0.957              | 1.098              | 0.957                   | 1.098                   | 0.163          | 0.0                      | 139                  | 1.141                    |
| ?            | 8.005 | 1-S10.5    | 1-S1.19          | 1.065        | 42.3         | 37.0          | 1.098              | 1.385              | 1.098                   | 1.385                   | 0.205          | 0.0                      | 164                  | 1.197                    |
| ?            | 1.019 | 1-\$1.19   | 1-S1.20          | 0.750        | 29.8         | 417.8         | 1.533              | 1.397              | 1.397                   | 1.533                   | 3.003          | 0.0                      | 225                  | 0.763                    |
| ?            | 1.020 | 1-S1.20    | 1-S1.21          | 1.041        | 114.9        | 423.7         | 1.247              | 1.431              | 1.247                   | 1.431                   | 3.045          | 0.0                      | 375                  | 1.054                    |
| <b>√</b>     | 4.000 | 1-S4.0     | 1-S1.5           | 1.463        | 58.2         | 31.6          | 1.745              | 1.821              | 1.745                   | 1.821                   | 0.175          | 0.0                      | 118                  | 1.492                    |
| ,<br>,       | 3.000 | 1-S3.1     | 1-S1.5<br>1-S2.1 | 1.419        | 56.4         | 17.2          | 1.145              | 1.152              | 1.145                   | 1.152                   | 0.175          | 0.0                      | 85                   | 1.248                    |
| ·<br>✓       | 2.000 | 1-S2.0     | 1-S2.1           | 1.307        | 52.0         | 6.1           | 1.555              | 1.305              | 1.305                   | 1.555                   | 0.033          | 0.0                      | 52                   | 0.886                    |
| <b>√</b>     | 2.001 | 1-S2.1     | 1-S1.3           | 1.065        | 42.3         | 26.7          | 1.305              | 1.466              | 1.305                   | 1.466                   | 0.148          | 0.0                      | 130                  | 1.124                    |
| ?            | 1.000 | 1-S1.0     | 1-S1.3           | 1.892        | 75.2         | 13.6          | 1.155              | 1.544              | 1.155                   | 1.544                   | 0.075          | 0.0                      | 65                   | 1.445                    |
| ✓            | 1.001 | 1-S1.1     | 1-S1.2           | 1.892        | 75.2         | 24.2          | 1.544              | 1.508              | 1.508                   | 1.544                   | 0.134          | 0.0                      | 87                   | 1.690                    |
| √            | 1.002 | 1-S1.2     | 1-S1.3           | 1.277        | 141.1        | 32.5          | 1.358              | 1.707              | 1.358                   | 1.707                   | 0.180          | 0.0                      | 122                  | 1.045                    |
| ✓            | 1.003 | 1-S1.3     | 1-S1.4           | 1.351        | 214.9        | 90.0          | 1.632              | 1.605              | 1.605                   | 1.632                   | 0.498          | 0.0                      | 203                  | 1.293                    |
| $\checkmark$ | 1.004 | 1-S1.4     | 1-S1.5           | 1.716        | 272.9        | 91.3          | 1.605              | 1.615              | 1.605                   | 1.615                   | 0.505          | 0.0                      | 179                  | 1.552                    |
| $\checkmark$ | 1.005 | 1-\$1.5    | 1-S1.6           | 1.351        | 214.9        | 134.6         | 1.615              | 1.226              | 1.226                   | 1.615                   | 0.745          | 0.0                      | 259                  | 1.423                    |
| ?            | 1.006 | 1-S1.6     | 1-S1.7           | 1.716        | 272.9        | 140.0         | 1.226              | 1.193              | 1.193                   | 1.226                   | 0.775          | 0.0                      | 229                  | 1.728                    |
| ?            | 5.000 | 1-S5.0     | 1-S5.1           | 1.419        | 56.4         | 9.0           | 0.745              | 0.604              | 0.604                   | 0.745                   | 0.050          | 0.0                      | 60                   | 1.042                    |
| ?            | 5.001 | 1-S5.1     | 1-S5.2           | 1.281        | 90.6         | 17.7          | 0.529              | 0.615              | 0.529                   | 0.615                   | 0.098          | 0.0                      | 89                   | 0.999                    |
| ?            | 5.002 | 1-S5.2     | 1-S5.3           | 1.277        | 141.1        | 24.0          | 0.540              | 0.587              | 0.540                   | 0.587                   | 0.133          | 0.0                      | 104                  | 0.962                    |
| ?            | 5.003 | 1-S5.3     | 1-S1.7           | 1.434        | 228.0        | 35.8          | 0.512              | 0.645              | 0.512                   | 0.645                   | 0.198          | 0.0                      | 120                  | 1.057                    |
| ?            | 1.007 | 1-S1.7     | 1-S1.8           | 1.088        | 235.5        | 184.9         | 1.118              | 1.311              | 1.118                   | 1.311                   | 1.023          | 0.0                      | 352                  | 1.199                    |
| $\checkmark$ | 1.008 | 1-\$1.8    | 1-S1.9           | 1.088        | 235.5        | 191.0         | 1.311              | 1.831              | 1.311                   | 1.831                   | 1.057          | 0.0                      | 361                  | 1.205                    |
| $\checkmark$ | 1.009 | 1-\$1.9    | 1-S1.10          | 1.143        | 247.4        | 196.2         | 1.831              | 1.519              | 1.519                   | 1.831                   | 1.088          | 0.0                      | 355                  | 1.262                    |



Network: Storm Network

DH

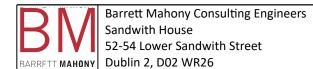
26/01/2021

Page 6
Players Site
South Circular Road
Site 3

#### Pipeline Schedule

| Link  | Length | Slope | Dia  | Link     | US CL  | US IL  | US Depth | DS CL  | DS IL  | DS Depth |
|-------|--------|-------|------|----------|--------|--------|----------|--------|--------|----------|
|       | (m)    | (1:X) | (mm) | Type     | (m)    | (m)    | (m)      | (m)    | (m)    | (m)      |
| 1.010 | 46.049 | 450.0 | 525  | Circular | 20.025 | 17.992 | 1.508    | 19.898 | 17.890 | 1.483    |
| 1.011 | 65.280 | 350.0 | 525  | Circular | 19.898 | 17.890 | 1.483    | 20.053 | 17.703 | 1.825    |
| 1.012 | 39.354 | 300.0 | 525  | Circular | 20.053 | 17.703 | 1.825    | 19.850 | 17.572 | 1.753    |
| 1.013 | 28.704 | 300.0 | 700  | Circular | 19.850 | 17.572 | 1.578    | 19.300 | 17.476 | 1.124    |
| 6.000 | 30.400 | 180.0 | 525  | Circular | 19.800 | 18.375 | 0.900    | 19.800 | 18.206 | 1.069    |
| 6.001 | 81.790 | 180.0 | 525  | Circular | 19.800 | 18.206 | 1.069    | 19.800 | 17.752 | 1.523    |
| 6.002 | 39.891 | 180.0 | 525  | Circular | 19.800 | 17.752 | 1.523    | 19.300 | 17.530 | 1.245    |
| 1.014 | 15.158 | 300.0 | 900  | Circular | 19.300 | 17.476 | 0.924    | 19.200 | 17.425 | 0.875    |
| 1.015 | 48.420 | 300.0 | 900  | Circular | 19.200 | 17.425 | 0.875    | 19.300 | 17.264 | 1.136    |
| 1.016 | 39.296 | 300.0 | 900  | Circular | 19.300 | 17.264 | 1.136    | 18.650 | 17.133 | 0.617    |
| 7.000 | 9.148  | 400.0 | 225  | Circular | 19.300 | 18.525 | 0.550    | 19.170 | 18.502 | 0.443    |
| 7.001 | 82.023 | 169.8 | 225  | Circular | 19.170 | 18.270 | 0.675    | 18.650 | 17.787 | 0.638    |
| 7.002 | 8.049  | 123.8 | 225  | Circular | 18.650 | 17.454 | 0.971    | 18.650 | 17.389 | 1.036    |
| 1.017 | 50.082 | 300.0 | 900  | Circular | 18.650 | 17.133 | 0.617    | 18.590 | 16.966 | 0.724    |
| 1.018 | 94.338 | 300.0 | 900  | Circular | 18.590 | 16.966 | 0.724    | 18.410 | 16.652 | 0.858    |

| Link  | US<br>Node | Dia<br>(mm) | Node<br>Type | MH<br>Type | DS<br>Node | Dia<br>(mm) | Node<br>Type | MH<br>Type |
|-------|------------|-------------|--------------|------------|------------|-------------|--------------|------------|
| 1.010 | 1-S1.10    | 1200        | Manhole      | Adoptable  | 1-S1.11    | 1350        | Manhole      | Adoptable  |
| 1.011 | 1-S1.11    | 1350        | Manhole      | Adoptable  | 1-S1.12    | 1350        | Manhole      | Adoptable  |
| 1.012 | 1-S1.12    | 1350        | Manhole      | Adoptable  | 1-S1.13    | 1500        | Manhole      | Adoptable  |
| 1.013 | 1-S1.13    | 1500        | Manhole      | Adoptable  | 1-S1.14    | 1500        | Manhole      | Adoptable  |
| 6.000 | DCC_S1.0   | 1500        | Manhole      | Adoptable  | DCC_S1.1   | 1500        | Manhole      | Adoptable  |
| 6.001 | DCC_S1.1   | 1500        | Manhole      | Adoptable  | DCC_S1.2   | 1500        | Manhole      | Adoptable  |
| 6.002 | DCC_S1.2   | 1500        | Manhole      | Adoptable  | 1-S1.14    | 1500        | Manhole      | Adoptable  |
| 1.014 | 1-\$1.14   | 1500        | Manhole      | Adoptable  | 1-S1.15    | 1500        | Manhole      | Adoptable  |
| 1.015 | 1-S1.15    | 1500        | Manhole      | Adoptable  | 1-S1.16    | 1500        | Manhole      | Adoptable  |
| 1.016 | 1-S1.16    | 1500        | Manhole      | Adoptable  | 1-S1.17    | 1500        | Manhole      | Adoptable  |
| 7.000 | 1-S1.14    | 1500        | Manhole      | Adoptable  | 1-S8.0     | 1500        | Manhole      | Adoptable  |
| 7.001 | 1-S8.0     | 1500        | Manhole      | Adoptable  | 1-58.1     | 1500        | Manhole      | Adoptable  |
| 7.002 | 1-58.1     | 1500        | Manhole      | Adoptable  | 1-S1.17    | 1500        | Manhole      | Adoptable  |
| 1.017 | 1-S1.17    | 1500        | Manhole      | Adoptable  | 1-S1.18    | 1500        | Manhole      | Adoptable  |
| 1.018 | 1-S1.18    | 1500        | Manhole      | Adoptable  | 1-S1.19    | 1800        | Manhole      | Adoptable  |



Network: Storm Network

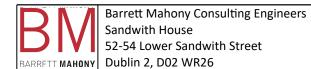
DH

26/01/2021

Page 7
Players Site
South Circular Road
Site 3

#### Pipeline Schedule

| Link  | Lengt<br>(m)  | h Slope<br>(1:X)   | Dia<br>(mm)   | Link<br>Type  | US CL<br>(m)  | US IL<br>(m)  | US Depth<br>(m)   | DS CL<br>(m)   |   | Depth<br>(m) |
|-------|---|--|---|---|---|---|---|--|---|--------------|
| 8.000 | 36.76   | 6 153.8  | 225   | Circular  | 19.250  | 18.350  | 0.675   | 19.700   | 18.111  | 1.364        |
| 8.001 | 36.18   | 1 153.3  | 225   | Circular  | 19.700  | 18.111  | 1.364   | 19.600   | 17.875  | 1.500        |
| 8.002 | 32.86   | 3 154.3  | 225   | Circular  | 19.600  | 17.875  | 1.500   | 19.500   | 17.662  | 1.613        |
| 8.003 | 37.51   | 7 153.8  | 225   | Circular  | 19.500  | 17.662  | 1.613   | 18.600   | 17.418  | 0.957        |
| 8.004 | 49.71   | 6 152.5  | 225   | Circular  | 18.600  | 17.418  | 0.957   | 18.415   | 17.092  | 1.098        |
| 8.005 | 43.73   | 7 150.0  | 225   | Circular  | 18.415  | 17.092  | 1.098   | 18.410   | 16.800  | 1.385        |
| 1.019 | 7.11  | 0 300.0  | 225   | Circular  | 18.410  | 16.652  | 1.533   | 18.250   | 16.628  | 1.397        |
| 1.020 | 32.71   | 1 300.0  | 375   | Circular  | 18.250  | 16.628  | 1.247   | 18.325   | 16.519  | 1.431        |
| 4.000 | 6.08  | 1 80.0   | 225   | Circular  | 20.600  | 18.630  | 1.745   | 20.600   | 18.554  | 1.821        |
| 3.000 | 10.77   | 7 85.0   | 225   | Circular  | 20.940  | 19.570  | 1.145   | 20.820   | 19.443  | 1.152        |
| 2.000 | 27.00   | 5 100.0  | 225   | Circular  | 21.340  | 19.560  | 1.555   | 20.820   | 19.290  | 1.305        |
| 2.001 | 25.69   | 2 150.0  | 225   | Circular  | 20.820  | 19.290  | 1.305   | 20.810   | 19.119  | 1.466        |
| 1.000 | 55.64   |  | 225   | Circular  | 21.700  | 20.320  | 1.155   | 20.930   | 19.161  | 1.544        |
| 1.001 | 5.95  | 4 48.0   | 225   | Circular  | 20.930  | 19.161  | 1.544   | 20.770   | 19.037  | 1.508        |
|       | Link  | US   | Dia   | Node  | МН  | DS  | Dia   | Node   | МН  |              |
|       |   | Node   | (mm)  | Type  | Type  |   | - /   | Type   | <b>T</b>  |              |
|       |   | Noue   | (111111)  | Type  |   | Nod   | e (mm)  | Type   | Type  |              |
|       | 8.000   | 1-S10.0  | 750   | Manhole   | Adoptab   |   |   | Manhole  |   |              |
|       | 8.000<br>8.001  | 1-S10.0<br>1-S10.1   | 750<br>1500   |   |   | ole 1-S10   | 0.1 1500<br>0.2 1500  |  | Adoptable<br>Adoptable  |              |
|       |   | 1-S10.0  | 750   | Manhole   | Adoptab   | ole 1-S10<br>ole 1-S10  | 0.1 1500<br>0.2 1500  | Manhole  | Adoptable<br>Adoptable  |              |
|       | 8.001   | 1-S10.0<br>1-S10.1   | 750<br>1500<br>1500<br>1500   | Manhole<br>Manhole  | Adoptab<br>Adoptab  | ole 1-S10<br>ole 1-S10<br>ole 1-S10   | 0.1 1500<br>0.2 1500<br>0.3 1500  | Manhole<br>Manhole   | Adoptable<br>Adoptable<br>Adoptable   |              |
|       | 8.001<br>8.002<br>8.003<br>8.004  | 1-S10.0<br>1-S10.1<br>1-S10.2  | 750<br>1500<br>1500   | Manhole<br>Manhole<br>Manhole   | Adoptab<br>Adoptab<br>Adoptab   | ole 1-S10<br>ole 1-S10<br>ole 1-S10<br>ole 1-S10  | 0.1 1500<br>0.2 1500<br>0.3 1500<br>0.4 1500  | Manhole<br>Manhole<br>Manhole  | Adoptable<br>Adoptable<br>Adoptable<br>Adoptable  |              |
|       | 8.001<br>8.002<br>8.003   | 1-S10.0<br>1-S10.1<br>1-S10.2<br>1-S10.3   | 750<br>1500<br>1500<br>1500   | Manhole<br>Manhole<br>Manhole   | Adoptab<br>Adoptab<br>Adoptab<br>Adoptab  | ble 1-S10<br>ble 1-S10<br>ble 1-S10<br>ble 1-S10<br>ble 1-S10   | 0.1 1500<br>0.2 1500<br>0.3 1500<br>0.4 1500<br>0.5 1500<br>19 1800   | Manhole<br>Manhole<br>Manhole<br>Manhole   | Adoptable<br>Adoptable<br>Adoptable<br>Adoptable<br>Adoptable   |              |
|       | 8.001<br>8.002<br>8.003<br>8.004<br>8.005<br>1.019  | 1-S10.0<br>1-S10.1<br>1-S10.2<br>1-S10.3<br>1-S10.4  | 750<br>1500<br>1500<br>1500<br>1500<br>1500<br>1500   | Manhole<br>Manhole<br>Manhole<br>Manhole  | Adoptab<br>Adoptab<br>Adoptab<br>Adoptab  | ble 1-S10<br>ble 1-S10<br>ble 1-S10<br>ble 1-S10<br>ble 1-S10<br>ble 1-S1.  | 0.1 1500<br>0.2 1500<br>0.3 1500<br>0.4 1500<br>0.5 1500<br>19 1800<br>20 1500  | Manhole<br>Manhole<br>Manhole<br>Manhole   | Adoptable<br>Adoptable<br>Adoptable<br>Adoptable<br>Adoptable<br>Adoptable  |              |
|       | 8.001<br>8.002<br>8.003<br>8.004<br>8.005   | 1-S10.0<br>1-S10.1<br>1-S10.2<br>1-S10.3<br>1-S10.4<br>1-S10.5   | 750<br>1500<br>1500<br>1500<br>1500<br>1500   | Manhole<br>Manhole<br>Manhole<br>Manhole<br>Manhole   | Adoptab<br>Adoptab<br>Adoptab<br>Adoptab<br>Adoptab   | ble 1-S10<br>ble 1-S10<br>ble 1-S10<br>ble 1-S10<br>ble 1-S10<br>ble 1-S1.  | 0.1 1500<br>0.2 1500<br>0.3 1500<br>0.4 1500<br>0.5 1500<br>19 1800<br>20 1500  | Manhole<br>Manhole<br>Manhole<br>Manhole<br>Manhole                                  | Adoptable Adoptable Adoptable Adoptable Adoptable Adoptable Adoptable   |              |
|       | 8.001<br>8.002<br>8.003<br>8.004<br>8.005<br>1.019  | 1-S10.0<br>1-S10.1<br>1-S10.2<br>1-S10.3<br>1-S10.4<br>1-S10.5<br>1-S1.19  | 750<br>1500<br>1500<br>1500<br>1500<br>1500<br>1500   | Manhole<br>Manhole<br>Manhole<br>Manhole<br>Manhole<br>Manhole                                  | Adoptab<br>Adoptab<br>Adoptab<br>Adoptab<br>Adoptab<br>Adoptab  | ble 1-S10<br>ble 1-S10<br>ble 1-S10<br>ble 1-S10<br>ble 1-S10<br>ble 1-S1.<br>ble 1-S1.<br>1-S1.                                  | 0.1 1500<br>0.2 1500<br>0.3 1500<br>0.4 1500<br>0.5 1500<br>19 1800<br>20 1500<br>21 1500   | Manhole<br>Manhole<br>Manhole<br>Manhole<br>Manhole<br>Manhole                       | Adoptable Adoptable Adoptable Adoptable Adoptable Adoptable Adoptable Adoptable   |              |
|       | 8.001<br>8.002<br>8.003<br>8.004<br>8.005<br>1.019<br>1.020                                     | 1-S10.0<br>1-S10.1<br>1-S10.2<br>1-S10.3<br>1-S10.4<br>1-S10.5<br>1-S1.19<br>1-S1.20<br>1-S4.0<br>1-S3.1                     | 750<br>1500<br>1500<br>1500<br>1500<br>1500<br>1800<br>1500                                 | Manhole<br>Manhole<br>Manhole<br>Manhole<br>Manhole<br>Manhole<br>Manhole                       | Adoptab<br>Adoptab<br>Adoptab<br>Adoptab<br>Adoptab<br>Adoptab<br>Adoptab<br>Adoptab                                  | ble 1-510 ble 1-510 ble 1-510 ble 1-510 ble 1-510 ble 1-51. ble 1-51. ble 1-51. ble 1-51.   | 0.1 1500<br>0.2 1500<br>0.3 1500<br>0.4 1500<br>0.5 1500<br>19 1800<br>20 1500<br>21 1500<br>5 1350<br>1 1200                               | Manhole<br>Manhole<br>Manhole<br>Manhole<br>Manhole<br>Manhole<br>Manhole            | Adoptable   |              |
|       | 8.001<br>8.002<br>8.003<br>8.004<br>8.005<br>1.019<br>1.020                                     | 1-S10.0<br>1-S10.1<br>1-S10.2<br>1-S10.3<br>1-S10.4<br>1-S10.5<br>1-S1.19<br>1-S1.20<br>1-S4.0<br>1-S3.1<br>1-S2.0           | 750<br>1500<br>1500<br>1500<br>1500<br>1500<br>1500<br>1200<br>12                           | Manhole<br>Manhole<br>Manhole<br>Manhole<br>Manhole<br>Manhole<br>Manhole                       | Adoptab<br>Adoptab<br>Adoptab<br>Adoptab<br>Adoptab<br>Adoptab<br>Adoptab   | ble 1-S10 ble 1-S10 ble 1-S10 ble 1-S10 ble 1-S10 ble 1-S10 ble 1-S1. ble 1-S1. ble 1-S1. ble 1-S1.                               | 0.1 1500<br>0.2 1500<br>0.3 1500<br>0.4 1500<br>0.5 1500<br>19 1800<br>20 1500<br>21 1500<br>5 1350<br>1 1200<br>1 1200                     | Manhole<br>Manhole<br>Manhole<br>Manhole<br>Manhole<br>Manhole<br>Manhole            | Adoptable                               |              |
|       | 8.001<br>8.002<br>8.003<br>8.004<br>8.005<br>1.019<br>1.020<br>4.000<br>3.000<br>2.000<br>2.001 | 1-S10.0<br>1-S10.1<br>1-S10.2<br>1-S10.3<br>1-S10.4<br>1-S10.5<br>1-S1.19<br>1-S1.20<br>1-S4.0<br>1-S3.1<br>1-S2.0<br>1-S2.1 | 750<br>1500<br>1500<br>1500<br>1500<br>1500<br>1800<br>1500<br>1200<br>1200<br>1200<br>1200 | Manhole<br>Manhole<br>Manhole<br>Manhole<br>Manhole<br>Manhole<br>Manhole<br>Manhole            | Adoptab<br>Adoptab<br>Adoptab<br>Adoptab<br>Adoptab<br>Adoptab<br>Adoptab<br>Adoptab<br>Adoptab<br>Adoptab<br>Adoptab | ble 1-S10 ble 1-S10 ble 1-S10 ble 1-S10 ble 1-S10 ble 1-S10 ble 1-S1. | 0.1 1500<br>0.2 1500<br>0.3 1500<br>0.4 1500<br>0.5 1500<br>19 1800<br>20 1500<br>21 1500<br>5 1350<br>1 1200<br>1 1200<br>3 1350           | Manhole<br>Manhole<br>Manhole<br>Manhole<br>Manhole<br>Manhole<br>Manhole<br>Manhole | Adoptable |              |
|       | 8.001<br>8.002<br>8.003<br>8.004<br>8.005<br>1.019<br>1.020<br>4.000<br>3.000<br>2.000          | 1-S10.0<br>1-S10.1<br>1-S10.2<br>1-S10.3<br>1-S10.4<br>1-S10.5<br>1-S1.19<br>1-S1.20<br>1-S4.0<br>1-S3.1<br>1-S2.0           | 750<br>1500<br>1500<br>1500<br>1500<br>1500<br>1500<br>1200<br>12                           | Manhole<br>Manhole<br>Manhole<br>Manhole<br>Manhole<br>Manhole<br>Manhole<br>Manhole<br>Manhole | Adoptab<br>Adoptab<br>Adoptab<br>Adoptab<br>Adoptab<br>Adoptab<br>Adoptab<br>Adoptab<br>Adoptab<br>Adoptab            | ble 1-S10 ble 1-S10 ble 1-S10 ble 1-S10 ble 1-S10 ble 1-S10 ble 1-S1. | 0.1 1500<br>0.2 1500<br>0.3 1500<br>0.4 1500<br>0.5 1500<br>19 1800<br>20 1500<br>21 1500<br>5 1350<br>1 1200<br>1 1200<br>1 1200<br>1 1200 | Manhole      | Adoptable |              |



Network: Storm Network

DH

26/01/2021

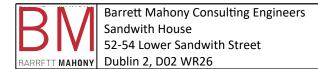
Page 8 Players Site South Circular Road

Site 3

#### Pipeline Schedule

| Link  | Length | Slope | Dia  | Link     | US CL  | US IL  | <b>US Depth</b> | DS CL  | DS IL  | <b>DS Depth</b> |
|-------|--------|-------|------|----------|--------|--------|-----------------|--------|--------|-----------------|
|       | (m)    | (1:X) | (mm) | Type     | (m)    | (m)    | (m)             | (m)    | (m)    | (m)             |
| 1.002 | 61.810 | 200.0 | 375  | Circular | 20.770 | 19.037 | 1.358           | 20.810 | 18.728 | 1.707           |
| 1.003 | 32.073 | 225.0 | 450  | Circular | 20.810 | 18.728 | 1.632           | 20.640 | 18.585 | 1.605           |
| 1.004 | 7.012  | 140.0 | 450  | Circular | 20.640 | 18.585 | 1.605           | 20.600 | 18.535 | 1.615           |
| 1.005 | 42.982 | 225.0 | 450  | Circular | 20.600 | 18.535 | 1.615           | 20.020 | 18.344 | 1.226           |
| 1.006 | 9.432  | 140.0 | 450  | Circular | 20.020 | 18.344 | 1.226           | 19.920 | 18.277 | 1.193           |
| 5.000 | 23.718 | 85.0  | 225  | Circular | 20.510 | 19.540 | 0.745           | 20.090 | 19.261 | 0.604           |
| 5.001 | 35.381 | 150.0 | 300  | Circular | 20.090 | 19.261 | 0.529           | 19.940 | 19.025 | 0.615           |
| 5.002 | 5.420  | 200.0 | 375  | Circular | 19.940 | 19.025 | 0.540           | 19.960 | 18.998 | 0.587           |
| 5.003 | 34.667 | 200.0 | 450  | Circular | 19.960 | 18.998 | 0.512           | 19.920 | 18.825 | 0.645           |
| 1.007 | 51.641 | 419.0 | 525  | Circular | 19.920 | 18.277 | 1.118           | 19.990 | 18.154 | 1.311           |
| 1.008 | 16.964 | 419.0 | 525  | Circular | 19.990 | 18.154 | 1.311           | 20.470 | 18.114 | 1.831           |
| 1.009 | 50.570 | 380.0 | 525  | Circular | 20.470 | 18.114 | 1.831           | 20.025 | 17.981 | 1.519           |

| Link  | US     | Dia  | Node    | MH        | DS      | Dia  | Node    | MH        |
|-------|--------|------|---------|-----------|---------|------|---------|-----------|
|       | Node   | (mm) | Type    | Type      | Node    | (mm) | Type    | Type      |
| 1.002 | 1-S1.2 | 1200 | Manhole | Adoptable | 1-S1.3  | 1350 | Manhole | Adoptable |
| 1.003 | 1-S1.3 | 1350 | Manhole | Adoptable | 1-S1.4  | 1350 | Manhole | Adoptable |
| 1.004 | 1-S1.4 | 1350 | Manhole | Adoptable | 1-S1.5  | 1350 | Manhole | Adoptable |
| 1.005 | 1-S1.5 | 1350 | Manhole | Adoptable | 1-S1.6  | 1350 | Manhole | Adoptable |
| 1.006 | 1-S1.6 | 1350 | Manhole | Adoptable | 1-S1.7  | 1500 | Manhole | Adoptable |
| 5.000 | 1-S5.0 | 1200 | Manhole | Adoptable | 1-S5.1  | 1200 | Manhole | Adoptable |
| 5.001 | 1-S5.1 | 1200 | Manhole | Adoptable | 1-S5.2  | 1200 | Manhole | Adoptable |
| 5.002 | 1-S5.2 | 1200 | Manhole | Adoptable | 1-S5.3  | 1200 | Manhole | Adoptable |
| 5.003 | 1-S5.3 | 1200 | Manhole | Adoptable | 1-S1.7  | 1500 | Manhole | Adoptable |
| 1.007 | 1-S1.7 | 1500 | Manhole | Adoptable | 1-S1.8  | 1500 | Manhole | Adoptable |
| 1.008 | 1-S1.8 | 1500 | Manhole | Adoptable | 1-S1.9  | 1500 | Manhole | Adoptable |
| 1.009 | 1-S1.9 | 1500 | Manhole | Adoptable | 1-S1.10 | 1200 | Manhole | Adoptable |



Network: Storm Network

DH

26/01/2021

Page 9 Players Site

South Circular Road

Site 3

#### **Simulation Settings**

| Rainfall Methodology | FSR               | Summer CV              | 1.000  | Additional Storage (m³/ha) | 20.0 |
|----------------------|-------------------|------------------------|--------|----------------------------|------|
| FSR Region           | England and Wales | Analysis Speed         | Normal | Check Discharge Rate(s)    | Х    |
| M5-60 (mm)           | 16.400            | Skip Steady State      | Х      | Check Discharge Volume     | Х    |
| Ratio-R              | 0.277             | Drain Down Time (mins) | 240    |                            |      |
|                      |                   |                        |        |                            |      |

#### **Storm Durations**

| 15 | 60  | 180 | 360 | 600 | 960  | 2160 | 4320 | 7200 | 10080 |
|----|-----|-----|-----|-----|------|------|------|------|-------|
| 30 | 120 | 240 | 480 | 720 | 1440 | 2880 | 5760 | 8640 |       |

| <b>Return Period</b> | <b>Climate Change</b> | <b>Additional Area</b> | <b>Additional Flow</b> | Return Period | <b>Climate Change</b> | <b>Additional Area</b> | <b>Additional Flow</b> |
|----------------------|-----------------------|------------------------|------------------------|---------------|-----------------------|------------------------|------------------------|
| (years)              | (CC %)                | (A %)                  | (Q %)                  | (years)       | (CC %)                | (A %)                  | (Q %)                  |
| 5                    | 20                    | 0                      | 0                      | 100           | 20                    | 0                      | 0                      |
| 30                   | 20                    | 0                      | 0                      |               |                       |                        |                        |

#### Node 1-S1.20 Online Hydro-Brake® Control

| Flap Valve               | Χ            | Objective               | (HE) Minimise upstream storage |
|--------------------------|--------------|-------------------------|--------------------------------|
| Replaces Downstream Link | $\checkmark$ | Sump Available          | $\checkmark$                   |
| Invert Level (m)         | 16.628       | Product Number          | CTL-SHE-0201-2230-1500-2230    |
| Design Depth (m)         | 1.500        | Min Outlet Diameter (m) | 0.225                          |
| Design Flow (I/s)        | 22.3         | Min Node Diameter (mm)  | 1500                           |

#### Node 1-S1.19 Depth/Area Storage Structure

| Base Inf Coefficient (m/hr) | 0.03600 | Safety Factor | 2.0  | Invert Level (m)          | 16.652 |
|-----------------------------|---------|---------------|------|---------------------------|--------|
| Side Inf Coefficient (m/hr) | 0.03600 | Porosity      | 1.00 | Time to half empty (mins) |        |

| Depth | Area   | Inf Area | Depth | Area   | Inf Area | Depth | Area | Inf Area |
|-------|--------|----------|-------|--------|----------|-------|------|----------|
| (m)   | (m²)   | (m²)     | (m)   | (m²)   | (m²)     | (m)   | (m²) | (m²)     |
| 0.000 | 1666.0 | 0.0      | 1.200 | 1666.0 | 0.0      | 1.201 | 0.0  | 0.0      |



Network: Storm Network

DH

26/01/2021

Page 10 Players Site

South Circular Road

Site 3

#### Node 1-S10.2 Link Surround Storage Structure

| Base Inf Coefficient (m/hr) | 0.03600 | Porosity                  | 0.40   | Link           | 8.001    |
|-----------------------------|---------|---------------------------|--------|----------------|----------|
| Side Inf Coefficient (m/hr) | 0.03600 | Invert Level (m)          | 17.875 | Surround Shape | (Trench) |
| Safety Factor               | 2.0     | Time to half empty (mins) | 4      | Diameter (mm)  | 500      |

#### Node 1-S8.1 Link Surround Storage Structure

| Base Inf Coefficient (m/hr) | 0.03600 | Porosity                  | 0.40   | Link           | 7.001    |
|-----------------------------|---------|---------------------------|--------|----------------|----------|
| Side Inf Coefficient (m/hr) | 0.03600 | Invert Level (m)          | 17.787 | Surround Shape | (Trench) |
| Safety Factor               | 2.0     | Time to half empty (mins) | 3      | Diameter (mm)  | 850      |

#### Node 1-S10.3 Link Surround Storage Structure

| Base Inf Coefficient (m/hr) | 0.03600 | Porosity                  | 0.40   | Link           | 8.002    |
|-----------------------------|---------|---------------------------|--------|----------------|----------|
| Side Inf Coefficient (m/hr) | 0.03600 | Invert Level (m)          | 17.662 | Surround Shape | (Trench) |
| Safety Factor               | 2.0     | Time to half empty (mins) | 5      | Diameter (mm)  | 500      |

#### Node 1-S10.4 Link Surround Storage Structure


| Base Inf Coefficient (m/hr) | 0.03600 | Porosity                  | 0.40   | Link           | 8.003    |
|-----------------------------|---------|---------------------------|--------|----------------|----------|
| Side Inf Coefficient (m/hr) | 0.03600 | Invert Level (m)          | 17.418 | Surround Shape | (Trench) |
| Safety Factor               | 2.0     | Time to half empty (mins) | 7      | Diameter (mm)  | 500      |

#### Node 1-S10.5 Link Surround Storage Structure

| Base Inf Coefficient (m/hr) | 0.03600 | Porosity                  | 0.40   | Link           | 8.004    |
|-----------------------------|---------|---------------------------|--------|----------------|----------|
| Side Inf Coefficient (m/hr) | 0.03600 | Invert Level (m)          | 17.092 | Surround Shape | (Trench) |
| Safety Factor               | 2.0     | Time to half empty (mins) |        | Diameter (mm)  | 500      |

#### Node 1-S1.19 Link Surround Storage Structure

| Base Inf Coefficient (m/hr) | 0.03600 | Porosity                  | 0.40   | Link           | 8.005    |
|-----------------------------|---------|---------------------------|--------|----------------|----------|
| Side Inf Coefficient (m/hr) | 0.03600 | Invert Level (m)          | 16.800 | Surround Shape | (Trench) |
| Safety Factor               | 2.0     | Time to half empty (mins) |        | Diameter (mm)  | 500      |



Network: Storm Network

DH

US

**Node Event** 

26/01/2021

Peak

Page 11 Players Site

Status

South Circular Road

Site 3

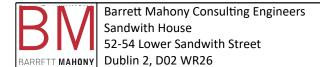
## Results for 5 year +20% CC Critical Storm Duration. Lowest mass balance: 99.82%

Level Depth Inflow

Node

Flood

|  |  |   |      | LCVCI  | P  | 11111044   |   |   |   |                       |
|--|--|---|------|--|--|--|---|---|---|-----------------------|
|  | Nod  | e (mi   | ins) | (m)  | (m)  | (I/s)  | Vol (m³)  | (m³)  |   |                       |
| 15 minute summ   | er 1-S1.1  | 0   | 13   | 18.454   | 0.473  | 244.9  | 0.5346  | 0.0000  | OK  |                       |
| 15 minute summ   | er 1-S1.1  | 1   | 13   | 18.320   | 0.430  | 239.3  | 0.6160  | 0.0000  | OK  |                       |
| 30 minute summ   | er 1-S1.1  | 2   | 20   | 18.151   | 0.448  | 253.6  | 1.3196  | 0.0000  | OK  |                       |
| 30 minute summ   | er 1-S1.1  | 3   | 20   | 18.006   | 0.434  | 260.3  | 0.9454  | 0.0000  | OK  |                       |
| 15 minute summ   | er DCC_S   | 51.0  | 10   | 18.514   | 0.139  | 51.2   | 0.5869  | 0.0000  | OK  |                       |
| 15 minute summ   | er DCC_S   | 51.1  | 10   | 18.353   | 0.147  | 66.3   | 0.3559  | 0.0000  | OK  |                       |
| 15 minute summ   | er DCC_S   | 51.2  | 10   | 18.041   | 0.289  | 190.4  | 1.7364  | 0.0000  | OK  |                       |
| 30 minute summ   | er 1-S1.1  | 4   | 19   | 17.964   | 0.488  | 485.1  | 3.5617  | 0.0000  | OK  |                       |
|  |  |   |      |  |  |  |   |   |   |                       |
| 15 minute summ   | er 1-S1.1  | 5   | 13   | 17.881   | 0.456  | 467.5  | 0.8786  | 0.0000  | OK  |                       |
| 15 minute summ   | er 1-S1.1  | 6   | 12   | 17.806   | 0.542  | 459.9  | 0.9576  | 0.0000  | OK  |                       |
| 15 minute summ   | er 1-S8.0  |   | 10   | 18.414   | 0.144  | 32.0   | 0.6073  | 0.0000  | OK  |                       |
| 15 minute summ   | er 1-S8.1  |   | 12   | 17.790   | 0.336  | 29.2   | 0.5945  | 0.0000  | SURCH   | ARGED                 |
|  |  |   |      |  |  |  |   |   |   |                       |
| 15 minute summ   | er 1-S1.1  | 7   | 12   | 17.764   | 0.631  | 506.3  | 1.4651  | 0.0000  | OK  |                       |
|  |  |   |      |  |  |  |   |   |   |                       |
|  |  |   |      |  |  |  |   |   |   |                       |
| Link Event   | US   | Link  |      | DS   | Outflo   |  |   | w/Cap   | Link  | Discharge             |
| Link Event<br>(Upstream Depth)   | US<br>Node   | Link  |      | DS<br>Node   | (I/s)  | (m   | n/s) ์  | •   | Link<br>Vol (m³)  | Discharge<br>Vol (m³) |
| (Upstream Depth)   |  | 1.010   |      |  | (I/s)<br>239   | (m<br>9.3 1  | n <b>/s)</b><br>291   |   |   | _                     |
| (Upstream Depth)<br>15 minute summer<br>15 minute summer   | <b>Node</b><br>1-S1.10<br>1-S1.11  | 1.010<br>1.011  |      | Node<br>1-S1.11<br>1-S1.12   | (I/s)<br>239<br>234  | ).3 1<br>l.1 1   | n/s)<br>291<br>236  | 1.054<br>0.908  | Vol (m³)<br>8.9964<br>12.5444   | _                     |
| (Upstream Depth)<br>15 minute summer<br>15 minute summer   | <b>Node</b><br>1-S1.10   | 1.010<br>1.011<br>1.012   |      | <b>Node</b> 1-S1.11  | (I/s)<br>239<br>234<br>255   | 0.3 1<br>1.1 1<br>5.3 1  | n <b>/s)</b><br>291   | 1.054   | Vol (m³)<br>8.9964  | _                     |
| (Upstream Depth) 15 minute summer 15 minute summer 30 minute summer  | Node<br>1-S1.10<br>1-S1.11<br>1-S1.12<br>1-S1.13   | 1.010<br>1.011<br>1.012<br>1.013  |      | Node<br>1-S1.11<br>1-S1.12   | (I/s)<br>239<br>234<br>255<br>266  | 0.3 1<br>1.1 1<br>5.3 1<br>5.9 1   | n/s)<br>291<br>236  | 1.054<br>0.908  | Vol (m³)<br>8.9964<br>12.5444   | _                     |
| (Upstream Depth) 15 minute summer 15 minute summer 30 minute summer 30 minute summer   | Node<br>1-S1.10<br>1-S1.11<br>1-S1.12<br>1-S1.13<br>DCC_S1.0   | 1.010<br>1.011<br>1.012<br>1.013<br>6.000   |      | Node<br>1-S1.11<br>1-S1.12<br>1-S1.13<br>1-S1.14<br>DCC_S1.1   | (I/s)<br>239<br>234<br>255<br>266<br>51  | (m<br>0.3 1<br>0.1 1<br>6.3 1<br>6.9 1<br>2 1  | n/s)<br>291<br>236<br>379<br>137  | 1.054<br>0.908<br>0.916   | Vol (m³)<br>8.9964<br>12.5444<br>7.6164   | _                     |
| (Upstream Depth) 15 minute summer 15 minute summer 30 minute summer 30 minute summer   | Node<br>1-S1.10<br>1-S1.11<br>1-S1.12<br>1-S1.13<br>DCC_S1.0<br>DCC_S1.1   | 1.010<br>1.011<br>1.012<br>1.013<br>6.000<br>6.001  |      | Node<br>1-S1.11<br>1-S1.12<br>1-S1.13<br>1-S1.14<br>DCC_S1.1<br>DCC_S1.2   | (I/s)<br>239<br>234<br>255<br>266<br>51  | (m<br>0.3 1<br>1.1 1<br>1.3 1<br>5.9 1<br>1.2 0  | n/s)<br>291<br>236<br>379<br>137<br>099   | 1.054<br>0.908<br>0.916<br>0.450<br>0.142<br>0.178  | Vol (m³)<br>8.9964<br>12.5444<br>7.6164<br>7.6447<br>1.4418<br>7.0043   | _                     |
| (Upstream Depth) 15 minute summer 15 minute summer 30 minute summer 30 minute summer   | Node<br>1-S1.10<br>1-S1.11<br>1-S1.12<br>1-S1.13<br>DCC_S1.0<br>DCC_S1.1<br>DCC_S1.2   | 1.010<br>1.011<br>1.012<br>1.013<br>6.000<br>6.001<br>6.002   |      | Node<br>1-S1.11<br>1-S1.12<br>1-S1.13<br>1-S1.14<br>DCC_S1.1<br>DCC_S1.2<br>1-S1.14  | (I/s)<br>239<br>234<br>255<br>266<br>51  | (m)<br>0.3 1<br>1.1 1<br>6.3 1<br>6.9 1<br>1.2 1<br>1.2 0<br>1.2 1   | n/s)<br>291<br>236<br>379<br>137<br>099<br>).758                                      | 1.054<br>0.908<br>0.916<br>0.450<br>0.142<br>0.178<br>0.508   | Vol (m³)<br>8.9964<br>12.5444<br>7.6164<br>7.6447<br>1.4418<br>7.0043<br>6.0024   | _                     |
| (Upstream Depth) 15 minute summer 15 minute summer 30 minute summer 30 minute summer 15 minute summer  | Node<br>1-S1.10<br>1-S1.11<br>1-S1.12<br>1-S1.13<br>DCC_S1.0<br>DCC_S1.1<br>DCC_S1.2<br>1-S1.14  | 1.010<br>1.011<br>1.012<br>1.013<br>6.000<br>6.001<br>6.002<br>1.014  |      | Node<br>1-S1.11<br>1-S1.12<br>1-S1.13<br>1-S1.14<br>DCC_S1.1<br>DCC_S1.2<br>1-S1.14<br>1-S1.15                                 | (I/s)<br>239<br>234<br>255<br>266<br>51<br>64<br>183<br>480                    | 0.3 1 1.1 1 5.3 1 5.9 1 1.2 1 1.2 0 3.2 1 0.0 1  | n/s)<br>291<br>236<br>379<br>137<br>099<br>0.758<br>263<br>437                        | 1.054<br>0.908<br>0.916<br>0.450<br>0.142<br>0.178<br>0.508<br>0.418  | Vol (m³)<br>8.9964<br>12.5444<br>7.6164<br>7.6447<br>1.4418<br>7.0043<br>6.0024<br>5.0620   | _                     |
| (Upstream Depth) 15 minute summer 15 minute summer 30 minute summer 15 minute summer 15 minute summer 15 minute summer 15 minute summer 30 minute summer   | Node<br>1-S1.10<br>1-S1.11<br>1-S1.12<br>1-S1.13<br>DCC_S1.0<br>DCC_S1.1<br>DCC_S1.1<br>1-S1.14<br>1-S1.14   | 1.010<br>1.011<br>1.012<br>1.013<br>6.000<br>6.001<br>6.002<br>1.014<br>7.000                                     |      | Node<br>1-S1.11<br>1-S1.12<br>1-S1.13<br>1-S1.14<br>DCC_S1.1<br>DCC_S1.2<br>1-S1.14<br>1-S1.15<br>1-S8.0                       | (I/s)<br>239<br>234<br>255<br>266<br>51<br>64<br>183<br>480                    | 0.3 1 1.1 1 5.3 1 5.9 1 1.2 1 1.2 0 1.2 1 1.2 0 1.0 1 0.0 0  | n/s)<br>291<br>236<br>379<br>137<br>099<br>).758                                      | 1.054<br>0.908<br>0.916<br>0.450<br>0.142<br>0.178<br>0.508<br>0.418<br>0.000                                     | Vol (m³)<br>8.9964<br>12.5444<br>7.6164<br>7.6447<br>1.4418<br>7.0043<br>6.0024<br>5.0620<br>0.0000                                 | _                     |
| (Upstream Depth) 15 minute summer 15 minute summer 30 minute summer 15 minute summer 15 minute summer 15 minute summer 15 minute summer 30 minute summer 30 minute summer  | Node<br>1-S1.10<br>1-S1.11<br>1-S1.12<br>1-S1.13<br>DCC_S1.0<br>DCC_S1.1<br>DCC_S1.2<br>1-S1.14<br>1-S1.14<br>1-S1.15                                | 1.010<br>1.011<br>1.012<br>1.013<br>6.000<br>6.001<br>6.002<br>1.014<br>7.000<br>1.015                            |      | Node<br>1-S1.11<br>1-S1.12<br>1-S1.13<br>1-S1.14<br>DCC_S1.1<br>DCC_S1.2<br>1-S1.14<br>1-S1.15                                 | (I/s)<br>239<br>234<br>255<br>266<br>51<br>64<br>183<br>480                    | (m) 0.3 1 1.1 1 1.3 1 1.6.9 1 1.2 1 1.2 0 1.2 1 1.0 0  | n/s)<br>291<br>236<br>379<br>137<br>099<br>0.758<br>263<br>437<br>0.000               | 1.054<br>0.908<br>0.916<br>0.450<br>0.142<br>0.178<br>0.508<br>0.418<br>0.000<br>0.401                            | Vol (m³)<br>8.9964<br>12.5444<br>7.6164<br>7.6447<br>1.4418<br>7.0043<br>6.0024<br>5.0620   | _                     |
| (Upstream Depth) 15 minute summer 15 minute summer 30 minute summer 15 minute summer 15 minute summer 15 minute summer 15 minute summer 30 minute summer 30 minute summer  | Node<br>1-S1.10<br>1-S1.11<br>1-S1.12<br>1-S1.13<br>DCC_S1.0<br>DCC_S1.1<br>DCC_S1.1<br>1-S1.14<br>1-S1.14   | 1.010<br>1.011<br>1.012<br>1.013<br>6.000<br>6.001<br>6.002<br>1.014<br>7.000                                     |      | Node<br>1-S1.11<br>1-S1.12<br>1-S1.13<br>1-S1.14<br>DCC_S1.1<br>DCC_S1.2<br>1-S1.14<br>1-S1.15<br>1-S8.0                       | (I/s)<br>239<br>234<br>255<br>266<br>51<br>64<br>183<br>480                    | (m) 0.3 1 1.1 1 1.3 1 1.6.9 1 1.2 1 1.2 0 1.2 1 1.0 0  | n/s)<br>291<br>236<br>379<br>137<br>099<br>0.758<br>263<br>437                        | 1.054<br>0.908<br>0.916<br>0.450<br>0.142<br>0.178<br>0.508<br>0.418<br>0.000<br>0.401                            | Vol (m³)<br>8.9964<br>12.5444<br>7.6164<br>7.6447<br>1.4418<br>7.0043<br>6.0024<br>5.0620<br>0.0000                                 | _                     |
| (Upstream Depth) 15 minute summer 15 minute summer 30 minute summer 15 minute summer 15 minute summer 15 minute summer 30 minute summer 30 minute summer 30 minute summer  | Node<br>1-S1.10<br>1-S1.11<br>1-S1.12<br>1-S1.13<br>DCC_S1.0<br>DCC_S1.1<br>DCC_S1.2<br>1-S1.14<br>1-S1.14<br>1-S1.15                                | 1.010<br>1.011<br>1.012<br>1.013<br>6.000<br>6.001<br>6.002<br>1.014<br>7.000<br>1.015                            |      | Node<br>1-S1.11<br>1-S1.12<br>1-S1.13<br>1-S1.14<br>DCC_S1.1<br>DCC_S1.2<br>1-S1.14<br>1-S1.15<br>1-S8.0<br>1-S1.16            | (I/s)<br>239<br>234<br>255<br>266<br>51<br>64<br>183<br>480<br>0<br>459<br>481 | (m) 0.3 1 1.1 1 1.3 1 1.2 1 1.2 0 1.2 1 1.2 0 1.2 1 1.2 0 1.2 1 1.2 1 1.2 1 1.2 1 1.2 1 1.2 1 1.3 1 1.4 1 1.5 1 1. | n/s)<br>291<br>236<br>379<br>137<br>099<br>0.758<br>263<br>437<br>0.000               | 1.054<br>0.908<br>0.916<br>0.450<br>0.142<br>0.178<br>0.508<br>0.418<br>0.000<br>0.401                            | Vol (m³)<br>8.9964<br>12.5444<br>7.6164<br>7.6447<br>1.4418<br>7.0043<br>6.0024<br>5.0620<br>0.0000<br>17.3463                      | _                     |
| (Upstream Depth) 15 minute summer 15 minute summer 30 minute summer 15 minute summer 15 minute summer 15 minute summer 30 minute summer 30 minute summer 30 minute summer 15 minute summer 15 minute summer                  | Node<br>1-S1.10<br>1-S1.11<br>1-S1.12<br>1-S1.13<br>DCC_S1.0<br>DCC_S1.1<br>DCC_S1.2<br>1-S1.14<br>1-S1.14<br>1-S1.15<br>1-S1.16                     | 1.010<br>1.011<br>1.012<br>1.013<br>6.000<br>6.001<br>6.002<br>1.014<br>7.000<br>1.015<br>1.016                   |      | Node<br>1-S1.11<br>1-S1.12<br>1-S1.13<br>1-S1.14<br>DCC_S1.1<br>DCC_S1.2<br>1-S1.14<br>1-S1.15<br>1-S8.0<br>1-S1.16<br>1-S1.17 | (I/s) 239 234 255 266 51 64 183 480 0 459 481                                  | (m) 0.3 1 1.1 1 1.3 1 1.2 1 1.2 0 1.2 1 1.2 0 1.2 1 1.2 1 1.2 0 1.2 1  | n/s)<br>291<br>236<br>379<br>137<br>099<br>).758<br>263<br>437<br>).000<br>457        | 1.054<br>0.908<br>0.916<br>0.450<br>0.142<br>0.178<br>0.508<br>0.418<br>0.000<br>0.401<br>0.420                   | Vol (m³)<br>8.9964<br>12.5444<br>7.6164<br>7.6447<br>1.4418<br>7.0043<br>6.0024<br>5.0620<br>0.0000<br>17.3463<br>17.1725           | _                     |
| (Upstream Depth) 15 minute summer 15 minute summer 30 minute summer 15 minute summer 15 minute summer 15 minute summer 30 minute summer 30 minute summer 30 minute summer 15 minute summer 15 minute summer 15 minute summer | Node<br>1-S1.10<br>1-S1.11<br>1-S1.12<br>1-S1.13<br>DCC_S1.0<br>DCC_S1.1<br>DCC_S1.2<br>1-S1.14<br>1-S1.14<br>1-S1.15<br>1-S1.16<br>1-S8.0           | 1.010<br>1.011<br>1.012<br>1.013<br>6.000<br>6.001<br>6.002<br>1.014<br>7.000<br>1.015<br>1.016<br>7.001          | on   | Node<br>1-S1.11<br>1-S1.12<br>1-S1.13<br>1-S1.14<br>DCC_S1.2<br>1-S1.14<br>1-S1.15<br>1-S8.0<br>1-S1.16<br>1-S1.17<br>1-S8.1   | (I/s) 239 234 255 266 51 64 183 480 0 459 481 29                               | (m) 0.3 1 1.1 1 1.3 1 1.2 1 1.2 0 1.2 1 1.2 0 1.2 1 1.2 1 1.2 0 1.2 1  | n/s)<br>291<br>236<br>379<br>137<br>099<br>0.758<br>263<br>437<br>0.000<br>457<br>374 | 1.054<br>0.908<br>0.916<br>0.450<br>0.142<br>0.178<br>0.508<br>0.418<br>0.000<br>0.401<br>0.420<br>0.735          | Vol (m³)<br>8.9964<br>12.5444<br>7.6164<br>7.6447<br>1.4418<br>7.0043<br>6.0024<br>5.0620<br>0.0000<br>17.3463<br>17.1725<br>2.1802 | _                     |
| (Upstream Depth) 15 minute summer 15 minute summer 30 minute summer 15 minute summer 15 minute summer 15 minute summer 30 minute summer 30 minute summer 30 minute summer 15 minute summer 15 minute summer 15 minute summer | Node<br>1-S1.10<br>1-S1.11<br>1-S1.12<br>1-S1.13<br>DCC_S1.0<br>DCC_S1.1<br>DCC_S1.2<br>1-S1.14<br>1-S1.14<br>1-S1.15<br>1-S1.16<br>1-S8.0<br>1-S8.1 | 1.010<br>1.011<br>1.012<br>1.013<br>6.000<br>6.001<br>6.002<br>1.014<br>7.000<br>1.015<br>1.016<br>7.001<br>7.002 | on   | Node<br>1-S1.11<br>1-S1.12<br>1-S1.13<br>1-S1.14<br>DCC_S1.2<br>1-S1.14<br>1-S1.15<br>1-S8.0<br>1-S1.16<br>1-S1.17<br>1-S8.1   | (I/s) 239 234 255 266 51 64 183 480 0 459 481 29                               | (m) 0.3 1 1.1 1 6.3 1 6.9 1 1.2 1 1.2 0 1.2 1 1.2 0 1.2 1 1.2 1 1.2 0 1.2 1 1. | n/s)<br>291<br>236<br>379<br>137<br>099<br>0.758<br>263<br>437<br>0.000<br>457<br>374 | 1.054<br>0.908<br>0.916<br>0.450<br>0.142<br>0.178<br>0.508<br>0.418<br>0.000<br>0.401<br>0.420<br>0.735<br>0.592 | Vol (m³)<br>8.9964<br>12.5444<br>7.6164<br>7.6447<br>1.4418<br>7.0043<br>6.0024<br>5.0620<br>0.0000<br>17.3463<br>17.1725<br>2.1802 | _                     |



Network: Storm Network

DH

26/01/2021

Page 12 Players Site

South Circular Road

1156.1

Site 3

## Results for 5 year +20% CC Critical Storm Duration. Lowest mass balance: 99.82%


| Node Event                        | US<br>Noc              |              | Level<br>(m)          | Depth<br>(m) | Inflow<br>(I/s)   | Node<br>Vol (m³) | Flood<br>(m³) | Sta                 | tus        |
|-----------------------------------|------------------------|--------------|-----------------------|--------------|-------------------|------------------|---------------|---------------------|------------|
| 15 minute summe                   |                        | • •          | 17.705                | 0.739        | 572.3             |                  |               | ОК                  |            |
| 15 minute summe                   |                        |              | 18.425                | 0.075        | 10.2              |                  |               |                     |            |
| 15 minute summe                   | -                      |              | 18.225                | 0.114        | 21.3              |                  |               |                     |            |
| 15 minute summe                   |                        |              | 18.015                | 0.140        | 29.4              |                  |               |                     |            |
|                                   |                        |              |                       |              |                   |                  |               |                     |            |
| 15 minute summe                   | er 1-S1                | 0.3 11       | 17.821                | 0.159        | 34.5              | 0.5690           | 0.0000        | ) OK                |            |
|                                   |                        |              |                       |              |                   |                  |               |                     |            |
| 15 minute summe                   | er 1-S1                | 0.4 11       | 17.600                | 0.182        | 42.9              | 0.7488           | 0.0000        | ) OK                |            |
| 15 minute summe                   | er 1-S1                | 0.5 12       | 17.309                | 0.217        | 50.2              | 0.9807           | 0.0000        | ) OK                |            |
| 13 illillate saillilla            | 1-31                   | 0.5 12       | 17.309                | 0.217        | 30.2              | 0.3607           | 0.0000        | ) OK                |            |
| 960 minute summ                   | ner 1-S1               | .19 660      | 17.183                | 0.531        | 104.8             | 888.0193         | 0.0000        | SURCH/              | ARGED      |
|                                   |                        |              |                       |              |                   |                  |               |                     |            |
|                                   |                        |              |                       |              |                   |                  |               |                     |            |
| 960 minute summ                   | ner 1-S1               | .20 660      | 17.162                | 0.534        | 22.3              | 1.2205           | 0.0000        | SURCH/              | ARGED      |
| Cali Farana                       | 116                    | 121.         | DC                    | 04           | V                 | alastus els      |               | 12                  | Disabassa. |
| Link Event                        | US<br>Nada             | Link         | DS<br>Node            | Outf         |                   | =                | w/Cap         | Link                | Discharge  |
| (Upstream Depth) 15 minute summer | <b>Node</b><br>1-S1.18 | 1.018        | <b>Node</b><br>1-S1.1 | ٠,           | <b>s)</b><br>53.0 | (m/s)<br>3.162   | 0.569         | Vol (m³)<br>26.6276 | Vol (m³)   |
| 15 minute summer                  | 1-S1.16<br>1-S10.0     | 8.000        | 1-31.1<br>1-S10.      |              | 10.2              | 0.649            | 0.243         | 0.5822              |            |
| 15 minute summer                  | 1-S10.0<br>1-S10.1     | 8.001        | 1-S10.                |              | 21.0              | 0.049            | 0.502         | 0.3822              |            |
| 15 minute summer                  | 1-S10.1<br>1-S10.2     | 8.002        | 1-S10.                |              | 28.4              | 1.015            | 0.681         | 0.9194              |            |
| 15 minute summer                  | 1-S10.2                | Infiltration | 1 310.                | .5 2         | 0.1               | 1.015            | 0.001         | 0.5154              |            |
| 15 minute summer                  | 1-S10.3                | 8.003        | 1-S10.                | 4            | 34.2              | 1.058            | 0.817         | 1.2098              |            |
| 15 minute summer                  | 1-S10.3                | Infiltration | 1 010.                |              | 0.1               | 1.000            | 0.017         | 1.2030              |            |
| 15 minute summer                  | 1-S10.4                | 8.004        | 1-S10.                | .5 4         | 40.8              | 1.120            | 0.971         | 1.8265              |            |
| 15 minute summer                  | 1-S10.4                | Infiltration |                       |              | 0.1               |                  |               |                     |            |
| 15 minute summer                  | 1-S10.5                | 8.005        | 1-S1.1                | .9           | 14.6              | 1.226            | 1.053         | 1.5908              |            |
| 15 minute summer                  | 1-S10.5                | Infiltration |                       |              | 0.1               |                  |               |                     |            |
| 960 minute summer                 | 1-S1.19                | 1.019        | 1-S1.2                | .0 2         | 22.2              | 0.559            | 0.746         | 0.2828              |            |
| 960 minute summer                 | 1-S1.19                | Infiltration |                       |              | 0.0               |                  |               |                     |            |

0.2

22.3

960 minute summer 1-S1.19 Infiltration

960 minute summer 1-S1.20 Hydro-Brake® 1-S1.21



Network: Storm Network

DH

26/01/2021


Page 13 Players Site

South Circular Road

Site 3

## Results for 5 year +20% CC Critical Storm Duration. Lowest mass balance: 99.82%

| Node Event       | US<br>Node | Peak<br>(mins) | Level<br>(m) | Depth<br>(m) | Inflow<br>(I/s) | Node<br>Vol (m³) | Flood<br>(m³) | Status      |
|------------------|------------|----------------|--------------|--------------|-----------------|------------------|---------------|-------------|
| 15 minute summer | 1-S1.21    | 1              | 16.519       | 0.000        | 18.7            | 0.0000           | 0.0000        | OK          |
| 15 minute summer | 1-S4.0     | 11             | 19.067       | 0.437        | 50.9            | 1.2698           | 0.0000        | SURCHARGED  |
| 15 minute summer | 1-S3.1     | 10             | 19.692       | 0.122        | 27.6            | 0.3072           | 0.0000        | OK          |
| 15 minute summer | 1-S2.0     | 10             | 19.626       | 0.066        | 9.9             | 0.1000           | 0.0000        | OK          |
| 15 minute summer | 1-S2.1     | 10             | 19.487       | 0.197        | 43.0            | 0.2722           | 0.0000        | OK          |
| 15 minute summer | 1-S1.0     | 10             | 20.402       | 0.082        | 21.8            | 0.1828           | 0.0000        | OK          |
| 15 minute summer | 1-S1.1     | 10             | 19.302       | 0.141        | 39.0            | 0.2537           | 0.0000        | OK          |
| 15 minute summer | 1-S1.2     | 10             | 19.190       | 0.153        | 52.0            | 0.2546           | 0.0000        | OK          |
| 15 minute summer | 1-S1.3     | 11             | 19.038       | 0.310        | 141.9           | 0.9494           | 0.0000        | OK          |
| 15 minute summer | 1-S1.4     | 11             | 19.024       | 0.439        | 135.9           | 0.6588           | 0.0000        | OK          |
| 15 minute summer | 1-S1.5     | 11             | 19.002       | 0.467        | 193.6           | 0.9618           | 0.0000        | SURCHARGED  |
| 15 minute summer | 1-S1.6     | 11             | 18.844       | 0.500        | 191.6           | 0.8941           | 0.0000        | SURCHARGED  |
| 15 minute summer | 1-S5.0     | 10             | 19.617       | 0.077        | 14.5            | 0.1671           | 0.0000        | OK          |
| 15 minute summer | 1-S5.1     | 10             | 19.375       | 0.114        | 28.5            | 0.2612           | 0.0000        | OK          |
| Link Event       | US         | Link           | DS (         | Outflow      | Velocity        | Flow/Ca          | p Linl        | k Discharge |
| (Upstream Depth) | Node       |                | Node         | (I/s)        | (m/s)           | ,                | Vol (r        | _           |
|                  |            |                |              |              | , , ,           |                  | •             | , , ,       |
| 45               | 4.64.6     | 4.000          | 4.64.5       | 47.0         | 4 000           | 0.00             |               | 10          |
| 15 minute summer | 1-S4.0     | 4.000          | 1-S1.5       | 47.8         | 1.202           | 0.82             |               |             |
| 15 minute summer | 1-S3.1     | 3.000          | 1-S2.1       | 27.6         | 1.337           | 0.48             |               |             |
| 15 minute summer | 1-S2.0     |                | 1-S2.1       | 9.9          | 0.451           | 0.19             |               |             |
| 15 minute summer | 1-S2.1     |                | 1-S1.3       | 41.6         | 1.203           | 0.98             |               |             |
| 15 minute summer | 1-S1.0     |                | 1-S1.1       | 21.8         | 1.126           | 0.28             | -             | -           |
| 15 minute summer | 1-S1.1     |                | 1-S1.2       | 38.6         | 1.403           | 0.51             |               |             |
| 15 minute summer | 1-S1.2     |                | 1-S1.3       | 50.9         | 0.743           | 0.36             |               | _           |
| 15 minute summer | 1-S1.3     |                | 1-S1.4       | 133.9        | 1.112           | 0.62             |               |             |
| 15 minute summer | 1-S1.4     |                | 1-S1.5       | 126.9        | 0.924           | 0.46             |               |             |
| 15 minute summer | 1-S1.5     |                | 1-S1.6       | 182.9        | 1.235           | 0.85             |               |             |
| 15 minute summer | 1-S1.6     |                | 1-S1.7       | 180.3        | 1.138           | 0.66             |               |             |
| 15 minute summer | 1-S5.0     | 5.000          | 1-S5.1       | 14.5         | 0.902           | 0.25             |               |             |
| 15 minute summer | 1-S5.1     | 5.001          | 1-S5.2       | 28.4         | 0.895           | 0.31             | 4 1.12        | 5/          |



Network: Storm Network

DH

26/01/2021


Page 14 Players Site South Circular Road

Site 3

## Results for 5 year +20% CC Critical Storm Duration. Lowest mass balance: 99.82%

| Node Event       | US     | Peak   | Level  | Depth | Inflow | Node     | Flood  | Status |
|------------------|--------|--------|--------|-------|--------|----------|--------|--------|
|                  | Node   | (mins) | (m)    | (m)   | (I/s)  | Vol (m³) | (m³)   |        |
| 15 minute summer | 1-S5.2 | 10     | 19.188 | 0.163 | 38.6   | 0.3088   | 0.0000 | OK     |
| 15 minute summer | 1-S5.3 | 10     | 19.156 | 0.158 | 56.9   | 0.3915   | 0.0000 | OK     |
| 15 minute summer | 1-S1.7 | 11     | 18.781 | 0.504 | 247.4  | 1.1967   | 0.0000 | OK     |
| 15 minute summer | 1-S1.8 | 12     | 18.656 | 0.502 | 249.8  | 1.0725   | 0.0000 | OK     |
| 15 minute summer | 1-S1.9 | 12     | 18.588 | 0.474 | 252.5  | 0.9612   | 0.0000 | OK     |

| Link Event       | US     | Link  | DS      | Outflow | Velocity | Flow/Cap | Link     | Discharge |
|------------------|--------|-------|---------|---------|----------|----------|----------|-----------|
| (Upstream Depth) | Node   |       | Node    | (I/s)   | (m/s)    |          | Vol (m³) | Vol (m³)  |
| 15 minute summer | 1-S5.2 | 5.002 | 1-S5.3  | 38.0    | 0.847    | 0.270    | 0.2435   |           |
| 15 minute summer | 1-S5.3 | 5.003 | 1-S1.7  | 55.3    | 1.178    | 0.243    | 1.6467   |           |
| 15 minute summer | 1-S1.7 | 1.007 | 1-S1.8  | 241.6   | 1.185    | 1.026    | 10.9509  |           |
| 15 minute summer | 1-S1.8 | 1.008 | 1-S1.9  | 245.0   | 1.192    | 1.040    | 3.5429   |           |
| 15 minute summer | 1-S1.9 | 1.009 | 1-S1.10 | 244.9   | 1.249    | 0.990    | 10.3639  |           |



Network: Storm Network

DH

US

**Node Event** 

15 minute summer 1-S8.1

15 minute summer 1-S1.17

26/01/2021

Peak

Page 15 Players Site

Status

South Circular Road

Site 3

#### Results for 30 year +20% CC Critical Storm Duration. Lowest mass balance: 99.82%

Level

Depth Inflow

Node

Flood

| =                |            |         |    |          |        |        |           |          |          |           |
|------------------|------------|---------|----|----------|--------|--------|-----------|----------|----------|-----------|
|                  | Nod        | le (min | s) | (m)      | (m)    | (I/s)  | Vol (m³   | ) (m³)   |          |           |
| 30 minute sumn   | ner 1-S1.1 | .0 1    | 19 | 18.819   | 0.838  | 274.7  | 0.947     | 9 0.0000 | SURCH    | ARGED     |
| 15 minute sumn   | ner 1-S1.1 | .1 1    | 11 | 18.630   | 0.740  | 271.5  | 1.0590    | 0.0000   | SURCH    | ARGED     |
| 15 minute sumn   | ner 1-S1.1 | 2 1     | 11 | 18.422   | 0.719  | 315.7  | 2.1180    | 0.0000   | SURCH    | ARGED     |
| 15 minute sumn   | ner 1-S1.1 | 3 1     | 11 | 18.173   | 0.601  | 338.1  | 1.309     | 5 0.0000 | ) OK     |           |
| 15 minute sumn   | ner DCC_S  | 51.0    | 10 | 18.544   | 0.169  | 73.5   | 0.716     | 3 0.0000 | ) OK     |           |
| 15 minute sumn   |            |         | 10 | 18.384   | 0.178  | 95.1   | 0.431     | 3 0.0000 | ) OK     |           |
| 30 minute sumn   | ner DCC_S  | 51.2    | 19 | 18.183   | 0.431  | 250.8  | 2.5859    | 9 0.0000 | ) OK     |           |
| 15 minute sumn   | ner 1-S1.1 | 4 1     | 12 | 18.133   | 0.657  | 732.1  | 4.799     | 9 0.0000 | ) OK     |           |
|                  |            |         |    |          |        |        |           |          |          |           |
| 15 minute sumn   |            |         | 12 | 18.093   | 0.668  | 705.1  |           |          |          |           |
| 15 minute sumn   |            |         | 12 | 18.022   | 0.758  | 653.4  |           |          |          |           |
| 15 minute sumn   |            |         | 11 | 18.469   | 0.199  | 46.0   |           |          |          |           |
| 15 minute sumn   | ner 1-S8.1 | . 1     | 12 | 18.023   | 0.569  | 40.8   | 2.299     | 0.0000   | SURCH    | ARGED     |
| 15 minute sumn   | ner 1-S1 1 | 7 1     | 12 | 17.950   | 0.817  | 722.9  | 1.897     | 4 0.0000 | ) OK     |           |
| 15 mmate 3amm    | 101.1      | ., -    |    | 17.550   | 0.017  | , 22.3 | 1.037     | 0.0000   | , ok     |           |
| Link Event       | US         | Link    |    | DS       | Outflo | w Ve   | locity Fl | ow/Cap   | Link     | Discharge |
| (Upstream Depth) | Node       |         |    | Node     | (I/s)  | (1     | m/s)      |          | Vol (m³) | Vol (m³)  |
| 30 minute summer | 1-S1.10    | 1.010   |    | 1-S1.11  | 276    | .2     | 1.297     | 1.216    | 9.9481   |           |
| 15 minute summer | 1-S1.11    | 1.011   |    | 1-S1.12  | 274    | .7     | 1.272     | 1.065    | 14.1026  |           |
| 15 minute summer | 1-S1.12    | 1.012   |    | 1-S1.13  | 321    | .9     | 1.490     | 1.155    | 8.5018   |           |
| 15 minute summer | 1-S1.13    | 1.013   |    | 1-S1.14  | 333    | .7     | 1.241     | 0.562    | 10.3082  |           |
| 15 minute summer | DCC_S1.0   | 6.000   |    | DCC_S1.1 | 73     | .5     | 1.197     | 0.204    | 1.8929   |           |
| 15 minute summer | DCC_S1.1   | 6.001   |    | DCC_S1.2 | 93     | .1     | 0.786     | 0.258    | 9.9342   |           |
| 30 minute summer | DCC_S1.2   | 6.002   |    | 1-S1.14  |        |        | 1.178     | 0.619    | 8.0901   |           |
| 15 minute summer | 1-S1.14    | 1.014   |    | 1-S1.15  |        |        | 1.534     | 0.610    | 7.5867   |           |
| 15 minute summer | 1-S1.14    | 7.000   |    | 1-S8.0   |        |        | 0.000     | 0.000    | 0.0000   |           |
| 15 minute summer | 1-S1.15    | 1.015   |    | 1-S1.16  |        |        | 1.541     | 0.570    | 26.0235  |           |
| 15 minute summer | 1-S1.16    | 1.016   |    | 1-S1.17  |        |        | 1.475     | 0.583    | 23.0862  |           |
| 15 minute summer | 1-S8.0     | 7.001   |    | 1-S8.1   | 40     | 8      | 1.172     | 1.027    | 2.8430   |           |
|                  |            |         |    |          |        |        |           |          |          |           |
| 15 minute summer | 1-58.1     | 7.002   |    | 1-S1.17  |        |        | 1.236     | 1.053    | 0.3201   |           |

1-S1.18

0.3

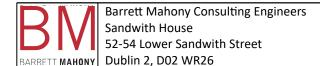
1.619

0.684 30.8249

784.9

Infiltration

1.017



Network: Storm Network

DH

26/01/2021


Page 16 Players Site

South Circular Road

Site 3

## Results for 30 year +20% CC Critical Storm Duration. Lowest mass balance: 99.82%

| Node Event  | U:<br>No:   |   | Level<br>(m)   | Depth<br>(m)                          | Inflow<br>(I/s)   | Node<br>Vol (m³)                                   | Flood<br>(m³)                                      | Sta  | tus       |
|---|---|---|--|---------------------------------------|---|--|--|--|-----------|
| 15 minute summe   |   | ·   | 17.876   | 0.910                                 | 795.7   | 2.5835   | 0.0000   | SURCH  | ARGED     |
| 15 minute summe   | er 1-S1   | 0.0 10  | 18.441   | 0.091                                 | 14.6  | 0.1109   | 0.0000   | OK   |           |
| 15 minute summe   | er 1-S1   | 0.1 10  | 18.254   | 0.143                                 | 30.5  | 0.3207   | 0.0000   | OK   |           |
| 15 minute summe   | er 1-S1   | 0.2 12  | 18.071   | 0.196                                 | 42.4  | 0.7823   | 0.0000   | OK   |           |
| 15 minute summe   | er 1-S1   | 0.3 12  | 17.960   | 0.298                                 | 49.0  | 1.5172   | 0.0000   | SURCH  | ARGED     |
| 30 minute summe   | er 1-S1   | 0.4 20  | 17.766   | 0.348                                 | 52.8  | 2.0864   | 0.0000   | SURCH  | ARGED     |
| 960 minute summ   | ner 1-S1  | 0.5 735   | 17.480   | 0.388                                 | 10.3  | 2.6865   | 0.0000   | SURCH  | ARGED     |
| 960 minute sumn   | ner 1-S1  | .19 735   | 17.480   | 0.828                                 | 150.3   | 1386.0390  | 0.0000   | SURCH  | ARGED     |
| 960 minute sumn   | ner 1-S1  | .20 735   | 17.462   | 0.834                                 | 22.4  | 1.9050   | 0.0000   | SURCH  | ARGED     |
| Link Event  | US  | Link  | DS   | Out                                   | flow V  | elocity Flo  | w/Cap  | Link   | Discharge |
| (Upstream Depth)  | Node  |   | Nod  | le (I,                                | /s)   | (m/s)  | •  | Vol (m³)   | Vol (m³)  |
| 15 minute summer  | 1-S1.18   | 1.018   | 1-S1.  | 10 0                                  | 20 5  |  |  |  |           |
| 1 F minute summer   |   |   | 1 51.  | 19 9                                  | 28.5  | 3.466  | 0.809  | 30.3209  |           |
| 15 minute summer  | 1-S10.0   | 8.000   | 1-S10  |                                       | 14.6  | 3.466<br>0.706                                     | 0.809<br>0.349                                     | 30.3209<br>0.7645  |           |
| 15 minute summer  | 1-S10.0<br>1-S10.1  |   |  | 0.1                                   |   |  |  |  |           |
|   | 1-S10.1<br>1-S10.2  | 8.000<br>8.001<br>8.002   | 1-S10  | ).1<br>).2                            | 14.6<br>30.3<br>38.6  | 0.706  | 0.349  | 0.7645   |           |
| 15 minute summer  | 1-S10.1<br>1-S10.2<br>1-S10.2   | 8.000<br>8.001<br>8.002<br>Infiltration   | 1-S10<br>1-S10   | 0.1<br>0.2<br>0.3                     | 14.6<br>30.3<br>38.6<br>0.1   | 0.706<br>0.987                                     | 0.349<br>0.725                                     | 0.7645<br>1.1056   |           |
| 15 minute summer<br>15 minute summer<br>15 minute summer<br>15 minute summer  | 1-S10.1<br>1-S10.2<br>1-S10.2<br>1-S10.3  | 8.000<br>8.001<br>8.002<br>Infiltration<br>8.003  | 1-S10<br>1-S10   | 0.1<br>0.2<br>0.3                     | 14.6<br>30.3<br>38.6<br>0.1<br>41.6   | 0.706<br>0.987                                     | 0.349<br>0.725                                     | 0.7645<br>1.1056   |           |
| 15 minute summer<br>15 minute summer<br>15 minute summer<br>15 minute summer<br>15 minute summer  | 1-S10.1<br>1-S10.2<br>1-S10.2<br>1-S10.3<br>1-S10.3   | 8.000<br>8.001<br>8.002<br>Infiltration<br>8.003<br>Infiltration  | 1-S10<br>1-S10<br>1-S10                                  | ).1<br>).2<br>).3<br>).4              | 14.6<br>30.3<br>38.6<br>0.1<br>41.6<br>0.1  | 0.706<br>0.987<br>1.073                            | 0.349<br>0.725<br>0.926<br>0.996                   | 0.7645<br>1.1056<br>1.2578<br>1.4921                     |           |
| 15 minute summer<br>15 minute summer<br>15 minute summer<br>15 minute summer<br>15 minute summer<br>30 minute summer  | 1-S10.1<br>1-S10.2<br>1-S10.2<br>1-S10.3<br>1-S10.3<br>1-S10.4                                  | 8.000<br>8.001<br>8.002<br>Infiltration<br>8.003<br>Infiltration<br>8.004   | 1-S10<br>1-S10<br>1-S10                                  | ).1<br>).2<br>).3<br>).4              | 14.6<br>30.3<br>38.6<br>0.1<br>41.6<br>0.1<br>43.1                                      | 0.706<br>0.987<br>1.073                            | 0.349<br>0.725<br>0.926                            | 0.7645<br>1.1056<br>1.2578                               |           |
| 15 minute summer<br>15 minute summer<br>15 minute summer<br>15 minute summer<br>15 minute summer<br>30 minute summer  | 1-S10.1<br>1-S10.2<br>1-S10.2<br>1-S10.3<br>1-S10.3<br>1-S10.4<br>1-S10.4                       | 8.000<br>8.001<br>8.002<br>Infiltration<br>8.003<br>Infiltration<br>8.004<br>Infiltration   | 1-S10<br>1-S10<br>1-S10<br>1-S10                         | 0.1<br>0.2<br>0.3<br>0.4<br>0.5       | 14.6<br>30.3<br>38.6<br>0.1<br>41.6<br>0.1<br>43.1<br>0.2                               | 0.706<br>0.987<br>1.073<br>1.065<br>1.094          | 0.349<br>0.725<br>0.926<br>0.996<br>1.027          | 0.7645<br>1.1056<br>1.2578<br>1.4921<br>1.9773           |           |
| 15 minute summer<br>15 minute summer<br>15 minute summer<br>15 minute summer<br>30 minute summer<br>30 minute summer<br>960 minute summer   | 1-S10.1<br>1-S10.2<br>1-S10.2<br>1-S10.3<br>1-S10.4<br>1-S10.4<br>1-S10.5                       | 8.000<br>8.001<br>8.002<br>Infiltration<br>8.003<br>Infiltration<br>8.004<br>Infiltration<br>8.005  | 1-S10<br>1-S10<br>1-S10                                  | 0.1<br>0.2<br>0.3<br>0.4<br>0.5       | 14.6<br>30.3<br>38.6<br>0.1<br>41.6<br>0.1<br>43.1<br>0.2<br>10.0                       | 0.706<br>0.987<br>1.073                            | 0.349<br>0.725<br>0.926<br>0.996                   | 0.7645<br>1.1056<br>1.2578<br>1.4921                     |           |
| 15 minute summer<br>15 minute summer<br>15 minute summer<br>15 minute summer<br>30 minute summer<br>30 minute summer<br>960 minute summer   | 1-S10.1<br>1-S10.2<br>1-S10.2<br>1-S10.3<br>1-S10.4<br>1-S10.4<br>1-S10.5<br>1-S10.5            | 8.000<br>8.001<br>8.002<br>Infiltration<br>8.003<br>Infiltration<br>8.004<br>Infiltration<br>8.005<br>Infiltration                          | 1-\$10<br>1-\$10<br>1-\$10<br>1-\$10<br>1-\$10           | 0.1<br>0.2<br>0.3<br>0.4<br>0.5       | 14.6<br>30.3<br>38.6<br>0.1<br>41.6<br>0.1<br>43.1<br>0.2<br>10.0                       | 0.706<br>0.987<br>1.073<br>1.065<br>1.094<br>0.670 | 0.349<br>0.725<br>0.926<br>0.996<br>1.027<br>0.236 | 0.7645<br>1.1056<br>1.2578<br>1.4921<br>1.9773<br>1.7395 |           |
| 15 minute summer<br>15 minute summer<br>15 minute summer<br>15 minute summer<br>15 minute summer<br>30 minute summer<br>960 minute summer<br>960 minute summer                      | 1-S10.1<br>1-S10.2<br>1-S10.3<br>1-S10.3<br>1-S10.4<br>1-S10.4<br>1-S10.5<br>1-S10.5<br>1-S10.5 | 8.000<br>8.001<br>8.002<br>Infiltration<br>8.003<br>Infiltration<br>8.004<br>Infiltration<br>8.005<br>Infiltration<br>1.019                 | 1-S10<br>1-S10<br>1-S10<br>1-S10                         | 0.1<br>0.2<br>0.3<br>0.4<br>0.5       | 14.6<br>30.3<br>38.6<br>0.1<br>41.6<br>0.1<br>43.1<br>0.2<br>10.0<br>0.2<br>21.9        | 0.706<br>0.987<br>1.073<br>1.065<br>1.094          | 0.349<br>0.725<br>0.926<br>0.996<br>1.027          | 0.7645<br>1.1056<br>1.2578<br>1.4921<br>1.9773           |           |
| 15 minute summer<br>15 minute summer<br>15 minute summer<br>15 minute summer<br>30 minute summer<br>30 minute summer<br>960 minute summer<br>960 minute summer<br>960 minute summer | 1-S10.1<br>1-S10.2<br>1-S10.3<br>1-S10.3<br>1-S10.4<br>1-S10.4<br>1-S10.5<br>1-S10.5<br>1-S1.19 | 8.000<br>8.001<br>8.002<br>Infiltration<br>8.003<br>Infiltration<br>8.004<br>Infiltration<br>8.005<br>Infiltration<br>1.019<br>Infiltration | 1-\$10<br>1-\$10<br>1-\$10<br>1-\$10<br>1-\$10           | 0.1<br>0.2<br>0.3<br>0.4<br>0.5       | 14.6<br>30.3<br>38.6<br>0.1<br>41.6<br>0.1<br>43.1<br>0.2<br>10.0<br>0.2<br>21.9<br>0.0 | 0.706<br>0.987<br>1.073<br>1.065<br>1.094<br>0.670 | 0.349<br>0.725<br>0.926<br>0.996<br>1.027<br>0.236 | 0.7645<br>1.1056<br>1.2578<br>1.4921<br>1.9773<br>1.7395 |           |
| 15 minute summer<br>15 minute summer<br>15 minute summer<br>15 minute summer<br>15 minute summer<br>30 minute summer<br>960 minute summer<br>960 minute summer                      | 1-S10.1<br>1-S10.2<br>1-S10.3<br>1-S10.3<br>1-S10.4<br>1-S10.4<br>1-S10.5<br>1-S10.5<br>1-S10.5 | 8.000<br>8.001<br>8.002<br>Infiltration<br>8.003<br>Infiltration<br>8.004<br>Infiltration<br>8.005<br>Infiltration<br>1.019                 | 1-\$10<br>1-\$10<br>1-\$10<br>1-\$10<br>1-\$10<br>1-\$1. | 0.1<br>0.2<br>0.3<br>0.4<br>0.5<br>19 | 14.6<br>30.3<br>38.6<br>0.1<br>41.6<br>0.1<br>43.1<br>0.2<br>10.0<br>0.2<br>21.9        | 0.706<br>0.987<br>1.073<br>1.065<br>1.094<br>0.670 | 0.349<br>0.725<br>0.926<br>0.996<br>1.027<br>0.236 | 0.7645<br>1.1056<br>1.2578<br>1.4921<br>1.9773<br>1.7395 | 1188.6    |



Network: Storm Network

DH

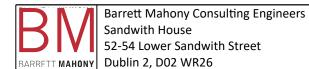
26/01/2021

Page 17 Players Site South Circular Road

Site 3

## Results for 30 year +20% CC Critical Storm Duration. Lowest mass balance: 99.82%

| Node Event   | US<br>Node   | Peak<br>(mins)   | Level<br>(m)   | Depth<br>(m)   | Inflow<br>(I/s)   | Node<br>Vol (m³)   | Flood<br>(m³)   | Status  |
|--|--|--|--|--|---|--|---|---|
| 15 minute summer   | 1-S1.21  | 1  | 16.519   | 0.000  | 21.4  | 0.0000   | 0.0000  | OK  |
| 30 minute summer   | 1-S4.0   | 19   | 19.647   | 1.017  | 67.7  | 2.9575   | 0.0000  | SURCHARGED                                      |
| 15 minute summer   | 1-S3.1   | 12   | 19.836   | 0.266  | 39.7  | 0.6710   | 0.0000  | SURCHARGED                                      |
| 15 minute summer   | 1-S2.0   | 12   | 19.820   | 0.260  | 14.2  | 0.3938   | 0.0000  | SURCHARGED                                      |
| 15 minute summer   | 1-S2.1   | 12   | 19.804   | 0.514  | 59.7  | 0.7094   | 0.0000  | SURCHARGED                                      |
| 15 minute summer   | 1-S1.0   | 10   | 20.420   | 0.100  | 31.3  | 0.2229   | 0.0000  | OK  |
| 15 minute summer   | 1-S1.1   | 12   | 19.745   | 0.584  | 56.0  | 1.0509   | 0.0000  | SURCHARGED                                      |
| 15 minute summer   | 1-S1.2   | 12   | 19.687   | 0.650  | 69.6  | 1.0805   | 0.0000  | SURCHARGED                                      |
| 30 minute summer   | 1-S1.3   | 19   | 19.645   | 0.917  | 167.8   | 2.8097   | 0.0000  | SURCHARGED                                      |
| 30 minute summer   | 1-S1.4   | 19   | 19.576   | 0.991  | 144.2   | 1.4862   | 0.0000  | SURCHARGED                                      |
| 30 minute summer   | 1-S1.5   | 19   | 19.546   | 1.011  | 206.7   | 2.0845   | 0.0000  | SURCHARGED                                      |
| 30 minute summer   | 1-S1.6   | 20   | 19.344   | 1.000  | 205.5   | 1.7890   | 0.0000  | SURCHARGED                                      |
| 15 minute summer   | 1-S5.0   | 10   | 19.636   | 0.096  | 20.9  | 0.2071   | 0.0000  | OK  |
| 15 minute summer   | 1-S5.1   | 10   | 19.401   | 0.140  | 41.0  | 0.3208   | 0.0000  | OK  |
| Link Frank   |  |  |  |  |   | _  |   |   |
| Link Event   | US   | Link   | DS C   | Outflow  | Velocity  | Flow/Ca  | p Linl  | c Discharge                                     |
| (Upstream Depth)   | US<br>Node   | Link   | DS C<br>Node   | Outflow<br>(I/s)   | Velocity<br>(m/s)   | Flow/Ca  | p Linl<br>Vol (n  | _   |
|  |  | Link   |  |  | -   | Flow/Ca  | -   | _   |
| (Upstream Depth)   | Node   |  | Node   | (I/s)  | (m/s)   | -  | Vol (n  | n³) Vol (m³)                                    |
| (Upstream Depth) 30 minute summer  | <b>Node</b><br>1-S4.0  | 4.000  | <b>Node</b><br>1-S1.5  | (I/s)<br>59.5  | (m/s)   | 1.02   | Vol (n<br>2 0.24  | n³) Vol (m³)                                    |
| (Upstream Depth)  30 minute summer 15 minute summer  | 1-S4.0<br>1-S3.1   | 4.000<br>3.000   | Node<br>1-S1.5<br>1-S2.1   | 59.5<br>38.6   | (m/s)<br>1.495<br>1.396   | 1.02<br>0.68   | Vol (n 2 0.24 5 0.42  | N <sup>3</sup> ) Vol (m <sup>3</sup> ) 18 86    |
| (Upstream Depth)  30 minute summer 15 minute summer 15 minute summer   | 1-S4.0<br>1-S3.1<br>1-S2.0   | 4.000<br>3.000<br>2.000  | Node<br>1-S1.5<br>1-S2.1<br>1-S2.1   | 59.5<br>38.6<br>13.7   | 1.495<br>1.396<br>0.475   | 1.02<br>0.68<br>0.26   | Vol (n 2 0.24 5 0.42 3 1.07   | N <sup>3</sup> ) Vol (m <sup>3</sup> ) 18 86 40 |
| 30 minute summer<br>15 minute summer<br>15 minute summer<br>15 minute summer<br>15 minute summer   | 1-S4.0<br>1-S3.1<br>1-S2.0<br>1-S2.1   | 4.000<br>3.000<br>2.000<br>2.001   | 1-S1.5<br>1-S2.1<br>1-S2.1<br>1-S2.1<br>1-S1.3   | 59.5<br>38.6<br>13.7<br>49.6   | 1.495<br>1.396<br>0.475<br>1.264  | 1.02<br>0.68<br>0.26<br>1.17   | Vol (n 2 0.24 5 0.42 3 1.07 2 1.02  | 18<br>86<br>40<br>18                            |
| (Upstream Depth)  30 minute summer 15 minute summer 15 minute summer   | 1-S4.0<br>1-S3.1<br>1-S2.0<br>1-S2.1<br>1-S1.0   | 4.000<br>3.000<br>2.000<br>2.001<br>1.000  | 1-S1.5<br>1-S2.1<br>1-S2.1<br>1-S1.3<br>1-S1.1   | 59.5<br>38.6<br>13.7<br>49.6<br>31.3   | 1.495<br>1.396<br>0.475<br>1.264<br>1.192   | 1.02<br>0.68<br>0.26<br>1.17<br>0.41   | Vol (n 2 0.24 5 0.42 3 1.07 2 1.02 6 1.53   | 18<br>86<br>40<br>18<br>60                      |
| 30 minute summer<br>15 minute summer<br>15 minute summer<br>15 minute summer<br>15 minute summer<br>15 minute summer   | 1-S4.0<br>1-S3.1<br>1-S2.0<br>1-S2.1<br>1-S1.0<br>1-S1.1   | 4.000<br>3.000<br>2.000<br>2.001<br>1.000<br>1.001   | 1-S1.5<br>1-S2.1<br>1-S2.1<br>1-S1.3<br>1-S1.1<br>1-S1.2   | 59.5<br>38.6<br>13.7<br>49.6<br>31.3<br>50.4   | 1.495<br>1.396<br>0.475<br>1.264<br>1.192<br>1.528  | 1.02<br>0.68<br>0.26<br>1.17<br>0.41<br>0.66                                 | Vol (n 2 0.24 5 0.42 3 1.07 2 1.02 6 1.53 9 0.23  | 18<br>86<br>40<br>18<br>60<br>68                |
| 30 minute summer<br>15 minute summer<br>15 minute summer<br>15 minute summer<br>15 minute summer   | 1-S4.0<br>1-S3.1<br>1-S2.0<br>1-S2.1<br>1-S1.0<br>1-S1.1<br>1-S1.2                               | 4.000<br>3.000<br>2.000<br>2.001<br>1.000<br>1.001<br>1.002  | 1-S1.5<br>1-S2.1<br>1-S2.1<br>1-S1.3<br>1-S1.1<br>1-S1.2<br>1-S1.2   | 59.5<br>38.6<br>13.7<br>49.6<br>31.3<br>50.4<br>67.0                                     | 1.495<br>1.396<br>0.475<br>1.264<br>1.192<br>1.528<br>0.790                                     | 1.02<br>0.68<br>0.26<br>1.17<br>0.41<br>0.66                                 | Vol (n 2 0.24 5 0.42 3 1.07 2 1.02 6 1.53 9 0.23 5 6.81                                     | 18 86 40 18 60 68 75                            |
| 30 minute summer<br>15 minute summer<br>15 minute summer<br>15 minute summer<br>15 minute summer<br>15 minute summer<br>15 minute summer   | 1-S4.0<br>1-S3.1<br>1-S2.0<br>1-S2.1<br>1-S1.0<br>1-S1.1   | 4.000<br>3.000<br>2.000<br>2.001<br>1.000<br>1.001<br>1.002<br>1.003                                     | 1-S1.5<br>1-S2.1<br>1-S2.1<br>1-S1.3<br>1-S1.1<br>1-S1.2<br>1-S1.3<br>1-S1.4                               | 59.5<br>38.6<br>13.7<br>49.6<br>31.3<br>50.4   | 1.495<br>1.396<br>0.475<br>1.264<br>1.192<br>1.528  | 1.02<br>0.68<br>0.26<br>1.17<br>0.41<br>0.66                                 | Vol (n 2 0.24 5 0.42 3 1.07 2 1.02 6 1.53 9 0.23 5 6.81 9 5.08                              | 18 86 40 18 60 68 75                            |
| 30 minute summer 15 minute summer 30 minute summer 30 minute summer  | 1-S4.0<br>1-S3.1<br>1-S2.0<br>1-S2.1<br>1-S1.0<br>1-S1.1<br>1-S1.2<br>1-S1.3<br>1-S1.4           | 4.000<br>3.000<br>2.000<br>2.001<br>1.000<br>1.001<br>1.002<br>1.003<br>1.004                            | 1-S1.5<br>1-S2.1<br>1-S2.1<br>1-S1.3<br>1-S1.1<br>1-S1.2<br>1-S1.3<br>1-S1.4<br>1-S1.5                     | 59.5<br>38.6<br>13.7<br>49.6<br>31.3<br>50.4<br>67.0<br>141.6<br>131.3                   | 1.495<br>1.396<br>0.475<br>1.264<br>1.192<br>1.528<br>0.790<br>1.101<br>0.903                   | 1.02<br>0.68<br>0.26<br>1.17<br>0.41<br>0.66<br>0.47<br>0.65<br>0.48         | Vol (n 2 0.24 5 0.42 3 1.07 2 1.02 6 1.53 9 0.23 5 6.81 9 5.08 1 1.11                       | 18 86 40 18 60 68 75 18 10                      |
| 30 minute summer<br>15 minute summer<br>15 minute summer<br>15 minute summer<br>15 minute summer<br>15 minute summer<br>15 minute summer<br>30 minute summer   | 1-S4.0<br>1-S3.1<br>1-S2.0<br>1-S2.1<br>1-S1.0<br>1-S1.1<br>1-S1.2<br>1-S1.3<br>1-S1.4<br>1-S1.5 | 4.000<br>3.000<br>2.000<br>2.001<br>1.000<br>1.001<br>1.002<br>1.003<br>1.004<br>1.005                   | 1-S1.5<br>1-S2.1<br>1-S2.1<br>1-S1.3<br>1-S1.1<br>1-S1.2<br>1-S1.3<br>1-S1.4<br>1-S1.5<br>1-S1.6           | 59.5<br>38.6<br>13.7<br>49.6<br>31.3<br>50.4<br>67.0<br>141.6<br>131.3<br>196.6          | 1.495<br>1.396<br>0.475<br>1.264<br>1.192<br>1.528<br>0.790<br>1.101<br>0.903<br>1.241          | 1.02<br>0.68<br>0.26<br>1.17<br>0.41<br>0.66<br>0.47<br>0.65<br>0.48<br>0.91 | Vol (n 2 0.24 5 0.42 3 1.07 2 1.02 6 1.53 9 0.23 5 6.81 9 5.08 1 1.11 5 6.81                | 18 86 40 18 60 68 75 18 10 02                   |
| 30 minute summer 15 minute summer 30 minute summer 30 minute summer 30 minute summer 30 minute summer                  | 1-S4.0<br>1-S3.1<br>1-S2.0<br>1-S2.1<br>1-S1.0<br>1-S1.1<br>1-S1.2<br>1-S1.3<br>1-S1.4<br>1-S1.5 | 4.000<br>3.000<br>2.000<br>2.001<br>1.000<br>1.001<br>1.002<br>1.003<br>1.004<br>1.005<br>1.006          | 1-S1.5<br>1-S2.1<br>1-S2.1<br>1-S1.3<br>1-S1.1<br>1-S1.2<br>1-S1.3<br>1-S1.4<br>1-S1.5<br>1-S1.6<br>1-S1.7 | 59.5<br>38.6<br>13.7<br>49.6<br>31.3<br>50.4<br>67.0<br>141.6<br>131.3                   | 1.495<br>1.396<br>0.475<br>1.264<br>1.192<br>1.528<br>0.790<br>1.101<br>0.903<br>1.241<br>1.303 | 1.02<br>0.68<br>0.26<br>1.17<br>0.41<br>0.66<br>0.47<br>0.65<br>0.48         | Vol (n 2 0.24 5 0.42 3 1.07 2 1.02 6 1.53 9 0.23 5 6.81 9 5.08 1 1.11 5 6.81 6 1.49         | 18 86 40 18 60 68 75 18 10 02 44                |
| 30 minute summer 15 minute summer 30 minute summer | 1-S4.0<br>1-S3.1<br>1-S2.0<br>1-S2.1<br>1-S1.0<br>1-S1.1<br>1-S1.2<br>1-S1.3<br>1-S1.4<br>1-S1.5 | 4.000<br>3.000<br>2.000<br>2.001<br>1.000<br>1.001<br>1.002<br>1.003<br>1.004<br>1.005<br>1.006<br>5.000 | 1-S1.5<br>1-S2.1<br>1-S2.1<br>1-S1.3<br>1-S1.1<br>1-S1.2<br>1-S1.3<br>1-S1.4<br>1-S1.5<br>1-S1.6           | 59.5<br>38.6<br>13.7<br>49.6<br>31.3<br>50.4<br>67.0<br>141.6<br>131.3<br>196.6<br>206.4 | 1.495<br>1.396<br>0.475<br>1.264<br>1.192<br>1.528<br>0.790<br>1.101<br>0.903<br>1.241          | 1.02<br>0.68<br>0.26<br>1.17<br>0.41<br>0.66<br>0.47<br>0.65<br>0.48<br>0.91 | Vol (n  2 0.24 5 0.42 3 1.07 2 1.02 6 1.53 9 0.23 5 6.81 9 5.08 1 1.11 5 6.81 6 1.49 1 0.49 | 18 86 40 18 60 68 75 18 10 02 44 92             |



Network: Storm Network

DH

26/01/2021

Page 18 Players Site


South Circular Road

Site 3

## Results for 30 year +20% CC Critical Storm Duration. Lowest mass balance: 99.82%

| Node Event       | US      | Peak   | Level  | Depth | Inflow | Node     | Flood  | Status     |
|------------------|---------|--------|--------|-------|--------|----------|--------|------------|
|                  | Node    | (mins) | (m)    | (m)   | (I/s)  | Vol (m³) | (m³)   |            |
| 15 minute summer | 1-S5.2  | 12     | 19.311 | 0.286 | 55.8   | 0.5413   | 0.0000 | OK         |
| 15 minute summer | 1-S5.3  | 12     | 19.286 | 0.288 | 82.4   | 0.7144   | 0.0000 | OK         |
| 30 minute summer | 1-S1.7  | 20     | 19.272 | 0.995 | 291.8  | 2.3648   | 0.0000 | SURCHARGED |
| 15 minute summer | 1-\$1.8 | 11     | 19.122 | 0.968 | 300.4  | 2.0705   | 0.0000 | SURCHARGED |
| 15 minute summer | 1-S1.9  | 11     | 19.032 | 0.918 | 306.2  | 1.8644   | 0.0000 | SURCHARGED |

| Link Event       | US     | Link  | DS      | Outflow | Velocity | Flow/Cap | Link     | Discharge |
|------------------|--------|-------|---------|---------|----------|----------|----------|-----------|
| (Upstream Depth) | Node   |       | Node    | (I/s)   | (m/s)    |          | Vol (m³) | Vol (m³)  |
| 15 minute summer | 1-S5.2 | 5.002 | 1-S5.3  | 55.2    | 0.971    | 0.392    | 0.4899   |           |
| 15 minute summer | 1-S5.3 | 5.003 | 1-S1.7  | 80.6    | 1.205    | 0.353    | 4.4618   |           |
| 30 minute summer | 1-S1.7 | 1.007 | 1-\$1.8 | 269.6   | 1.248    | 1.145    | 11.1561  |           |
| 15 minute summer | 1-S1.8 | 1.008 | 1-S1.9  | 293.2   | 1.357    | 1.245    | 3.6648   |           |
| 15 minute summer | 1-S1.9 | 1.009 | 1-S1.10 | 294.8   | 1.365    | 1.192    | 10.9248  |           |



Network: Storm Network

DH

26/01/2021

Page 19 Players Site

South Circular Road Site 3

## Results for 100 year +20% CC Critical Storm Duration. Lowest mass balance: 99.82%

| Node Event                       | US                       |              |          | Depth        | Inflow         | Node               | Flood          | Stat     | tus       |
|----------------------------------|--------------------------|--------------|----------|--------------|----------------|--------------------|----------------|----------|-----------|
| 1E minuto sumn                   | <b>Noc</b><br>ner 1-S1.1 | •            |          | (m)<br>1.312 | (I/s)<br>317.4 | Vol (m³)<br>1.4843 | (m³)<br>0.0000 | SURCH    | NDCED.    |
| 15 minute sumn<br>15 minute sumn |                          |              |          | 1.163        | 320.5          | 1.4643             | 0.0000         |          |           |
| 15 minute sumn                   |                          |              |          | 1.024        | 353.9          | 3.0170             | 0.0000         |          |           |
| 15 minute sumn                   |                          |              |          | 0.988        | 374.7          | 2.1549             | 0.0000         |          |           |
| 15 minute sumn                   |                          |              |          | 0.195        | 94.2           | 0.8250             | 0.0000         |          | ANGLD     |
| 15 minute sumn                   | <del>-</del>             |              |          | 0.366        | 121.8          | 0.8863             | 0.0000         |          |           |
| 15 minute sumn                   | _                        |              |          | 0.744        | 352.0          | 4.4697             | 0.0000         |          | ARGED     |
| 15 minute sumn                   | _                        |              |          | 1.019        | 861.4          | 7.4444             | 0.0000         |          |           |
| 13 minate sami                   | 1101 1 31.1              |              | 10.433   | 1.013        | 001.4          | ,,,,,,,            | 0.0000         | SORCIII  | MGED      |
| 15 minute sumn                   | ner 1-S1.1               | .5 11        | 18.447   | 1.022        | 810.0          | 1.9668             | 0.0000         | SURCH    | ARGED     |
| 15 minute sumn                   | ner 1-S1.1               | .6 11        | 18.341   | 1.077        | 815.3          | 1.9026             | 0.0000         | SURCH    | ARGED     |
| 15 minute sumn                   | ner 1-S8.0               | ) 11         | 18.621   | 0.351        | 58.8           | 1.4788             | 0.0000         | SURCH    | ARGED     |
| 15 minute sumn                   | ner 1-S8.1               | . 12         | 18.225   | 0.771        | 76.8           | 6.3028             | 0.0000         | SURCH    | ARGED     |
| 15 minute sumn                   | ner 1-S1.1               | .7 11        | 18.240   | 1.107        | 900.5          | 2.5702             | 0.0000         | SURCH    | ARGED     |
| Link Event                       | US                       | Link         | DS       | Outfle       | ow Vel         | ocity Flo          | w/Cap          | Link     | Discharge |
| (Upstream Depth)                 | Node                     |              | Node     | (I/s         | ) (n           | n/s)               |                | Vol (m³) | Vol (m³)  |
| 15 minute summer                 | 1-S1.10                  | 1.010        | 1-\$1.11 | 320          | 0.5 1          | 484                | 1.411          | 9.9481   |           |
| 15 minute summer                 | 1-S1.11                  | 1.011        | 1-S1.12  |              |                | 502                | 1.258          | 14.1026  |           |
| 15 minute summer                 | 1-S1.12                  | 1.012        | 1-\$1.13 |              |                | 677                | 1.299          | 8.5018   |           |
| 15 minute summer                 | 1-S1.13                  | 1.013        | 1-\$1.14 |              |                | 296                | 0.645          | 11.0049  |           |
| 15 minute summer                 | DCC_S1.0                 | 6.000        | DCC_S1.3 |              |                | 268                | 0.261          | 3.1288   |           |
| 15 minute summer                 | DCC_S1.1                 | 6.001        | DCC_S1.2 |              |                | 0.806              | 0.393          | 15.4128  |           |
| 15 minute summer                 | DCC_S1.2                 | 6.002        | 1-\$1.14 | 28           |                | 361                | 0.784          | 8.6178   |           |
| 15 minute summer                 | 1-S1.14                  | 1.014        | 1-S1.15  | 803          |                | 616                | 0.699          | 9.6067   |           |
| 15 minute summer                 | 1-S1.14                  | 7.000        | 1-\$8.0  |              |                |                    | -0.255         | 0.1412   |           |
| 15 minute summer                 | 1-S1.15                  | 1.015        | 1-\$1.16 | 81           |                | 579                | 0.711          | 30.6873  |           |
| 15 minute summer                 | 1-S1.16                  | 1.016        | 1-S1.17  |              |                | 543                | 0.721          | 24.9048  |           |
| 15 minute summer                 | 1-S8.0                   | 7.001        | 1-58.1   |              |                | 159                | 1.134          | 3.2621   |           |
| 15 minute summer                 | 1-58.1                   | 7.002        | 1-S1.17  |              |                | 728                | 1.473          | 0.3201   |           |
| 15 minute summer                 | 1-58.1                   | Infiltration |          | (            | 0.5            |                    |                |          |           |

959.7

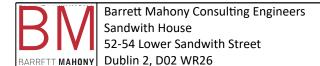
1.774

0.836 31.7407

1-S1.18

1.017

15 minute summer 1-S1.17



Network: Storm Network

Level

DH

US

**Node Event** 

26/01/2021

Peak

Page 20 Players Site

South Circular Road

Status

Site 3

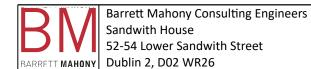
Flood

## Results for 100 year +20% CC Critical Storm Duration. Lowest mass balance: 99.82%

Depth Inflow

Node

|  | No   | de (mins)   | (m)   | (m)   | (I/s)  | Vol (m³)  | (m³)  |   |           |
|--|--|---|---|---|--|---|---|---|-----------|
| 15 minute summe  | er 1-S1  | .18 11  | 18.105  | 1.139   | 973.6  | 3.2332  | 0.0000  | SURCH   | ARGED     |
| 15 minute summe  | er 1-S1  | 0.0 10  | 18.454  | 0.104   | 18.7   | 0.1273  | 0.0000  | OK  |           |
| 15 minute summe  | er 1-S1  | 0.1 12  | 18.328  | 0.217   | 39.0   | 0.4883  | 0.0000  | OK OK   |           |
| 30 minute summe  | er 1-S1  | 0.2 20  | 18.248  | 0.373   | 50.0   | 2.1559  | 0.0000  | SURCH   | ARGED     |
| 30 minute summe  | er 1-S1  | 0.3 21  | 18.113  | 0.451   | 48.4   | 2.6581  | 0.0000  | ) SURCH   | ARGED     |
| 30 minute summe  | er 1-S1  | 0.4 21  | 17.902  | 0.484   | 56.8   | 3.2722  | 0.0000  | SURCH   | ARGED     |
| 960 minute summ  | ner 1-S1   | 0.5 825   | 17.767  | 0.675   | 12.9   | 5.9242  | 0.0000  | SURCH   | ARGED     |
| 960 minute summ  | ner 1-S1   | 19 825  | 17.767  | 1.115   | 183.8  | 1867.9410   | 0.0000  | ) SURCH   | ARGED     |
| 960 minute summ  | ner 1-S1   | .20 825   | 17.751  | 1.123   | 22.4   | 2.5664  | 0.0000  | ) SURCH   | ARGED     |
| Link Event   | US   | Link  | DS  | Out   | flow V   | elocity Flo   | w/Cap   | Link  | Discharge |
| /11 1 5 11 \   |  |   |   |   |  | =   | =   |   | _         |
| (Upstream Depth)   | Node   |   | Nod   | e (I/   | /s)  | (m/s)   |   | Vol (m³)  | Vol (m³)  |
| 15 minute summer   | <b>Node</b> 1-S1.18  | 1.018   | <b>Nod</b><br>1-S1.:                                  |   | <b>'s)</b><br>03.2   | (m/s)<br>3.555  |   | Vol (m³)<br>31.2807   | Vol (m³)  |
|  |  | 1.018<br>8.000  |   | 19 11   |  |   |   |   | Vol (m³)  |
| 15 minute summer   | 1-S1.18  |   | 1-S1.:  | 19 11<br>).1                                    | 03.2   | 3.555   | 0.962   | 31.2807   | Vol (m³)  |
| 15 minute summer<br>15 minute summer   | 1-S1.18<br>1-S10.0   | 8.000   | 1-S1.:<br>1-S10                                       | 19 11<br>0.1<br>0.2                             | 03.2<br>18.7   | 3.555<br>0.743  | 0.962<br>0.447  | 31.2807<br>0.9988   | Vol (m³)  |
| 15 minute summer<br>15 minute summer<br>15 minute summer   | 1-S1.18<br>1-S10.0<br>1-S10.1<br>1-S10.2<br>1-S10.2  | 8.000<br>8.001<br>8.002<br>Infiltration   | 1-S1.:<br>1-S10<br>1-S10<br>1-S10                     | 19 11<br>0.1<br>0.2<br>0.3                      | 03.2<br>18.7<br>36.7<br>36.5<br>0.2  | 3.555<br>0.743<br>1.023                                     | 0.962<br>0.447<br>0.876<br>0.873                            | 31.2807<br>0.9988<br>1.4312   | Vol (m³)  |
| 15 minute summer<br>15 minute summer<br>15 minute summer<br>30 minute summer   | 1-S1.18<br>1-S10.0<br>1-S10.1<br>1-S10.2<br>1-S10.2<br>1-S10.3   | 8.000<br>8.001<br>8.002<br>Infiltration<br>8.003  | 1-S1.<br>1-S10<br>1-S10                               | 19 11<br>0.1<br>0.2<br>0.3                      | 03.2<br>18.7<br>36.7<br>36.5<br>0.2<br>39.8  | 3.555<br>0.743<br>1.023                                     | 0.962<br>0.447<br>0.876                                     | 31.2807<br>0.9988<br>1.4312   | Vol (m³)  |
| 15 minute summer<br>15 minute summer<br>15 minute summer<br>30 minute summer<br>30 minute summer<br>30 minute summer   | 1-S1.18<br>1-S10.0<br>1-S10.1<br>1-S10.2<br>1-S10.2<br>1-S10.3<br>1-S10.3  | 8.000<br>8.001<br>8.002<br>Infiltration<br>8.003<br>Infiltration  | 1-S1.:<br>1-S10<br>1-S10<br>1-S10                     | 19 11<br>0.1<br>0.2<br>0.3                      | 03.2<br>18.7<br>36.7<br>36.5<br>0.2<br>39.8<br>0.2   | 3.555<br>0.743<br>1.023<br>1.066<br>1.068                   | 0.962<br>0.447<br>0.876<br>0.873                            | 31.2807<br>0.9988<br>1.4312<br>1.3070<br>1.4921                     | Vol (m³)  |
| 15 minute summer<br>15 minute summer<br>15 minute summer<br>30 minute summer<br>30 minute summer<br>30 minute summer<br>30 minute summer   | 1-S1.18<br>1-S10.0<br>1-S10.1<br>1-S10.2<br>1-S10.2<br>1-S10.3<br>1-S10.3<br>1-S10.4   | 8.000<br>8.001<br>8.002<br>Infiltration<br>8.003<br>Infiltration<br>8.004   | 1-S1.:<br>1-S10<br>1-S10<br>1-S10                     | 19 11<br>0.1<br>0.2<br>0.3                      | 03.2<br>18.7<br>36.7<br>36.5<br>0.2<br>39.8<br>0.2<br>44.5   | 3.555<br>0.743<br>1.023<br>1.066                            | 0.962<br>0.447<br>0.876<br>0.873                            | 31.2807<br>0.9988<br>1.4312<br>1.3070                               | Vol (m³)  |
| 15 minute summer<br>15 minute summer<br>15 minute summer<br>30 minute summer<br>30 minute summer<br>30 minute summer<br>30 minute summer<br>30 minute summer   | 1-S1.18<br>1-S10.0<br>1-S10.1<br>1-S10.2<br>1-S10.2<br>1-S10.3<br>1-S10.3<br>1-S10.4<br>1-S10.4                                  | 8.000<br>8.001<br>8.002<br>Infiltration<br>8.003<br>Infiltration<br>8.004<br>Infiltration   | 1-S1.:<br>1-S10<br>1-S10<br>1-S10<br>1-S10            | 19 110<br>0.1<br>0.2<br>0.3<br>0.4              | 03.2<br>18.7<br>36.7<br>36.5<br>0.2<br>39.8<br>0.2<br>44.5   | 3.555<br>0.743<br>1.023<br>1.066<br>1.068                   | 0.962<br>0.447<br>0.876<br>0.873<br>0.951<br>1.059          | 31.2807<br>0.9988<br>1.4312<br>1.3070<br>1.4921<br>1.9773           | Vol (m³)  |
| 15 minute summer<br>15 minute summer<br>15 minute summer<br>30 minute summer<br>30 minute summer<br>30 minute summer<br>30 minute summer<br>30 minute summer<br>960 minute summer                              | 1-S1.18<br>1-S10.0<br>1-S10.1<br>1-S10.2<br>1-S10.2<br>1-S10.3<br>1-S10.3<br>1-S10.4<br>1-S10.4<br>1-S10.5                       | 8.000<br>8.001<br>8.002<br>Infiltration<br>8.003<br>Infiltration<br>8.004<br>Infiltration<br>8.005  | 1-S1.:<br>1-S10<br>1-S10<br>1-S10                     | 19 110<br>0.1<br>0.2<br>0.3<br>0.4              | 03.2<br>18.7<br>36.7<br>36.5<br>0.2<br>39.8<br>0.2<br>44.5<br>0.2<br>11.7                              | 3.555<br>0.743<br>1.023<br>1.066<br>1.068                   | 0.962<br>0.447<br>0.876<br>0.873                            | 31.2807<br>0.9988<br>1.4312<br>1.3070<br>1.4921                     | Vol (m³)  |
| 15 minute summer<br>15 minute summer<br>15 minute summer<br>30 minute summer<br>30 minute summer<br>30 minute summer<br>30 minute summer<br>30 minute summer<br>960 minute summer                              | 1-S1.18<br>1-S10.0<br>1-S10.1<br>1-S10.2<br>1-S10.2<br>1-S10.3<br>1-S10.3<br>1-S10.4<br>1-S10.4<br>1-S10.5<br>1-S10.5            | 8.000<br>8.001<br>8.002<br>Infiltration<br>8.003<br>Infiltration<br>8.004<br>Infiltration<br>8.005<br>Infiltration  | 1-S1.:<br>1-S10<br>1-S10<br>1-S10<br>1-S10<br>1-S1.:  | 19 110<br>0.1<br>0.2<br>0.3<br>0.4<br>0.5       | 03.2<br>18.7<br>36.7<br>36.5<br>0.2<br>39.8<br>0.2<br>44.5<br>0.2<br>11.7                              | 3.555<br>0.743<br>1.023<br>1.066<br>1.068<br>1.119<br>0.630 | 0.962<br>0.447<br>0.876<br>0.873<br>0.951<br>1.059<br>0.276 | 31.2807<br>0.9988<br>1.4312<br>1.3070<br>1.4921<br>1.9773<br>1.7395 | Vol (m³)  |
| 15 minute summer 15 minute summer 15 minute summer 30 minute summer 90 minute summer 960 minute summer 960 minute summer                   | 1-S1.18<br>1-S10.0<br>1-S10.1<br>1-S10.2<br>1-S10.3<br>1-S10.3<br>1-S10.4<br>1-S10.4<br>1-S10.5<br>1-S10.5<br>1-S10.5            | 8.000<br>8.001<br>8.002<br>Infiltration<br>8.003<br>Infiltration<br>8.004<br>Infiltration<br>8.005<br>Infiltration<br>1.019                                 | 1-S1.:<br>1-S10<br>1-S10<br>1-S10<br>1-S10            | 19 110<br>0.1<br>0.2<br>0.3<br>0.4<br>0.5       | 03.2<br>18.7<br>36.7<br>36.5<br>0.2<br>39.8<br>0.2<br>44.5<br>0.2<br>11.7<br>0.4<br>20.5               | 3.555<br>0.743<br>1.023<br>1.066<br>1.068                   | 0.962<br>0.447<br>0.876<br>0.873<br>0.951<br>1.059          | 31.2807<br>0.9988<br>1.4312<br>1.3070<br>1.4921<br>1.9773           | Vol (m³)  |
| 15 minute summer 15 minute summer 15 minute summer 30 minute summer 960 minute summer 960 minute summer 960 minute summer | 1-S1.18<br>1-S10.0<br>1-S10.1<br>1-S10.2<br>1-S10.2<br>1-S10.3<br>1-S10.4<br>1-S10.4<br>1-S10.5<br>1-S10.5<br>1-S1.19            | 8.000<br>8.001<br>8.002<br>Infiltration<br>8.003<br>Infiltration<br>8.004<br>Infiltration<br>8.005<br>Infiltration<br>1.019<br>Infiltration                 | 1-S1.:<br>1-S10<br>1-S10<br>1-S10<br>1-S10<br>1-S1.:  | 19 110<br>0.1<br>0.2<br>0.3<br>0.4<br>0.5       | 03.2<br>18.7<br>36.7<br>36.5<br>0.2<br>39.8<br>0.2<br>44.5<br>0.2<br>11.7<br>0.4<br>20.5<br>0.0        | 3.555<br>0.743<br>1.023<br>1.066<br>1.068<br>1.119<br>0.630 | 0.962<br>0.447<br>0.876<br>0.873<br>0.951<br>1.059<br>0.276 | 31.2807<br>0.9988<br>1.4312<br>1.3070<br>1.4921<br>1.9773<br>1.7395 | Vol (m³)  |
| 15 minute summer 15 minute summer 15 minute summer 30 minute summer 90 minute summer 960 minute summer 960 minute summer 960 minute summer | 1-S1.18<br>1-S10.0<br>1-S10.1<br>1-S10.2<br>1-S10.3<br>1-S10.3<br>1-S10.4<br>1-S10.4<br>1-S10.5<br>1-S10.5<br>1-S1.19<br>1-S1.19 | 8.000<br>8.001<br>8.002<br>Infiltration<br>8.003<br>Infiltration<br>8.004<br>Infiltration<br>8.005<br>Infiltration<br>1.019<br>Infiltration<br>Infiltration | 1-S1.:<br>1-S10<br>1-S10<br>1-S10<br>1-S1.:<br>1-S1.: | 19 110<br>0.1<br>0.2<br>0.3<br>0.4<br>0.5<br>19 | 03.2<br>18.7<br>36.7<br>36.5<br>0.2<br>39.8<br>0.2<br>44.5<br>0.2<br>11.7<br>0.4<br>20.5<br>0.0<br>0.5 | 3.555<br>0.743<br>1.023<br>1.066<br>1.068<br>1.119<br>0.630 | 0.962<br>0.447<br>0.876<br>0.873<br>0.951<br>1.059<br>0.276 | 31.2807<br>0.9988<br>1.4312<br>1.3070<br>1.4921<br>1.9773<br>1.7395 |           |
| 15 minute summer 15 minute summer 15 minute summer 30 minute summer 90 minute summer 960 minute summer 960 minute summer                   | 1-S1.18<br>1-S10.0<br>1-S10.1<br>1-S10.2<br>1-S10.2<br>1-S10.3<br>1-S10.4<br>1-S10.4<br>1-S10.5<br>1-S10.5<br>1-S1.19            | 8.000<br>8.001<br>8.002<br>Infiltration<br>8.003<br>Infiltration<br>8.004<br>Infiltration<br>8.005<br>Infiltration<br>1.019<br>Infiltration                 | 1-S1.:<br>1-S10<br>1-S10<br>1-S10<br>1-S1.:<br>1-S1.: | 19 110<br>0.1<br>0.2<br>0.3<br>0.4<br>0.5<br>19 | 03.2<br>18.7<br>36.7<br>36.5<br>0.2<br>39.8<br>0.2<br>44.5<br>0.2<br>11.7<br>0.4<br>20.5<br>0.0        | 3.555<br>0.743<br>1.023<br>1.066<br>1.068<br>1.119<br>0.630 | 0.962<br>0.447<br>0.876<br>0.873<br>0.951<br>1.059<br>0.276 | 31.2807<br>0.9988<br>1.4312<br>1.3070<br>1.4921<br>1.9773<br>1.7395 | Vol (m³)  |



Network: Storm Network

DH

26/01/2021

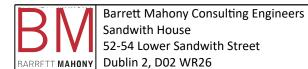
Page 21 Players Site

South Circular Road

Site 3

## Results for 100 year +20% CC Critical Storm Duration. Lowest mass balance: 99.82%

| Node Event       | US<br>Node | Peak<br>(mins) | Level<br>(m) | Depth<br>(m) | Inflow<br>(I/s) | Node<br>Vol (m³) | Flood<br>(m³) | Status       |
|------------------|------------|----------------|--------------|--------------|-----------------|------------------|---------------|--------------|
| 15 minute summer | 1-S1.21    | 1              | 16.519       |              | 22.0            | 0.0000           | 0.0000        | OK           |
| 30 minute summer | 1-S4.0     | 20             | 20.379       | 1.749        | 87.8            | 5.0870           | 0.0000        | FLOOD RISK   |
| 30 minute summer | 1-S3.1     | 20             | 20.669       | 1.099        | 47.7            | 2.7682           | 0.0000        | FLOOD RISK   |
| 30 minute summer | 1-S2.0     | 20             | 20.639       | 1.079        | 17.1            | 1.6319           | 0.0000        | SURCHARGED   |
| 30 minute summer | 1-S2.1     | 20             | 20.624       | 1.334        | 64.7            | 1.8396           | 0.0000        | FLOOD RISK   |
| 30 minute summer | 1-S1.0     | 20             | 20.603       | 0.283        | 37.6            | 0.6275           | 0.0000        | SURCHARGED   |
| 30 minute summer | 1-S1.1     | 20             | 20.491       | 1.329        | 66.7            | 2.3904           | 0.0000        | SURCHARGED   |
| 30 minute summer | 1-S1.2     | 20             | 20.439       | 1.402        | 77.4            | 2.3294           | 0.0000        | SURCHARGED   |
| 30 minute summer | 1-S1.3     | 20             | 20.391       | 1.663        | 181.9           | 5.0941           | 0.0000        | SURCHARGED   |
| 30 minute summer | 1-S1.4     | 20             | 20.307       | 1.722        | 156.7           | 2.5823           | 0.0000        | SURCHARGED   |
| 30 minute summer | 1-S1.5     | 20             | 20.269       | 1.734        | 244.1           | 3.5746           | 0.0000        | SURCHARGED   |
| 30 minute summer | 1-S1.6     | 20             | 20.019       | 1.675        | 243.4           | 2.9964           | 0.0000        | FLOOD RISK   |
| 30 minute summer | 1-S5.0     | 20             | 19.994       | 0.454        | 25.1            | 0.9820           | 0.0000        | SURCHARGED   |
| 15 minute summer | 1-S5.1     | 12             | 19.977       | 0.716        | 58.3            | 1.6387           | 0.0000        | FLOOD RISK   |
| Link Event       | US         | Link           | DS           | Outflow      | Velocity        | Flow/Ca          | -             | U            |
| (Upstream Depth) | Node       |                | Node         | (I/s)        | (m/s)           |                  | Vol (n        | n³) Vol (m³) |
|                  |            |                |              |              |                 |                  |               |              |
| 30 minute summer | 1-\$4.0    | 4.000          | 1-S1.5       | 69.1         | 1.738           | 1.18             | 8 0.24        | 18           |
| 30 minute summer | 1-S3.1     | 3.000          | 1-S2.1       | 42.5         | 1.388           | 0.75             | 3 0.42        | 86           |
| 30 minute summer | 1-S2.0     | 2.000          | 1-S2.1       | 13.2         | 0.448           | 0.25             | 3 1.07        | 40           |
| 30 minute summer | 1-S2.1     | 2.001          | 1-S1.3       | 54.2         | 1.362           | 1.27             | 9 1.02        | 18           |
| 30 minute summer | 1-S1.0     | 1.000          | 1-S1.1       | 37.1         | 1.202           | 0.49             | 3 2.21        | 29           |
| 30 minute summer | 1-S1.1     | 1.001          | 1-S1.2       | 55.7         | 1.498           | 0.74             | 0 0.23        | 68           |
| 30 minute summer | 1-S1.2     | 1.002          | 1-S1.3       | 67.1         | 0.767           | 0.47             | 5 6.81        | 75           |
| 30 minute summer | 1-S1.3     | 1.003          | 1-S1.4       | 153.4        | 1.111           | 0.71             | 4 5.08        | 18           |
| 30 minute summer | 1-S1.4     | 1.004          | 1-S1.5       | 152.1        | 0.960           | 0.55             | 7 1.11        | 10           |
| 30 minute summer | 1-S1.5     | 1.005          | 1-S1.6       | 229.2        | 1.447           | 1.06             | 7 6.81        | 02           |
| 30 minute summer | 1-S1.6     | 1.006          | 1-S1.7       | 239.8        | 1.514           | 0.87             | 9 1.49        | 44           |
| 30 minute summer | 1-S5.0     | 5.000          | 1-S5.1       | 24.8         | 1.031           | 0.43             | 9 0.94        | 33           |
| 15 minute summer | 1-S5.1     | 5.001          | 1-S5.2       | 52.5         | 1.047           | 0.58             | 0 2.49        | 15           |



Network: Storm Network

DH

26/01/2021

Page 22 Players Site

South Circular Road

Site 3

## Results for 100 year +20% CC Critical Storm Duration. Lowest mass balance: 99.82%

| Node Event       | US     | Peak   | Level  | Depth | Inflow | Node     | Flood  | Status     |
|------------------|--------|--------|--------|-------|--------|----------|--------|------------|
|                  | Node   | (mins) | (m)    | (m)   | (I/s)  | Vol (m³) | (m³)   |            |
| 30 minute summer | 1-S5.2 | 20     | 19.940 | 0.915 | 65.5   | 1.7348   | 0.0430 | FLOOD      |
| 30 minute summer | 1-S5.3 | 20     | 19.934 | 0.936 | 98.5   | 2.3229   | 0.0000 | FLOOD RISK |
| 30 minute summer | 1-S1.7 | 20     | 19.916 | 1.639 | 326.8  | 3.8937   | 0.0000 | FLOOD RISK |
| 30 minute summer | 1-S1.8 | 20     | 19.657 | 1.503 | 315.5  | 3.2134   | 0.0000 | SURCHARGED |
| 15 minute summer | 1-S1.9 | 12     | 19.541 | 1.427 | 323.3  | 2.8977   | 0.0000 | SURCHARGED |

| Link Event       | US     | Link  | DS      | Outflow | Velocity | Flow/Cap | Link     | Discharge |
|------------------|--------|-------|---------|---------|----------|----------|----------|-----------|
| (Upstream Depth) | Node   |       | Node    | (I/s)   | (m/s)    |          | Vol (m³) | Vol (m³)  |
| 30 minute summer | 1-S5.2 | 5.002 | 1-S5.3  | 65.9    | 1.007    | 0.467    | 0.5978   |           |
| 30 minute summer | 1-S5.3 | 5.003 | 1-S1.7  | 94.2    | 1.255    | 0.413    | 5.4928   |           |
| 30 minute summer | 1-S1.7 | 1.007 | 1-S1.8  | 306.0   | 1.417    | 1.300    | 11.1561  |           |
| 30 minute summer | 1-S1.8 | 1.008 | 1-S1.9  | 317.6   | 1.470    | 1.349    | 3.6648   |           |
| 15 minute summer | 1-S1.9 | 1.009 | 1-S1.10 | 317.4   | 1.469    | 1.283    | 10.9248  |           |



**Barrett Mahony Consulting Engineers** Sandwith House 52-54 Lower Sandwith Street

File: PW Attenuation Tank.pfd Network: Storm Network

DH

13/06/2022

ATTENUATION TANK FOR **DIVERTED SW FLOW FROM EXISTING PW SITE FACTORY BUILDING** 

#### **Design Settings**

Page 1

| Rainfall Methodology  | FSR                  | Maximum Time of Concentration (mins) | 30.00         |
|-----------------------|----------------------|--------------------------------------|---------------|
| Return Period (years) | 5                    | Maximum Rainfall (mm/hr)             | 50.0          |
| Additional Flow (%)   | 0                    | Minimum Velocity (m/s)               | 1.00          |
| FSR Region            | Scotland and Ireland | Connection Type                      | Level Inverts |
| M5-60 (mm)            | 16.400               | Minimum Backdrop Height (m)          | 0.200         |
| Ratio-R               | 0.277                | Preferred Cover Depth (m)            | 1.200         |
| CV                    | 1.000                | Include Intermediate Ground          | $\checkmark$  |
| Time of Entry (mins)  | 4.00                 | Enforce best practice design rules   | X             |

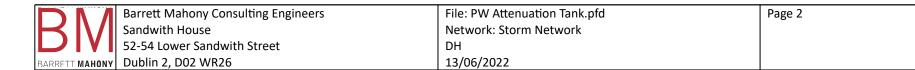
#### Nodes

| Name                               |       | T of E<br>(mins) |        | Node<br>Type | Easting (m) | Northing<br>(m) | Depth<br>(m) |
|------------------------------------|-------|------------------|--------|--------------|-------------|-----------------|--------------|
|                                    |       |                  | (m)    |              |             |                 |              |
| PW Attenuation Tank on BG Planning | 0.389 | 4.00             | 19.900 | Junction     | 40.755      | 87.000          | 2.100        |

## **Simulation Settings**

| Rainfall Methodology<br>FSR Region<br>M5-60 (mm)<br>Ratio-R | FSR<br>Scotla<br>16.400<br>0.277 | nd and Ir<br>) | reland |      | Sumr<br>Analysis<br>Skip Stead<br>own Time | y State | 1.000<br>Normal<br>x<br>240 | Check | al Storage (m³/ha)<br>Discharge Rate(s)<br>Discharge Volume | 20.0<br>x<br>x |
|---|----------------------------------|----------------|--------|------|--|---------|-----------------------------|-------|---|----------------|
|   |                                  |                |        | Stor | m Duratio                                  | ns      |                             |       |   |                |
| 15  | 60                               | 180            | 360    | 600  | 960  | 2160    | 4320                        | 7200  | 10080   |                |
| 30  | 120                              | 240            | 480    | 720  | 1440                                       | 2880    | 5760                        | 8640  |   |                |

| Return Period<br>(vears) | Climate Change<br>(CC %) | Additional Area<br>(A %) | Additional Flow (Q %) | Return Period<br>(vears) | Climate Change<br>(CC %) | Additional Area<br>(A %) | Additional Flow (Q %) |
|--------------------------|--------------------------|--------------------------|-----------------------|--------------------------|--------------------------|--------------------------|-----------------------|
| (years)                  | ( /                      | (A 70)                   | (4 %)                 | (,,                      | <b>(</b> · <b>/</b>      | (A /0)                   | (4 %)                 |
| 5                        | 20                       | 0                        | 0                     | 100                      | 20                       | 0                        | 0                     |
| 30                       | 20                       | 0                        | 0                     |                          |                          |                          |                       |




## Node PW Attenuation Tank on BG Planning Online Hydro-Brake® Control

| Flap Valve               | X      | Objective               | (HE) Minimise upstream storage |
|--------------------------|--------|-------------------------|--------------------------------|
| Replaces Downstream Link | Χ      | Sump Available          | $\checkmark$                   |
| Invert Level (m)         | 17.800 | Product Number          | CTL-SHE-0056-2000-2100-2000    |
| Design Depth (m)         | 2.100  | Min Outlet Diameter (m) | 0.075                          |
| Design Flow (I/s)        | 2.0    | Min Node Diameter (mm)  | 1200                           |

## Node PW Attenuation Tank on BG Planning Depth/Area Storage Structure

| Base Inf Coefficient (m/hr) | 0.00000 | Safety Factor | 2.0  | Invert Level (m)          | 17.800 |
|-----------------------------|---------|---------------|------|---------------------------|--------|
| Side Inf Coefficient (m/hr) | 0.00000 | Porosity      | 1.00 | Time to half empty (mins) |        |

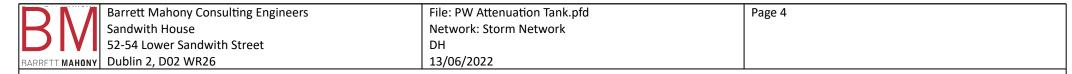
| Depth | Area  | Inf Area | Depth | Area  | Inf Area | Depth | Area | Inf Area |
|-------|-------|----------|-------|-------|----------|-------|------|----------|
| (m)   | (m²)  | (m²)     | (m)   | (m²)  | (m²)     | (m)   | (m²) | (m²)     |
| 0.000 | 131.0 | 0.0      | 2.100 | 131.0 | 0.0      | 2.101 | 0.0  | 0.0      |



#### Results for 5 year +20% CC Critical Storm Duration. Lowest mass balance: 100.00%

**Node Event** US Peak Level Depth Inflow Node Flood Status Node (m) (m) (I/s) Vol (m³) (m³) (mins) 1500 18.875 1.075 7.6 144.7497 0.0000 OK 2160 minute summer PW Attenuation Tank on BG Planning

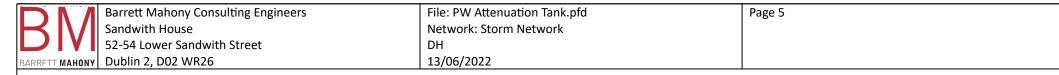
Link EventUSLinkOutflowDischarge(Upstream Depth)Node(I/s)Vol (m³)2160 minute summerPW Attenuation Tank on BG PlanningHydro-Brake®1.5163.3



#### Results for 30 year +20% CC Critical Storm Duration. Lowest mass balance: 100.00%

| Node Event         | US                                 | Peak   | Level  | Depth | Inflow | Node     | Flood  | Status |  |
|--------------------|------------------------------------|--------|--------|-------|--------|----------|--------|--------|--|
|                    | Node                               | (mins) | (m)    | (m)   | (I/s)  | Vol (m³) | (m³)   |        |  |
| 2160 minute summer | PW Attenuation Tank on BG Planning | 1560   | 19.374 | 1.574 | 10.2   | 212.0186 | 0.0000 | OK     |  |

Link EventUSLinkOutflowDischarge(Upstream Depth)Node(I/s)Vol (m³)2160 minute summerPW Attenuation Tank on BG PlanningHydro-Brake®1.8192.8



#### Results for 100 year +20% CC Critical Storm Duration. Lowest mass balance: 100.00%

**Node Event** US Peak Level Depth Inflow Node Flood Status Node (m) (m) (I/s) Vol (m³) (m³) (mins) 1200 19.843 17.3 275.2474 0.0000 OK 1440 minute summer PW Attenuation Tank on BG Planning 2.043

Link EventUSLinkOutflowDischarge(Upstream Depth)Node(I/s)Vol (m³)1440 minute summerPW Attenuation Tank on BG PlanningHydro-Brake®2.0154.6

# **Appendix IV**

# **Site Investigation Report**

Bailey Gibson SHD SD06.IR/Rev0

## **Appendix IV (a)**

# **Bailey Gibson Site Investigation Report**

Bailey Gibson SHD SD06.IR/Rev0



Ground Investigations Ireland Ltd.,
Catherinestown House,
Hazelhatch Road,
Newcastle, Co Dublin.
Tel: 01 601 5175 / 5176 | Fax: 01 601 5173
Email: info@gii.ie | Web: gii.ie

## **Ground Investigations Ireland**

## **Bailey Gibson Site**

# Factual Ground Investigation Report

## **DOCUMENT CONTROL SHEET**

| Project Title  | Bailey Gibson                       |
|----------------|-------------------------------------|
| Engineer       | Barrett Mahony                      |
| Project No     | 8656-04-19                          |
| Document Title | Factual Ground Investigation Report |

| Re | v. | Status | Author(s)  | Reviewed By | Approved By | Office of Origin | Issue Date     |
|----|----|--------|------------|-------------|-------------|------------------|----------------|
| A  | `  | Final  | F McNamara | J Lombard   | J Lombard   | Dublin           | 15 August 2019 |



Ground Investigations Ireland Ltd.,
Catherinestown House,
Hazelhatch Road,
Newcastle, Co Dublin.
Tel: 01 601 5175 / 5176 | Fax: 01 601 5173
Email: info@gii.ie | Web: gii.ie

## **CONTENTS**

| 1.0  | Preamble                                 | 3 |
|------|--|---|
| 2.0  | Overview                                 | 3 |
| 2.1. | Background                               |   |
| 2.2. | Purpose and Scope                        |   |
| 3.0  | Subsurface Exploration                   | 3 |
| 3.1. | General                                  | 3 |
| 3.2. | Trial Pits                               |   |
| 3.3. | Soakaway Testing                         | 4 |
| 3.4. | Window Sampling                          | 4 |
| 3.5. | Cable Percussion Boreholes               | 4 |
| 3.6. | Rotary Boreholes                         | 5 |
| 3.7. | Groundwater/Gas Monitoring Installations | 6 |
| 3.8. | Laboratory Testing                       | 6 |
| 4.0  | Ground Conditions                        | 6 |
| 4.1. | General                                  | 6 |
| 4.2. | Groundwater                              | 7 |
| 4.3. | Laboratory Testing                       | 7 |
| 4.4. | Soakaway Design                          | 7 |

## **APPENDICES**

Appendix 5

| Appendix 1 | Site Location Plan    |
|------------|-----------------------|
| Appendix 2 | Trial Pit Records     |
| Appendix 3 | Soakaway Test Records |
| Appendix 4 | Borehole Records      |

**Laboratory Testing** 

#### 1.0 Preamble

On the instructions of Barrett Mahony Consulting Engineers, a site investigation was carried out by Ground Investigations Ireland Ltd., between May and July 2019 at the site of a proposed residential development in Bailey Gibson Site, Dublin 8.

#### 2.0 Overview

#### 2.1. Background

It is proposed to construct a new multi storey residential development with associated services, access roads and car parking at the proposed site. The site is currently occupied by an existing commercial salvage yard with multiple storage buildings and is situated on the South Circular Rd, Dublin 8.

#### 2.2. Purpose and Scope

The purpose of the site investigation was to investigate subsurface conditions utilising a variety of investigative methods in accordance with the project specification. The scope of the work undertaken for this project included the following:

- Visit project site to observe existing conditions
- Carry out 7 No. Trial Pits to a maximum depth of 3.0m BGL
- Carry out 1 No. Soakaway to determine a soil infiltration value to BRE digest 365
- Carry out 26 No. Window Sample Boreholes to recover soil samples
- Carry out 7 No. Cable Percussion boreholes to a maximum depth of 4.0m BGL
- Carry out 3 No. Rotary Core Boreholes to a maximum depth of 9.70m BGL
- Installation of 5 No. Groundwater monitoring wells
- Geotechnical & Environmental Laboratory testing
- Report with recommendations

#### 3.0 Subsurface Exploration

#### 3.1. General

During the ground investigation a programme of intrusive investigation specified by the Consulting Engineer was undertaken to determine the sub surface conditions at the proposed site. Regular sampling and insitu testing was undertaken in the exploratory holes to facilitate the geotechnical descriptions and to enable laboratory testing to be carried out on the soil samples recovered during excavation and drilling.

The procedures used in this site investigation are in accordance with Eurocode 7 Part 2: Ground Investigation and testing (ISEN 1997 – 2:2007) and B.S. 5930:2015.

#### 3.2. Trial Pits

The trial pits were excavated using a JCB 3CX excavator at the locations shown in the exploratory hole location plan in Appendix 1. The locations were checked using a CAT scan to minimise the potential for encountering services during the excavation. The trial pits were sampled, logged and photographed by a Geotechnical Engineer prior to backfilling with arisings. Notes were made of any services, inclusions, pit stability, groundwater encountered and the characteristics of the strata encountered and are presented on the trial pit logs and associated photos which are provided in Appendix 2 of this Report.

#### 3.3. Soakaway Testing

The soakaway testing was carried out in selected trial pits at the locations shown in the exploratory hole location plan in Appendix 1. These pits were carefully excavated and filled with water to assess the infiltration characteristics of the proposed site. The pits were allowed to drain and the drop in water level was recorded over time as required by BRE Digest 365. The pits were logged prior to completing the soakaway test and were backfilled with arising's upon completion. The soakaway test results are provided in Appendix 3 of this Report.

#### 3.4. Window Sampling

The window sampling was carried out at the locations shown in the location plan in Appendix 1 using a Dando Terrier/Tecop Tec 10 percussion drilling rig. The window sampling consists of a 1m long steel tube with a cutting edge and an internal plastic liner which is mechanically driven into the ground utilising a 50kg weight falling a height of 500mm. Upon completion of the 1m sample, the tube is withdrawn and the plastic liner removed and sealed for logging and sub sampling by an Environmental Engineer. The tube is replaced in the borehole and a subsequent 1m sample can be recovered. Occasionally outer casing or a reduced diameter tube is utilised to enable the window sample to progress in difficult drilling conditions. Geotechnical or environmental soil samples can be recovered from each of the liners following logging. The environmental sampling was undertaken on site by O' Callaghan Moran & Associates and the window sample data and test results will be provided in a separate environmental report.

## 3.5. Cable Percussion Boreholes

The Cable Percussion Boreholes were drilled using a Dando 2000 drilling rig with regular in-situ testing and sampling undertaken to facilitate the production of geotechnical logs and laboratory testing.

The standard method of boring in soil for site investigation is known as the Cable Percussion method. It consists of using a Shell in non cohesive soils and a clay cutter in cohesive soils, both operated on a wire cable. Very hard soils, boulders and other hard obstructions are broken up by chiselling and the fragments removed with the Shell. Where ground conditions made it necessary, the borehole was lined with 200mm diameter steel casing. While the use of the Cable Percussion method of boring gives the maximum data on soil conditions, some mixing of laminated soil is inevitable. For this reason, thin lenses of granular

material may not be noticed. Disturbed samples were taken from the boring tools at suitable depths, so that there is a representative sample at the top of each change in stratum and thereafter at regular intervals down the borehole until the next stratum was encountered. The disturbed samples were then sealed and sent to the laboratory where they were visually examined to confirm the description of the relevant strata. Standard Penetration Tests were carried out in the boreholes. The results of these tests, together with the depths at which the tests were taken are shown on the accompanying borehole records. The test consists of a thick wall sampler tube, 50mm external diameter, being driven into the soil by a monkey weighing 63.5kg and with a free drop of 760mm. For gravels and glacial till the driving shoe was replaced by a solid 60° cone. The Standard Penetration Test number referred to as the 'N' value is the number of blows required to drive the tube 300mm, after an initial penetration of 150mm. The number gives a guide to the consistency of the soil and can also be used to estimate the relative strength/density at the depth of the test and also to estimate the bearing capacity and compressibility of the soil. The cable percussion borehole logs are provided in Appendix 4 of this Report.

#### 3.6. Rotary Boreholes

The rotary coring was carried out by a track mounted T44 Beretta rig at the locations shown on the location plan in Appendix 1. The rotary boreholes were completed from the ground surface or alternatively, where noted on the individual borehole log, from the base of the cable percussion borehole where a temporary liner was installed to facilitate follow-on rotary coring.

The T44 Beretta is equipped with rubber tracks which allow for short travel on pavement surfaces avoiding any damage to the surface. The T44 Beretta utilises a triple tube core barrel system operated using a wireline drilling process. The outer barrel is rotated by the drill rods and at its lower end, carries the coring bit. The inner barrel is mounted on a swivel so that it does not rotate during the process. The third barrel or liner is placed within the second one to retain the core intact and to preserve as much as possible the fabric of the drilling stratum. The core is cut by the coring bit and passes to the inner liner. The core is brought up to the surface within the inner barrel on a small diameter wire rope or line attached to the "overshoot" recovery tool which is then placed into a core box in order of recovery. A drilling fluid, typically air mist or water flush is passed from the surface through hollow drill rods to the drill bit, and is used to cool the drill bit. Temporary casing is used in some situations to support unstable ground or to seal off fissures or voids. It should be noted that the rotary coring can only achieve limited recovery in overburden, particularly granular or weakly cemented strata due to the flushing medium washing away the cohesive fraction during coring. The recovery achieved, where required is noted on the borehole logs and core photographs are provided to allow assessment of the core recovered. The rotary borehole logs are provided in Appendix 5 of this Report.

#### 3.7. Groundwater/Gas Monitoring Installations

Groundwater and or Gas Monitoring Installation were installed upon the completion of the boreholes to enable sampling and the determination of the equilibrium groundwater level. The typical groundwater monitoring installation consists of a 50mm HDPE slotted pipe with a pea gravel response zone and bentonite seal installed to the Engineers specification. Where required the standpipe is sealed with a gas tap and finished with a durable steel cover fixed in place with a concrete surround. The installation details are provided on the exploratory hole logs in the appendices of this Report.

## 3.8. Laboratory Testing

Samples were selected from the exploratory holes for a range of geotechnical and environmental testing to assist in the classification of soils and to provide information for the proposed design. pH and sulphate testing was carried out by Jones Environmental Laboratory in the UK.

Geotechnical testing consisting of moisture content, Atterberg limits, Particle Size Distribution (PSD), hydrometer and Undrained Triaxial tests were carried out in NMTL's Geotechnical Laboratory in Carlow. Rock strength testing including Point Load (Is50) and Unconfined Compressive Strength (UCS) testing was carried out in Trinity College Dublin's Geotechnical Laboratory.

The results of the laboratory testing are included in Appendix 5 of this Report.

#### 4.0 Ground Conditions

#### 4.1. General

The ground conditions encountered during the investigation are summarised below with reference to insitu and laboratory test results. The full details of the strata encountered during the ground investigation are provided in the exploratory hole logs included in the appendices of this report.

The sequence of strata encountered were consistent across the site and are generally comprised;

- Surfacing/Topsoil
- Fill
- Made Ground
- Cohesive Deposits
- LIMESTONE rock

**SURFACING/TOPSOIL:** Concrete surfacing was encountered in the majority of exploratory holes and was present to a maximum depth of 0.2m BGL. Topsoil was present to a depth of 0.2m BGL in TP08.

**FILL:** Granular fill deposits were encountered beneath concrete surfacing and was present to a relatively consistent depth of between 0.4m and 0.5m BGL. These deposits were described generally as *Grey slightly sandy fine to coarse angular Gravel*.

**MADE GROUND:** Made Ground deposits were encountered beneath the Topsoil/Surfacing/Fill and was present to a relatively consistent depth of between 0.4m and 1.3m BGL. These deposits were described generally as *Brown slightly sandy slightly gravelly Clay with rare cobbles and contained occasional fragments of concrete, red brick and bitumen.* 

**COHESIVE DEPOSITS:** Cohesive deposits were encountered beneath the Made Ground and were described typically as *Soft to firm brown grey mottled slightly sandy slightly gravelly CLAY with occasional cobbles* overlying a *Firm to stiff grey dark brown slightly sandy slightly gravelly CLAY with occasional cobbles and boulders*. The secondary sand and gravel constituents varied across the site and with depth, with granular lenses occasionally present in the glacial till matrix. These deposits had some, occasional or frequent cobble and boulder content where noted on the exploratory hole logs.

**BEDROCK:** Bedrock consisting of LIMESTONE and CALCAREOUS MUDSTONE was encountered in BH03, BH04, and BH06 at between 3.50mBGL and 4.40mBGL. The rock was generally medium strong in LIMESTONE bands and weaker in the MUDSTONE, with recovery increasing with depth.

#### 4.2. Groundwater

Groundwater strikes are noted on the exploratory hole logs where they occurred and where possible drilling was suspended for twenty minutes to allow the subsequent rise in groundwater to be recorded. We would point out that these exploratory holes did not remain open for sufficiently long periods of time to establish the hydrogeological regime and groundwater levels would be expected to vary with the tide, time of year, rainfall, nearby construction and other factors. For this reason, standpipes were installed in BH02, BH03, BH04, BH06 and BH08 to allow the equilibrium groundwater level to be determined.

#### 4.3. Laboratory Testing

The geotechnical testing carried out on soil samples recovered generally confirm the descriptions on the logs with the primary constituent of the cohesive deposits found to be a CLAY of low to intermediate plasticity. The Particle Size Distribution tests confirm that generally the cohesive deposits are well-graded with percentages of sands and gravels ranging between 20% and 46.4% generally with fines contents of 5.9 to 49%.

The pH and sulphate testing carried out indicate that pH results are near neutral and that the water soluble sulphate results is low when compared to the guideline values from BRE Special Digest 1:2005. The samples tested classify the soil as a Design Sulphate Level DS-1.

The results from the completed laboratory testing is included in Appendix 5 of this report.

#### 4.4. Soakaway Design

At the locations of SA1 the water level dropped too slowly to allow calculation of 'f' the soil infiltration rate. These locations are therefore not recommended as suitable for soakaway design and construction.

## **APPENDIX 1 - Site Location Plan**



## **APPENDIX 2** – Trial Pit Records

| RELAND<br>A                          | Grou           | nd In                 | vestigatior<br>www.gii.ie | ns Irela<br>e | ınd l         | _td   | Site  Bailey Gibson Site  |   |                              | l Pit<br>nber<br>A1  |
|--------------------------------------|----------------|-----------------------|---------------------------|---------------|---------------|---|---|---|------------------------------|--|
| Machine : JCB 3CX Method : Trial Pit |                | Dimens<br>(L x W      | ions                      |               |               | Level (mOD)<br>20.42  | Client  |   |                              | nber<br>-04-19   |
|                                      |                | Locatio               |                           |               | ates<br>16/   | 05/2019   | Engineer<br>Barrett Mahony  |   | She                          | e <b>et</b><br>1/1   |
| Depth<br>(m)                         | Sample / Tests | Water<br>Depth<br>(m) | Field Reco                | rds (         | Level<br>mOD) | Depth<br>(m)<br>(Thickness)   | D   | escription  | Lege                         | Mater bn   |
|                                      |                |                       |                           |               | 20.22         | (0.20)<br>- (0.20)<br>- 0.20<br>- (0.30)  | REINFORCED CONCRET  |   |                              |  |
| 0.50                                 | В              |                       |                           |               | 19.92         | 0.50  | MADE GROUND: Brown of gravelly Clay with rare cobered brick.                              | grey slightly sandy slightly<br>bles and occasional fragmen   | nt of                        |  |
| 1.00                                 | В              |                       |                           |               | 19.12         |   | Soft to firm grey brown mo gravelly CLAY with occasion cobbles.                           | ittled slightly sandy slightly<br>onal subangular to subround | ed 6.7                       | اِنْ-اَنْ-اَنْ-اَنْ-اَنْ-اَنْ-اَنْ-اَنْ-اَ   |
| 1.90                                 | В              |                       | Water strike(1) at 1      | .90m.         | 18.42         | -<br>-<br>-<br>-<br>-<br>-<br>-<br>-<br>-<br>-<br>-<br>-<br>-<br>-<br>-<br>-<br>-<br>-<br>- |   |   | 6 0 0<br>0 0<br>0 0<br>0 0   | ू<br>•<br>•<br>•<br>•<br>•<br>•<br>•<br>•<br>•<br>•<br>•<br>•<br>•<br>•<br>•<br>•<br>•<br>•<br>• |
|                                      |                |                       |                           |               |               |   | Complete at 2.00m   |   |                              |  |
| Plan .                               |                |                       |                           |               |               | •   | Remarks Groundwater encountered 1   | Qm BGI  | ·                            |  |
|                                      |                |                       |                           |               |               |   | Trial Pit sidewalls are stable SA1 undertaken in Trial Pit. Trial Pit backfilled upon com | -   | ults                         |  |
|                                      |                |                       |                           |               |               |   |   |   |                              |  |
|                                      |                |                       |                           |               |               |   |   |   |                              |  |
|                                      |                |                       |                           |               |               |   |   |   |                              |  |
|                                      |                |                       |                           |               |               | S   | Scale (approx)<br>1:25  | Logged By  CCostigan  | <b>Figure No.</b> 8656-04-19 | ).SA1  |

| GROUND<br>IRELAND                    | Grou           | nd In                 | vestigations<br>www.gii.ie | Ireland        | Ltd   | Site  Bailey Gibson Site   |  | Trial Pit<br>Number<br>TP05                |   |
|--------------------------------------|----------------|-----------------------|----------------------------|----------------|---|--|--|--|---|
| Machine : JCB 3CX Method : Trial Pit |                | Dimens                |                            |                | <b>Level (mOD)</b><br>20.17   | Client   |  | Job<br>Number<br>8656-04-19                | , |
|                                      |                | Locatio<br>71         | n<br>4060.6 E 732842.3 N   | Dates<br>17    | 7/05/2019   | Engineer Barrett Mahony  |  | Sheet<br>1/1                               |   |
| Depth<br>(m)                         | Sample / Tests | Water<br>Depth<br>(m) | Field Records              | Level<br>(mOD) | Depth<br>(m)<br>(Thickness)   | D  | escription   | Legend Nater                               |   |
|                                      |                |                       |                            | 19.97          | -<br>-<br>-<br>-<br>-<br>-<br>-<br>-<br>-<br>-<br>-<br>-<br>-<br>-<br>-<br>-<br>-<br>-<br>- | CONCRETE  MADE GROUND: Brown s Clay with rare cobble and mortar and organic matter | slightly sandy slightly gravell<br>occasional fragments of red   | y<br>brick,                                |   |
| 1.20                                 | В              |                       | Water strike(1) at 1.70m   | 19.07<br>18.87 | (0.20)<br>1.30<br>(0.40)  | Firm grey brown silty sligh with occasional subangula                              | ightly sandy slightly gravelly r to subrounded cobbles.  tty sandy slightly gravelly CL r to subrounded cobbles.  avelly CLAY with occasional cobbles. | AY 0. 10 0 0 0 0 0 0 0 0 0 0 0 0 0 0 0 0 0 | I |
| 2.00                                 | В              |                       |                            | 17.57          |   | Terminated 2.6m BGL dt collapse. Complete at 2.60m                                 |  | 6 - 10 - 10 - 10 - 10 - 10 - 10 - 10 - 1   |   |
| Plan .                               |                | ٠                     |                            |                |   | Remarks  Groundwater encountered 1 Trial Pit sidewalls collapsing                  | .7m BGL in Trial Pit.  |  |   |
|                                      |                | •                     |                            |                |   | Trial Pit sidewalls collapsing<br>Trial Pit backfilled upon con                    | pletion.   |  |   |
|                                      |                |                       |                            |                |   |  |  |  |   |
|                                      |                |                       |                            |                |   |  |  |  |   |
|                                      |                |                       |                            |                |   | Scale (approx)   | Logged By  | Figure No.                                 |   |
|                                      |                |                       |                            |                |   | 1:25   | CCostigan  | 8656-04-19.TP5                             |   |

| GROUND       | Grou           | nd In                 | vestigatio<br>www.gii.i       |        | and I                            | Ltd   | Site  Bailey Gibson Site   |   |                      | Trial Pi<br>Numbe      | er         |
|--------------|----------------|-----------------------|-------------------------------|--------|----------------------------------|---|--|---|----------------------|------------------------|------------|
| Machine: Jo  |                | Dimens                |                               |        |                                  | <b>Level (mOD</b> )<br>20.69  | Client   |   | 8                    | Job<br>Numbe           |            |
|              |                | Locatio<br>71         | <b>n</b><br>3974 E 732787.4 N | I      | Dates<br>16                      | /05/2019  | Engineer Barrett Mahony  |   |                      | Sheet<br>1/1           |            |
| Depth<br>(m) | Sample / Tests | Water<br>Depth<br>(m) | Field Reco                    | ords   | Level<br>(mOD)                   | Depth<br>(m)<br>(Thickness)   | D  | escription  | ı                    | Legend                 | Water      |
| Plan         | B              |                       | Water strike(1) at            | 1.85m. | 20.49<br>20.39<br>19.79<br>18.99 | - (0.20) - (0.70) - (0.60) - (0.80) - (0.80) - (0.80) - (0.80) - (0.80) - (0.80) - (0.80) | REINFORCED CONCRET  MADE GROUND: Grey br Gravel with fragments of b Firm brown grey slightly so rare subangular to subrou  Firm to stiff grey brown slightly so with occasional subangular | own black slightly sandy clabitumen and redbrick.  andy slightly gravelly CLAY with the complete sandy slightly gravelly in to subrounded cobbles.  It is sandy slightly gravelly CL o subrounded cobbles and red to boulder. | with .               |                        | <b>∑</b> 1 |
|              |                |                       |                               |        |                                  | .   | Scale (approx)   | Logged By  CCostigan  | <b>Figure</b> 8656-0 | <b>No.</b><br>04-19.TF | P6         |

| GROUND<br>IRELAND                       | Grou           | nd In                 | vestigati<br>www.gii        | ons Irel<br>i.ie | land                             | Ltd                         | Site Bailey Gibson Site                                  |   |  | Trial Pit<br>Number<br>TP07 |   |
|---|----------------|-----------------------|-----------------------------|------------------|----------------------------------|-----------------------------|--|---|--|-----------------------------|---|
| Machine : JCB 3CX<br>Method : Trial Pit |                | Dimens                |                             |                  |                                  | <b>Level (mOD)</b><br>20.48 | Client   |   | I .  | Job<br>Number<br>8656-04-19 | • |
|   |                | Locatio<br>71         | <b>n</b><br>4006.4 E 732790 | .5 N             | Dates<br>16                      | /05/2019                    | Engineer Barrett Mahony                                  |   |  | Sheet<br>1/1                |   |
| Depth<br>(m)                            | Sample / Tests | Water<br>Depth<br>(m) | Field Re                    | cords            | Level<br>(mOD)                   | Depth<br>(m)<br>(Thickness) | D  | escription  | L  | .egend Nate                 |   |
| 0.60<br>1.20<br>2.50                    | В              |                       | Water strike(1) a           | at 1.80m.        | 20.28<br>19.98<br>19.68<br>17.98 |                             | Firm grey brown mottled s<br>CLAY with occasional sub-   | ghtly sandy slightly gravelly Continued in the sandy slightly gravelly gravelly continued to subrounded cobble in the sandy slightly gravelly CL. In to subrounded cobbles. | velly so |                             |   |
|   |                | •                     |                             | ٠                |                                  | •                           | Groundwater encountered 1 Trial Pit sidewalls collapsing | 1.0m BGL.   |  |                             |   |
|   |                | •                     |                             | •                |                                  | •                           | Trial Pit backfilled upon com                            | рієпоп.   |  |                             |   |
|   |                | •                     |                             | •                |                                  | •                           |  |   |  |                             |   |
|   |                |                       |                             |                  |                                  |                             |  |   |  |                             |   |
|   |                |                       |                             |                  |                                  |                             | Peale (annument  | Lawred Pro  | Cia  |                             | 1 |
|   |                |                       |                             |                  |                                  |                             | Scale (approx)<br>1:25                                   | Logged By  CCostigan  | <b>Figure</b> 8656-0                         | <b>NO.</b><br>4-19.TP7      |   |

| RELAND<br>A  | Grou           | ınd In                |          | gatic<br>w.gii. |            | eland Ltd      |                                 |             | Site  Bailey Gibson Site   |   |        | Trial Pit<br>Number<br>TP08  |   |  |
|--------------|----------------|-----------------------|----------|-----------------|------------|----------------|---------------------------------|-------------|--|---|--------|--|---|--|
| Machine: J   |                | Dimens                |          |                 |            |                | <b>Level (mOl</b><br>21.68      | D)          | Client   |   |        | Job<br>Number<br>8656-04-19  | 9 |  |
|              |                | Locatio               | n        |                 |            | Dates<br>17    | //05/2019                       |             | <b>Engineer</b><br>Barrett Mahony  |   |        | Sheet<br>1/1   |   |  |
| Depth<br>(m) | Sample / Tests | Water<br>Depth<br>(m) | F        | ield Rec        | ords       | Level<br>(mOD) | Depth<br>(m)<br>(Thicknes       | s)          | D  | escription  |        | Legend to A  | ; |  |
|              |                |                       |          |                 |            | 21.58          | - (0.10<br>- 0.10               | ))<br> <br> | TOPSOIL: Brown slightly s<br>rootlets.   | andy slightly gravelly Clay                                   | with   |  |   |  |
|              |                |                       |          |                 |            |                | (0.60                           | 0)          | MADE GROUND: Brown be gravelly Clay with occasion ceramic.                                   | olack slightly sandy slightly<br>nal fragments of red brick a | nd     |  |   |  |
|              |                |                       |          |                 |            | 20.98          | 0.70                            | 0           | Firm grey brown mottled s  | lightly sandy slightly gravell<br>r to subrounded cobbles.    | у      | 0 · 0 · 0 · 0 · 0 · 0 · 0 · 0 · 0 · 0 ·                              |   |  |
|              |                |                       |          |                 |            |                | (0.40                           | ))          | OLAT WITHER SUBURGUE   | to subrounded cobbles.  |        | 0 0 0 0 0 0 0 0 0 0 0 0 0 0 0 0 0 0 0                                |   |  |
| 1.30         | В              |                       |          |                 |            | 20.58          | - 1.10<br>-<br>-<br>-<br>-      | 0           | Firm to stiff grey brown mogravelly CLAY with occasion cobbles.                              | ottled slightly sandy slightly<br>onal subangular to subroun  | ded    | 0 0 0 0 0 0 0 0 0 0 0 0 0 0 0 0 0 0 0                                |   |  |
|              |                |                       |          |                 |            |                | (0.80                           | 0)          |  |   |        |  |   |  |
|              |                |                       |          |                 |            | 19.78          |                                 | 0           | Stiff grey brown mottled sli<br>CLAY with occasional subs                                    | ghtly sandy slightly gravelly<br>angular to subrounded cobb   | oles.  | 6 0 0 0 0 0 0 0 0 0 0 0 0 0 0 0 0 0 0 0                              |   |  |
|              |                |                       |          |                 |            |                | -<br>-<br>-<br>(0.90            | 0)          |  |   |        | 0 0 0 0 0 0 0 0 0 0 0 0 0 0 0 0 0 0 0                                |   |  |
|              |                |                       | Water st | rike(1) at      | t 2 80m    | 18.88          | -                               |             | Stiff dark grey slightly sand  | dy slightly gravelly CLAY wit<br>prounded cobbles and rare    | h      | 0.0.0<br>6.0.0<br>0.0.0<br>0.0.0<br>6.0.0<br>0.0.0<br>0.0.0<br>0.0.0 | 1 |  |
| 2.90         | В              |                       | water st | ine(i) ai       | . Z.00III. | 18.68          | 3.00                            | 0           | frequent subangular to subboulder.  Refusal at 3.0m BGL due Complete at 3.00m                |   |        |  |   |  |
|              |                |                       |          |                 |            |                | -<br>-<br>-<br>-<br>-<br>-<br>- |             |  |   |        |  |   |  |
|              |                |                       |          |                 |            |                | _<br>_<br>_<br>_                |             |  |   |        |  |   |  |
| Plan .       |                |                       |          |                 |            |                |                                 |             | emarks   |   |        |  | - |  |
|              |                |                       |          |                 |            |                |                                 | T           | Groundwater encountered 2<br>Trial Pit sidewalls collapsing<br>Trial Pit backfilled upon com | .8m BGL in Trial Pit.<br>1.6m BGL.<br>pletion.                |        |  |   |  |
|              |                |                       |          |                 |            |                |                                 |             |  |   |        |  |   |  |
|              |                |                       |          |                 |            |                |                                 |             |  |   |        |  |   |  |
|              |                |                       |          |                 |            |                |                                 |             |  |   |        |  |   |  |
|              |                |                       |          |                 |            |                |                                 | Sc          | cale (approx)  | Logged By   | Figure | No.  |   |  |
|              |                |                       |          |                 |            |                |                                 |             | 1:25   | CCostigan   | 8656-  | 04-19.TP8  |   |  |

| GROUND       | Grou           | nd In                 | vestigati<br>www.gii        |           | land l                           | Ltd                         | Site<br>Bailey Gibson Site                        |                                    |                      | Trial Pit<br>Number<br>TP09 |   |
|--------------|----------------|-----------------------|-----------------------------|-----------|----------------------------------|-----------------------------|---|------------------------------------|----------------------|-----------------------------|---|
| Machine: J   |                | Dimens                |                             |           |                                  | <b>Level (mOD)</b><br>20.07 | Client  |                                    | 8                    | Job<br>Number<br>8656-04-19 |   |
|              |                | Locatio<br>71         | <b>n</b><br>4085.8 E 732840 | .8 N      | Dates<br>17                      | //05/2019                   | Engineer<br>Barrett Mahony                        |                                    |                      | Sheet<br>1/1                |   |
| Depth<br>(m) | Sample / Tests | Water<br>Depth<br>(m) | Field Re                    | cords     | Level<br>(mOD)                   | Depth<br>(m)<br>(Thickness) | D   | escription                         | ı                    | Legend b                    |   |
| Plan         | B              |                       | Water strike(1) a           | at 1.70m. | 19.87<br>19.67<br>18.97<br>18.57 | •                           | MADE GROUND: Brown be gravelly Clay with occasion | .7m BGL in Trial Pit.<br>1.3m BGL. | with :               |                             | 1 |
|              |                |                       |                             |           |                                  |                             | Scale (approx)                                    | Logged By  CCostigan               | <b>Figure</b> 8656-0 | <b>No.</b><br>04-19.TP9     | _ |

| GROUND       | Grou           | nd In                 | vestigati<br>www.gi |           | land l                           | Ltd                         | Site  Bailey Gibson Site  Trial F Numb TP1   |   |                      |                          |
|--------------|----------------|-----------------------|---------------------|-----------|----------------------------------|-----------------------------|--|---|----------------------|--------------------------|
| Machine : J  | CB 3CX         | Dimens                |                     |           | Ground                           | Level (mOD)                 | Client   |   |                      | Job                      |
| Method : ⊤   | rial Pit       |                       |                     |           |                                  | 21.06                       |  |   |                      | <b>Number</b> 8656-04-19 |
|              |                | Locatio               | n                   |           | Dates                            |                             | Engineer   |   |                      | Sheet                    |
|              |                |                       | 4025.2 E 732750     | ).3 N     | 16                               | /05/2019                    | Barrett Mahony   |   |                      | 1/1                      |
| Depth<br>(m) | Sample / Tests | Water<br>Depth<br>(m) | Field Re            | cords     | Level<br>(mOD)                   | Depth<br>(m)<br>(Thickness) | D  | escription  | ı                    | Legend ja                |
| 1.20         | В              |                       | Water strike(1)     | at 2.10m. | 20.86<br>20.66<br>19.26<br>18.86 | (0.20) -                    | Firm to stiff grey brown slightly sa occasional subangular to soccasional subangular to social subangular to soccasional s | ilightly sandy slightly gravelly care fragments of redbrick.  ghtly sandy slightly gravelly Cr to subrounded cobbles.  Indy slightly gravelly CLAY with subrounded cobbles and rare to boulder. | ELAY (               |                          |
| Plan .       |                | •                     |                     |           |                                  | •                           | Remarks Groundwater encountered 2  | 1m RCI in Trial Dit   |                      |                          |
|              |                |                       |                     |           |                                  |                             | Trial Pit sidewalls are stable Trial Pit backfilled upon com   | •   |                      |                          |
|              |                |                       |                     |           |                                  |                             |  |   |                      |                          |
|              |                |                       |                     |           |                                  |                             |  |   |                      |                          |
|              |                |                       |                     |           |                                  |                             |  |   |                      |                          |
|              |                |                       |                     |           |                                  | .                           |  |   |                      |                          |
|              |                |                       |                     |           |                                  | S                           | Scale (approx)<br>1:25   |   | <b>Figure</b> 8656-0 | <b>No.</b><br>4-19.TP10  |

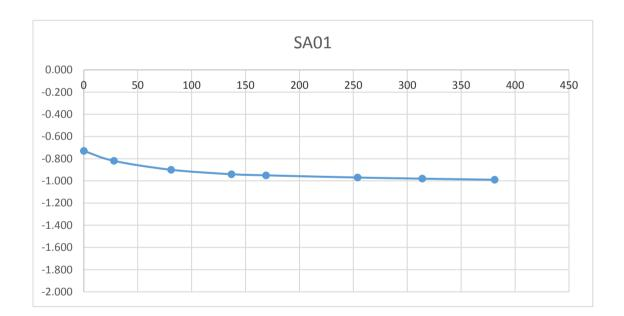
| GROUND<br>WEELGARDS<br>IRELAND | Grou           | nd In                 | vestiga<br>www.          | ations Ire    | land l         | Ltd  | Site  Bailey Gibson Site   |   |        | Trial Pi<br>Numbe        | er    |
|--------------------------------|----------------|-----------------------|--------------------------|---------------|----------------|--|--|---|--------|--------------------------|-------|
| Machine: Jo                    |                | Dimens                |                          | <u> </u>      |                | Level (mOD)<br>20.52   | Client   |   |        | Job<br>Numbe<br>8656-04- |       |
|                                |                | Locatio<br>71         | <b>n</b><br>4078.6 E 732 | 802.7 N       | Dates<br>17    | //05/2019  | Engineer Barrett Mahony  |   |        | Sheet<br>1/1             |       |
| Depth<br>(m)                   | Sample / Tests | Water<br>Depth<br>(m) | Field                    | Records       | Level<br>(mOD) | Depth<br>(m)<br>(Thickness   | D  | escription  |        | Legend                   | Water |
| 1.30<br>2.30                   | В              | ·                     |                          | (1) at 1.90m. | 19.52<br>19.02 | - (0.20) - (0.20) - (0.80) - (0.50) - (0.50) - (0.70) - (0.30) - (0.30) - (0.30) - (0.30) - (0.50) - (0.50) - (0.70) - ( | CONCRETE  MADE GROUND: Brown is gravelly Clay with occasion  Soft to firm grey brown mogravelly CLAY with rare sufficient occasional subangular to sufficient subangular to suban | black slightly sandy slightly nal fragments of red brick.  bittled slightly sandy slightly subangular to subrounded cot ghtly gravelly CLAY with subrounded cobbles.  dy slightly gravelly CLAY with brounded cobbles.  Lee to continual sidewall | obles. |                          | ∑1    |
|                                |                |                       |                          |               |                |  |  |   |        |                          |       |
|                                |                |                       |                          |               |                | •  | Scale (approx)   | Logged By  CCostigan  | Figure | <b>No.</b><br>04-19.TP   |       |
|                                |                |                       |                          |               |                |  | 1.20   | Cosugan   | 0000-0 | ) <del>-1</del> -18.1P   | 1.1   |

# **APPENDIX 3** – Soakaway Test Results

SA01 Soakaway Test to BRE Digest 365 Trial Pit Dimensions: 2.0m x 0.25m 2.0m (L x W x D)

| Date       | Time | Water level<br>(m bgl) |
|------------|------|------------------------|
| 16/05/2019 | 0    | -0.730                 |
| 16/05/2019 | 28   | -0.820                 |
| 16/05/2019 | 81   | -0.900                 |
| 16/05/2019 | 137  | -0.940                 |
| 16/05/2019 | 169  | -0.950                 |
| 16/05/2019 | 254  | -0.970                 |
| 16/05/2019 | 314  | -0.980                 |
| 16/05/2019 | 381  | -0.990                 |
|            |      |                        |

|             |              | *Soakaway failed - P | it backfilled |         |
|-------------|--------------|----------------------|---------------|---------|
| Start depth | Depth of Pit | Diff                 | 75% full      | 25%full |
| 0.73        | 2.000        | 1.270                | 1.0475        | 1.6825  |





### **APPENDIX 4** - Borehole Records

| RELAND   | Grou   | nd In                  |                             | gations Ire<br>w.gii.ie  | land l         | Ltd                        | Site Bailey Gibson Site  | Borehole<br>Number<br>BH02   |        |
|--|--|------------------------|-----------------------------|--|----------------|----------------------------|--|--|--------|
| Machine: D                                     | ando 2000<br>able Percussion   |                        | <b>Diamete</b><br>0 mm to 3 | r  |                | Level (mOD                 | Client   | Job<br>Number<br>8656-04-19  | -<br>) |
|  |  | Locatio                |                             | 732849.1 N   | Dates<br>06    | /06/2019                   | Engineer Barrett Mahony  | Sheet<br>1/1   | _      |
| Depth<br>(m)                                   | Sample / Tests   | Casing<br>Depth<br>(m) | Water<br>Depth<br>(m)       | Field Records  | Level<br>(mOD) | Depth<br>(m)<br>(Thickness | Description  | Legend Nater   |        |
| 0.50<br>1.00-1.45<br>1.00<br>2.00-2.45<br>2.00 | B SPT(C) N=9 B SPT(C) N=7 B  |                        |                             | 1,2/2,2,2,3<br>1,1/2,1,2,2<br>Water strike(1) at<br>2.10m, rose to | 19.86          | (0.20)                     | CONCRETE  MADE GROUND: Brown slightly sandy slightly gravelly Clay with rare cobble and rare fragments of redbrick.  Soft to firm grey brown slightly sandy slightly gravelly CLAY with occasional subangular to subrounded cobbles. | \$\frac{1}{2} \frac{1}{2} \fra | 1      |
| 3.00-3.30                                      | SPT(C) 50/150<br>B   |                        |                             | 1.80m in 20 mins. 4,7/25,25  | 17.56          | 2.50                       | Stiff to very stiff dark grey slightly sandy slightly gravelly CLAY with occasional subangular to subrounded cobbles and rare boulder.  Refusal at 3.3m due to boulder/rock.  Complete at 3.30m                                      | - U U U U U U U U U U U U U U U U U U U  |        |
| Borehole ba                                    | or encountered at 2.1<br>ckfilled upon comple<br>om 3.30m to 3.30m f | tion.                  |                             |  |                |                            | Scale (approx)  1:50  Figure N 8656-0-   | Logged By  CCostigan  No. 4-19.BH02  |        |

| GROUND            |  | Grou                     | nd In                  |                                  | gations Ire<br>w.gii.ie  | land l         | Ltd                      |                       | Site Bailey Gibson Site  |  | Ni         | orehole<br>umber<br>BH03 |
|-------------------|--|--------------------------|------------------------|----------------------------------|--|----------------|--------------------------|-----------------------|--|--|------------|--------------------------|
| Method : C        | Beretta T44<br>Cable Percu                 | ıssion                   | 20                     | Diamete<br>0 mm to 3<br>mm to 9. | 3.70 m   | Ground         | <b>Level (r</b><br>20.00 | mOD)                  | Client   |  |            | ob<br>umber<br>56-04-19  |
|                   | vith Rotary (<br>ollow on                  | Core                     | Locatio<br>71          |                                  | 732837.3 N   |                | 5/06/2019<br>5/06/2019   |                       | Engineer Barrett Mahony  |  | Sh         | 1/1                      |
| Depth<br>(m)      | Sample                                     | / Tests                  | Casing<br>Depth<br>(m) | Water<br>Depth<br>(m)            | Field Records  | Level<br>(mOD) | Dep<br>(m<br>(Thicki     | oth<br>1)<br>ness)    | Description  | Legend   | Water      | Instr                    |
| 0.50              | В  |                          |                        |                                  |  | 19.70          |                          | 0.30)<br>0.30         | CONCRETE  MADE GROUND: Brown slightly sandy slightly gravelly Clay with rare cobble and rare fragments of redbrick.  |  |            |                          |
| 1.00<br>1.00-1.45 | B<br>SPT(C)                                | N=9                      |                        |                                  | 1,1/2,2,3,2  | 18.70          |                          | 1.30                  | Soft to firm grey dark brown slightly sandy slightly gravelly CLAY with occasional subangular to subrounded cobbles.   | 6 0 4<br>6 0 4   | <b>▼</b> 1 |                          |
| 2.00<br>2.00-2.45 | B<br>SPT(C)                                | N=8                      |                        |                                  | 1,1/2,2,2,2<br>Water strike(1) at<br>2.10m, rose to<br>1.70m in 20 mins. | 17.50          |                          | 2.50                  | Firm grey dark brown slightly sandy slightly gravelly CLAY with occasional subangular to subrounded cobbles and rare boulder.  | 6 7 4 5<br>6 7 4 5<br>6 7 4 5<br>6 7 4 5<br>6 7 6<br>6 7 6<br>6 7 6<br>6 7 7 7 | ∇1         |                          |
| 3.00<br>3.00-3.45 | B<br>SPT(C)                                | N=10                     |                        |                                  | 2,3/2,2,3,3  |                | (                        | 1.10)                 | subjounded copples and rare pounder.   |  |            |                          |
| 3.60              | <b>TCR</b> 90                              | SCR<br>0                 | RQD<br>0               | FI<br>NI                         |  | 16.40<br>15.80 | = ((                     | 3.60<br>0.60)<br>4.20 | OVERBURDEN: Poor recovery - recovery consists of: Black gravelly slightly sandy CLAY. Driller's Notes: Black boulder CLAY (Very Stiff)  Weak fine grained thinly laminated calcareous MUDSTONE. Distinctly weathered with occasional residual bands  |  |            |                          |
| 5.20              |  |                          |                        |                                  |  | 14.80          |                          | 1.00)<br>5.20         | 3.70-5.20m BGL: Mostly Non Intact  Weak to medium strong fine grained thinly laminated dark grey calcareous MUDSTONE with occasional calcite veining and pyrite specs.   |  |            |                          |
| 6.50              | 100  | 67                       | 32                     | 9                                |  | 13.50          |                          | 1.30)<br>6.50         | Partially to distinctly weathered with clay on fracture surfaces  5.20-6.50m BGL - F1: Very closely to medium spaced, subhorizontal to 10 degrees, planar smooth   |  |            |                          |
| 6.50<br>6.70      | 100  | 79                       | 55                     | NI                               |  | 13.10          | F `                      | 0.40)<br>6.90         | Medium strong fine grained LIMESTONE with occasional calcite veining. Distinctly weathered to destructured 6.50-6.70m BGL - Mostly Non Intact  Weak fine grained calcareous MUDSTONE. Distintly weathered with clay staining on fracture surfaces, occasional specs of pyrite and residual |  |            |                          |
| 8.20              | 100  |                          | 33                     | 21                               |  |                |                          | 2.80)                 | bands 6.70-9.70m BGL - F1: Very closely to medium  |  |            |                          |
| 0.20              | 100  | 100                      | 72                     |                                  |  |                |                          | 2.00)                 | spaced, subhorizontal to 10 degrées, planar<br>smooth  |  |            |                          |
| 9.70              |  |                          |                        |                                  |  | 10.30          |                          | 9.70                  | Complete at 9.70m  |  |            |                          |
| Rotary Core       | e follow on f<br>ed standpipe<br>sh cover. | rom 3.60r<br>e installed | n BGL<br>l from 4.00   | om to 1.0                        | e percussion drilling<br>0m with pea gravel su                           | urround, pl    | ain pipe                 | instal                | led from 1.00m to ground level with bentonite  | Scale (approx)  1:50  Figure N 8656-04   | CC         | Digged<br>y<br>C & PC    |

| GROUND   |  | Groui                    | nd In                  |                           | gations Ire<br>w.gii.ie  | land           | Ltd                         | Site Bailey Gibson Site  |  | N          | orehole<br>umber<br>3H04 |
|--|--|--------------------------|------------------------|---------------------------|--|----------------|-----------------------------|--|--|------------|--------------------------|
| Method : C   | Beretta T44<br>Cable Percu             | ıssion                   | 20                     | Diamete 0 mm to 3 mm to 8 | 3.30 m   |                | <b>Level (mOD)</b><br>20.81 | Client   |  | N          | ob<br>umber<br>56-04-19  |
|  | vith rotary c<br>n                     | ore lollow               | Locatio<br>71          |                           | 32819.7 N  | Dates<br>07    | //06/2019                   | Engineer Barrett Mahony  |  | SI         | heet<br>1/1              |
| Depth<br>(m)   | Sample                                 | / Tests                  | Casing<br>Depth<br>(m) | Water<br>Depth<br>(m)     | Field Records  | Level<br>(mOD) | Depth<br>(m)<br>(Thickness) | Description  | Legend   | Water      | Instr                    |
| 0.50   | В                                      | N. O                     |                        |                           | 444004   | 20.61          | (0.20)                      | CONCRETE  MADE GROUND: Brown slightly sandy slightly gravelly Clay with rare cobble and rare fragments of redbrick.  |  |            |                          |
| 2.00   | SPT(C)                                 |                          |                        |                           | 1,1/1,2,2,1  Water strike(1) at 1.80m, rose to 1.50m in 20 mins. | 19.51<br>18.71 | 1.30                        | Soft to firm brown slightly sandy slightly gravelly CLAY with occasional subangular to subrounded cobbles.  Firm grey dark brown slightly sandy slightly   | 0 10 0 0 0 0 0 0 0 0 0 0 0 0 0 0 0 0 0           | <b>▼</b> 1 |                          |
| 2.00-2.45<br>3.00<br>3.00-3.30   | SPT(C)  B SPT(C)                       |                          |                        |                           | 1,2/2,3,2,2<br>5,6/11,39   | 17.81          | (0.90)                      | gravelly CLAY with occasional subangular to subrounded cobbles.  Stiff dark grey slightly sandy slightly gravelly CLAY   | 6 7 4  |            |                          |
| 3.30   | TCR 50                                 | 38                       | <b>RQD</b> 30          | FI                        | 3,5,77,50  | 17.31          | 3.50                        | with occasional subangular to subrounded cobbles and rare boulder.  Medium strong fine grained thinly laminated dark grey LIMESTONE. Partially weathered with calcite veining interbedded with a weak fine grained   |  |            |                          |
| 0.70   | 100                                    | 47                       | 33                     | 24                        |  |                |                             | calcareous Mudstone 3.50-6.30m BGL - F1: Very closely to medium spaced, 25 to 45 degrees, undulose rough to stepped  |  |            |                          |
| 5.20   | 100                                    | 58                       | 53                     |                           |  | 14.51          | 6.30                        |  |  |            |                          |
| 6.30<br>6.60<br>6.70   |  |                          |                        | NI<br>5                   |  | 14.51          | - 6.30                      | Weak fine grained thinly laminated calcareous MUDSTONE interlaminated with a medium strong fine grained thinly laminated grey LIMESTONE. Distinctly weathered with calcite veining, pyritic concretions and residually weathered bands. 6.30-6.60m BGL - Mostly Non Intact |  |            |                          |
| 7.50<br>7.80   | 100                                    | 78                       | 71                     | NI<br>2                   |  |                | (2.50)                      | 6.60-8.20m BGL - F1: Closely to medium spaced, 10 to 30 degrees, planar smooth 7.50-7.80m BGL - Mostly Non Intact  |  |            |                          |
| 8.20<br>8.80   | 100                                    | 30                       | 0                      | NI                        |  | 12.01          | 8.80                        | 8.20-8.80m BGL - Mostly Non Intact  Complete at 8.80m  |  |            |                          |
|  |  |                          |                        |                           |  |                |                             |  |  |            |                          |
| Remarks<br>Groundwate<br>Rotary Core<br>50mm slotte<br>seal and flus<br>Chiselling fro | follow on f<br>d standpip<br>sh cover. | rom 3.30n<br>e installed | n BGL<br>from 3.50     | om to 1.0                 |  | ırround, pl    | ain pipe insta              | lled from 1.00m to ground level with bentonite   | Scale<br>(approx)<br>1:50<br>Figure N<br>8656-04 | CC         | c & PC                   |

| RELAND  | Grou   | nd In                  |                             | gations Ire<br>w.gii.ie  | land l                           | Ltd                         | Site  Bailey Gibson Site  | Boreh<br>Number          | er         |
|---|--|------------------------|-----------------------------|--|----------------------------------|-----------------------------|---|--------------------------|------------|
| Machine: D  | ando 2000<br>Cable Percussion  |                        | <b>Diamete</b><br>0 mm to 3 | -<br>1   |                                  | <b>Level (mOD)</b><br>20.33 | Client  | Job<br>Number<br>8656-04 | - 1        |
|   |  | Locatio<br>71          |                             | 732818.2 N   | Dates<br>07                      | /06/2019                    | Engineer Barrett Mahony   | Sheet<br>1/1             |            |
| Depth<br>(m)  | Sample / Tests   | Casing<br>Depth<br>(m) | Water<br>Depth<br>(m)       | Field Records  | Level<br>(mOD)                   | Depth<br>(m)<br>(Thickness) | Description   | Legend                   | Water      |
| 0.50<br>1.00-1.45<br>1.00<br>2.00<br>2.00-2.45<br>3.00-3.10<br>3.00 | B SPT(C) N=5 B SPT(C) N=7  SPT(C) 50*/100 50/0 B                     |                        |                             | 1,1/1,2,1,1  Water strike(1) at 1.80m, rose to 1.50m in 20 mins. 1,1/1,2,2,2  25,25/50 | 20.13<br>19.13<br>17.63<br>17.23 | (1.00)                      | CONCRETE  MADE GROUND: Brown slightly sandy slightly gravelly Clay with rare cobble and rare fragments of redbrick and concrete.  Soft to firm grey brown slightly sandy slightly gravelly CLAY with occasional subangular to subrounded cobbles.  Stiff dark grey slightly sandy slightly gravelly CLAY with occasional subangular to subrounded cobbles and rare boulder.  Refusal at 3.1m due to boulder.  Complete at 3.10m |                          | ▼1<br>- ▼1 |
| Borehole ba   | er encountered at 2.0<br>ckfilled upon comple<br>om 3.10m to 3.10m f | tion.                  |                             |  |                                  | <u>-</u>                    | Scale (approx)  1:50  Figure 8656-0   | CCostig                  | gan        |

| GROUND                                     |  | Groui                    | nd In                  | www.gii.ie  Diameter Ground Level ( |                                       |                |                       |                                  | Site  Bailey Gibson Site   |   | Νι                | orehole<br>umber<br>BH06     |
|--|--|--------------------------|------------------------|-------------------------------------|---------------------------------------|----------------|-----------------------|----------------------------------|--|---|-------------------|------------------------------|
| Method :                                   | Dando 2000<br>Beretta T44<br>Cable Percu                                 | ıssion                   | 20                     | Diamete<br>0 mm to 4<br>mm to 9.3   | 4.0 m                                 |                | <b>Level</b><br>20.48 | (mOD)                            | Client   |   |                   | ob<br>umber<br>56-04-19      |
|  | with rotary c  | ore lollow               | Locatio<br>71          |                                     | 732806.8 N                            |                | /06/20<br>8/06/20     |                                  | Engineer Barrett Mahony  |   |                   | 1/1                          |
| Depth<br>(m)                               | Sample   | / Tests                  | Casing<br>Depth<br>(m) | Water<br>Depth<br>(m)               | Field Records                         | Level<br>(mOD) | (Thic                 | epth<br>(m)<br>kness)            | Description  | Legend  | Water             | Instr                        |
| 0.50<br>1.00<br>1.00-1.45                  | B<br>SPT(C)  | N=10                     |                        |                                     | 1,2/3,3,2,2                           | 20.28          |                       | (0.20)<br>0.20<br>(1.00)         | CONCRETE  MADE GROUND: Brown slightly sandy slightly gravelly Clay with rare cobble and rare fragments of redbrick and concrete.  Firm grey brown slightly sandy slightly gravelly CLAY with occasional subangular to subrounded   | 6 0 0 0   |                   |                              |
| 2.00<br>2.00-2.45                          | B<br>SPT(C)  | N=8                      |                        |                                     | 1,1/1,1,3,3                           | 17.88          |                       | (1.40)                           | cobbles.  Stiff dark grey slightly sandy slightly gravelly CLAY with occasional subangular to subrounded cobbles.  |   |                   |                              |
| 3.00<br>3.00-3.45                          | B<br>SPT(C)  | N=27                     |                        |                                     | 5,8/7,5,7,8                           | 16.98          |                       | (0.90)                           | Very stiff dark grey slightly sandy slightly gravelly  | 0 0 0 0 0 0 0 0 0 0 0 0 0 0 0 0 0 0 0           |                   |                              |
| 4.00<br>4.00-4.00<br>4.00                  | <b>TCR</b> 74  | SCR<br>16                | RQD<br>0               | FI<br>NI                            | 25,25/50<br>B<br>SPT(C) 50*/0<br>50/0 | 16.48<br>16.08 | Ē                     | (0.50)<br>4.00<br>(0.40)<br>4.40 | CLÁY with occasional subangular to subrounded cobbles and rare boulder.  OVERBURDEN: Poor recovery - recovery consists of very stiff black slightly sandy slightly gravelly CLAY with some cobbles and boulder fragments:  Weak fine grained dark grey calcareous  |   |                   |                              |
| 5.10<br>5.90                               | 100  | 83                       | 55                     | 3<br>NI                             |                                       | 15.38          |                       | 5.10                             | MUDSTONE. Distinctly weathered 4.00-5.10m BGL: Mostly Non Intact  Strong fine grained thinly laminated dark grey LIMESTONE. Partially weathered with some calcite veining interbedded with a weak fine grained thinly laminated black calcareous MUDSTONE. Distinctly weathered with occasional pyrite specs and residual bands 5.10-5.90m BGL: F1: Closely to medium spaced, sub horizontal to 10 degrees, planar |   |                   |                              |
| 6.30                                       |  |                          |                        |                                     |                                       |                |                       | (2.10)                           | smooth<br>5.90-6.30m BGL: Mostly Non Intact  |   |                   |                              |
| 7.20                                       | 100  | 40                       | 40                     | 8                                   |                                       | 13.28          |                       | 7.20                             | 6.30-7.20m BGL: F1: Closely to medium spaced, subhorizontal to 10 degrees, planar smooth  Weak fine grained dark grey / black calcareous MUDSTONE. Distinctly weathered to residual with occasional pyrite specs   |   |                   |                              |
| 8.20                                       | 100  | 10                       | 10                     | NI                                  |                                       |                |                       | (2.50)                           | 7.20-9.70m BGL: Mostly Non Intact  |   |                   |                              |
| 9.70                                       |  |                          |                        |                                     |                                       | 10.78          |                       | 9.70                             | Complete at 9.70m  |   |                   |                              |
| Rotary Core<br>50mm slotte<br>seal and flu | ater encoun<br>e follow on f<br>ed standpip<br>ish cover.<br>rom 4.00m t | rom 4.00n<br>e installed | n BGL<br>from 4.00     | om to 1.0                           |                                       | ırround, pl    | ain pir               | pe instal                        | led from 1.00m to ground level with bentonite  | Scale<br>approx)<br>1:50<br>Figure N<br>8656-04 | CC<br><b>lo</b> . | Dgged<br>Y<br>C & PC<br>BH06 |

| GROUND<br>IRELAND   | Grou   | nd In                  | vesti<br>ww                 | gations Ire<br>w.gii.ie                | land l                                    | Ltd                         | Site Bailey Gibson Site  | Borehole<br>Number<br>BH07  |
|---|--|------------------------|-----------------------------|--|---|-----------------------------|--|-----------------------------|
| Machine: Da   | ando 2000<br>able Percussion                                       |                        | <b>Diamete</b><br>0 mm to 3 | •                                      |   | <b>Level (mOD)</b><br>20.73 | Client   | Job<br>Number<br>8656-04-19 |
|   |  | Locatio<br>71          |                             | 32768.1 N                              | Dates<br>07                               | /06/2019                    | Engineer Barrett Mahony  | Sheet<br>1/1                |
| Depth<br>(m)  | Sample / Tests   | Casing<br>Depth<br>(m) | Water<br>Depth<br>(m)       | Field Records                          | Level<br>(mOD)                            | Depth<br>(m)<br>(Thickness) | Description  | Kegend Fig. 1               |
| 0.50<br>1.00-1.45<br>1.00<br>2.00-2.45<br>2.00<br>3.00-3.18<br>3.00 | B  SPT(C) N=9  SPT(C) N=8  SPT(C) 50/25  B                         |                        |                             | 1,2/2,3,2,2<br>1,1/2,2,2,2<br>25,25/50 | 20.53<br>19.83<br>18.23<br>17.73<br>17.53 | (0.20)                      | TARMACADAM  MADE GROUND: Brown slightly sandy slightly gravelly Clay with rare cobble and rare fragments of redbrick.  Firm grey brown slightly sandy slightly gravelly CLAY with occasional subangular to subrounded cobbles.  Firm to stiff dark grey slightly sandy slightly gravelly CLAY with occasional subangular to subrounded cobbles.  Stiff dark grey slightly sandy slightly gravelly CLAY with occasional subangular to subrounded cobbles and rare boulders.  Refusal at 3.2m due to boulder.  Complete at 3.20m |                             |
| Borehole bad  | ater encountered in<br>ckfilled upon comple<br>om 3.20m to 3.20m f | tion.                  | r.                          |  |   | =<br>-<br>-<br>-<br>-<br>-  | Scale (approx)  1:50  Figure 8656-0  | CCostigan                   |

| RELAND                    | Grou  | nd In                  | vesti<br>ww           | gations Ire<br>w.gii.ie | land           | Ltd                         | Site  Bailey Gibson Site  |                                       | N     | orehole<br>umber<br>3H08 |
|---------------------------|---|------------------------|-----------------------|-------------------------|----------------|-----------------------------|---|---------------------------------------|-------|--------------------------|
| Machine: D                | Dando 2000<br>Cable Percussion                                      |                        | Diamete<br>0 mm to 2  | r                       |                | <b>Level (mOD)</b><br>21.68 | Client  |                                       | N     | ob<br>umber<br>56-04-19  |
|                           |   | Locatio                | n                     |                         | Dates<br>05    | /06/2019                    | Engineer Barrett Mahony   |                                       | SI    | heet<br>1/1              |
| Depth<br>(m)              | Sample / Tests  | Casing<br>Depth<br>(m) | Water<br>Depth<br>(m) | Field Records           | Level<br>(mOD) | Depth<br>(m)<br>(Thickness) | Description   | Legend                                | Water | Instr                    |
| 0.50<br>1.00-1.45<br>1.00 | B<br>SPT(C) N=12<br>B   |                        |                       | 2,2/2,3,3,4             | 21.48          | (1.00)                      | TOPSOIL: Brown slightly sandy slight  MADE GROUND: Brown slightly sandy slightly gravelly Clay with rare cobble and rare fragments of redbrick.  Firm to stiff grey brown slightly sandy slightly gravelly CLAY with occasional subangular to subrounded cobbles. | 0 0 0 0 0 0 0 0 0 0 0 0 0 0 0 0 0 0 0 |       |                          |
| 2.00-2.45<br>2.00<br>2.80 | SPT(C) N=17<br>B  |                        |                       | 1,1/1,2,6,8             | 19.38          | (0.50)                      | Stiff dark grey slightly sandy slightly gravelly CLAY with occasional subangular to subrounded cobbles and rare boulders.  Refusal at 2.80m due to boulder.   |                                       |       |                          |
| Remarks                   | rater encountered in  | Rorehole               |                       |                         |                |                             | Complete at 2.80m   | Scale<br>(approx)                     |       | ogged<br>Y               |
| Borehole ba               | dickfilled upon complete dipipe installed 2.8m om 2.80m to 2.80m to | etion.                 | rehole.<br>r.         |                         |                |                             |   | 1:50                                  |       | <b>y</b><br>Costigan     |
|                           |   |                        |                       |                         |                |                             |   | Figure N<br>8656-04                   |       | BH08                     |

# **Appendix IV (b)**

# Player Wills/Multi-Sport Playing Pitch Site Investigation Report

Bailey Gibson SHD SD06.IR/Rev0



Catherinestown House, Hazelhatch Road, Newcastle, Co. Dublin. D22 YD52

Tel: 01 601 5175 / 5176

Email: info@gii.ie Web: www.gii.ie

# Ground Investigations Ireland

Player Wills

**Barrett Mahony** 

Factual Ground Investigation Report

November 2020





Catherinestown House, Hazelhatch Road, Newcastle, Co. Dublin. D22 YD52

Tel: 01 601 5175 / 5176

Email: info@gii.ie Web: www.gii.ie

#### **DOCUMENT CONTROL SHEET**

| Project Title  | Player Wills                |
|----------------|-----------------------------|
| Engineer       | Barrett Mahony              |
| Project No     | 9748-07-20                  |
| Document Title | Ground Investigation Report |

| Rev. | Status | Author(s) | Reviewed By    | Approved<br>By | Office of Origin | Issue Date          |
|------|--------|-----------|----------------|----------------|------------------|---------------------|
|      |        |           |                |                |                  |                     |
| В    | Final  | A Browne  | D MagLochlainn | C Finnerty     | Dublin           | 12 November<br>2020 |

Ground Investigations Ireland Ltd. present the results of the fieldworks and laboratory testing in accordance with the specification and related documents provided by or on behalf of the client. The possibility of variation in the ground and/or groundwater conditions between or below exploratory locations or due to the investigation techniques employed must be taken into account when this report and the appendices inform designs or decisions where such variation may be considered relevant. Ground and/or groundwater conditions may vary due to seasonal, man-made or other activities not apparent during the fieldworks and no responsibility can be taken for such variation. The data presented and the recommendations included in this report and associated appendices are intended for the use of the client and the client's geotechnical representative only and any duty of care to others is excluded unless approved in writing.





#### **GROUND INVESTIGATIONS IRELAND**

Geotechnical & Environmental

Catherinestown House, Hazelhatch Road, Newcastle, Co. Dublin. D22 YD52

Tel: 01 601 5175 / 5176

Email: info@gii.ie Web: www.gii.ie

#### **CONTENTS**

| 1.0    | Preamble                             | 1 |
|--------|--------------------------------------|---|
| 2.0    | Overview                             | 1 |
| 2.1.   | Background                           | 1 |
| 2.2.   | Purpose and Scope                    | 1 |
| 3.0    | Subsurface Exploration               | 1 |
| 3.1.   | General                              | 1 |
| 3.2.   | Trial Pits                           | 2 |
| 3.3.   | Foundation Pits                      | 2 |
| 3.1.   | Insitu Plate Bearing Test            | 2 |
| 3.2.   | Window Sampling                      | 2 |
| 3.3.   | Rotary Boreholes                     | 2 |
| 3.4.   | Surveying                            | 3 |
| 3.5.   | Groundwater Monitoring Installations | 3 |
| 3.6.   | Variable Head Permeability Testing   | 3 |
| 3.7.   | Laboratory Testing                   | 4 |
| 3.1.   | Pump Testing                         | 4 |
| 4.0    | Ground Conditions                    | 5 |
| 4.1.   | General                              | 5 |
| 4.2.   | Groundwater                          | 6 |
| 4.3.   | Laboratory Testing                   | 6 |
| 4.3.1. | Geotechnical Laboratory Testing      | 6 |
| 4.3.1. | Chemical Laboratory Testing          | 6 |
| 4.3.1. | Environmental Laboratory Testing     | 7 |
| 4.3.1. | Rock Laboratory Testing              | 7 |
|        |                                      |   |





Geotechnical & Environmental

Catherinestown House, Hazelhatch Road, Newcastle, Co. Dublin. D22 YD52

Tel: 01 601 5175 / 5176

Email: info@gii.ie Web: www.gii.ie

#### **APPENDICES**

Appendix 1 Site Location Plan
Appendix 2 Trial Pit Records

Appendix 3 Foundation Pit Records
Appendix 4 Window Sample Records

Appendix 5 Plate Bearing Testing Results
Appendix 6 Rotary Core Borehole Records

Appendix 7 Laboratory Test Results
Appendix 8 Ground Water Monitoring

Appendix 9 Pump Test Results



#### 1.0 Preamble

On the instructions of Barret Mahony Consulting Engineers, a site investigation was carried out by Ground Investigations Ireland Ltd., between July and November 2020 at the site of the proposed Residential development at the site of the Player Wills Factory, Saint Catherine's, South Circular Road.

#### 2.0 Overview

#### 2.1. Background

It is proposed to construct new Apartment Complexes with associated services, basements, access roads and car parking at the proposed site. The site is currently occupied by derelict industrial buildings and is situated between the South Circular Road and Donore Avenue in the south of Dublin City. The proposed construction is envisaged to consist of conventional foundations and pavement make up with some local excavations for services and plant and basements.

#### 2.2. Purpose and Scope

The purpose of the site investigation was to investigate subsurface conditions utilising a variety of investigative methods in accordance with the project specification. The scope of the work undertaken for this project included the following:

- Visit project site to observe existing conditions
- Carry out 18 No. Trial Pits to a maximum depth of 3.20m BGL
- Carry out 2 No. Foundation Inspection Pits to determine existing foundation details
- Carry out 2 No. Plate Bearing Test to determine the subgrade modulus
- Carry out 2 No. Window Sample Boreholes to recover soil samples
- Carry out 4 No. Rotary Core Boreholes to a maximum depth of 10.40m BGL
- Installation of 3 No. Groundwater monitoring wells
- Installation of 1 No Pump Test Well
- Geotechnical & Environmental Laboratory testing
- Report with recommendations

#### 3.0 Subsurface Exploration

#### 3.1. General

During the ground investigation a programme of intrusive investigation specified by the Consulting Engineer was undertaken to determine the sub surface conditions at the proposed site. Regular sampling and insitu testing was undertaken in the exploratory holes to facilitate the geotechnical descriptions and to enable laboratory testing to be carried out on the soil samples recovered during excavation and drilling.

The procedures used in this site investigation are in accordance with Eurocode 7 Part 2: Ground Investigation and testing (ISEN 1997 – 2:2007) and B.S. 5930:2015.

#### 3.2. Trial Pits

The trial pits were excavated using a JCB 3CX excavator at the locations shown in the exploratory hole location plan in Appendix 1. The locations were checked using a CAT scan to minimise the potential for encountering services during the excavation. The trial pits were sampled, logged and photographed by a Geotechnical Engineer/Engineering Geologist prior to backfilling with arisings. Notes were made of any services, inclusions, pit stability, groundwater encountered and the characteristics of the strata encountered and are presented on the trial pit logs which are provided in Appendix 2 of this Report.

#### 3.3. Foundation Pits

The foundation inspection pits were excavated at the locations shown in the exploratory hole location plan in Appendix 1. The exposed foundations were logged and sketched prior to backfilling and reinstatement. The logs and sketches are provided in Appendix 3 of this Report.

#### 3.1. Insitu Plate Bearing Test

The plate bearing tests were carried out using a 450mm diameter plate at the locations shown on the site plan in Appendix 1. The plate was loaded in increments using a hydraulic jack and an excavator to provide a reaction and the displacement was monitored in accordance with BS1377 Part 9 using independently mounted digital strain gauges. The constrained modulus and equivalent CBR are calculated in accordance with HD29/75 and are provided on the test reports in Appendix 4 of this Report.

#### 3.2. Window Sampling

The window sampling was carried out at the locations shown in the location plan in Appendix 1 using a Tecopsa SPT Tec 10 percussion drilling rig. The window sampling consists of a 1m long steel tube with a cutting edge and an internal plastic liner which is mechanically driven into the ground utilising a 50kg weight falling a height of 500mm. Upon completion of the 1m sample, the tube is withdrawn and the plastic liner removed and sealed for logging and sub sampling by a Geotechnical Engineer/Engineering Geologist. The tube is replaced in the borehole and a subsequent 1m sample can be recovered. Occasionally outer casing or a reduced diameter tube is utilised to enable the window sample to progress in difficult drilling conditions. Geotechnical or environmental soil samples can be recovered from each of the liners following logging. The window sample records are provided in Appendix 5 of this Report.

#### 3.3. Rotary Boreholes

The rotary coring was carried out by a track mounted T44 Beretta rig at the locations shown on the location plan in Appendix 1. The rotary boreholes were completed from the ground surface or alternatively, where

noted on the individual borehole log, from the base of the cable percussion borehole where a temporary liner was installed to facilitate follow-on rotary coring.

The T44 Beretta is equipped with rubber tracks which allow for short travel on pavement surfaces avoiding any damage to the surface. The T44 Beretta utilises a triple tube core barrel system operated using a wireline drilling process. The outer barrel is rotated by the drill rods and at its lower end, carries the coring bit. The inner barrel is mounted on a swivel so that it does not rotate during the process. The third barrel or liner is placed within the second one to retain the core intact and to preserve as much as possible the fabric of the drilling stratum. The core is cut by the coring bit and passes to the inner liner. The core is brought up to the surface within the inner barrel on a small diameter wire rope or line attached to the "overshoot" recovery tool which is then placed into a core box in order of recovery. A drilling fluid, typically air mist or water flush is passed from the surface through hollow drill rods to the drill bit, and is used to cool the drill bit. Temporary casing is used in some situations to support unstable ground or to seal off fissures or voids. It should be noted that the rotary coring can only achieve limited recovery in overburden, particularly granular or weakly cemented strata due to the flushing medium washing away the cohesive fraction during coring. The recovery achieved, where required is noted on the borehole logs and core photographs are provided to allow assessment of the core recovered. The rotary borehole logs are provided in Appendix 6 of this Report.

#### 3.4. Surveying

The exploratory hole locations have been recorded using a Geomax Zenith System which records the coordinates and elevation of the locations to ITM or Irish National Grid as required by the project specification. The coordinates and elevations are provided on the exploratory hole logs in the appendices of this Report.

#### 3.5. Groundwater Monitoring Installations

Groundwater Monitoring Installation were installed upon the completion of the boreholes to enable sampling and the determination of the equilibrium groundwater level. The typical groundwater monitoring installation consists of a 50mm HDPE slotted pipe with a pea gravel response zone and bentonite seal installed to the Engineers specification. Where required the standpipe is sealed with a gas tap and finished with a durable steel cover fixed in place with a concrete surround. The installation details are provided on the exploratory hole logs in the appendices of this Report.

#### 3.6. Variable Head Permeability Testing

Rising head permeability testing was carried out in the boreholes or standpipes as requested to determine the permeability of the ground. The initial water level was recorded where possible, or the base of the borehole test zone used where no groundwater was encountered. The casing is cleaned out and wither retracted or left flush with the base of the borehole and the hole filled with water from a bowser to ground level and the drop-in water level was recorded at regular intervals. The recorded test data was interpreted

to calculate the permeability value based on the methods outlined in B.S. 5930:2015 and IS EN ISO 22282-2:2012. The results of this testing are provided in Appendix 7 of this Report.

#### 3.7. Laboratory Testing

Samples were selected from the exploratory holes for a range of geotechnical and environmental testing to assist in the classification of soils and to provide information for the proposed design.

Environmental & Chemical testing as required by the specification, including the pH and sulphate testing was carried out by Element Materials Technology Laboratory in the UK

Geotechnical testing consisting of moisture content, Atterberg limits, Particle Size Distribution (PSD), hydrometer, tests were carried out in NMTL's Geotechnical Laboratory in Carlow.

Rock strength testing including Point Load (Is<sub>50</sub>) and Unconfined Compressive Strength (UCS) testing was carried out in PROSOILS Geotechnical Laboratory.

The results of the laboratory testing are included in Appendix 8 of this Report.

#### 3.1. Pump Testing

The pump test equipment was installed, and the test commenced on the 16<sup>th</sup> October 2020. The test was then run for 24 hrs of pumping from 8.00am on the 16<sup>th</sup> October 2020 to 13.50pm on the 17th October 2020. The pump test was completed by ADF Groundwater with the water levels monitored in the pump well and data loggers were installed in eight monitoring wells, MW1, MW2, MW3, CH01, CH03, BH11, BH14 and BH16 at intervals of five minutes during the test to provide groundwater response information.

The pump used during the test was a high volume low pressure submersible pump and was placed with a non-return valve at bottom of the pump well which due to the limited depth of the pump well enabled the water level to be drawn down to a depth of 9.70m below the ground level. The well was pumped at a rate of 324L/hr from 14.30pm on Friday the 16<sup>th</sup> October 2020. This rate was maintained with the water level in the pump well remaining constant.

A small drawdown of 0.32m was noted in the adjacent MW3 with only a 0.01m drop noted in MW2. The monitoring well in BH11 did not record any change during the test. The pump test data is included in Appendix 9 of this report.

#### 4.0 Ground Conditions

#### 4.1. General

The ground conditions encountered during the investigation are summarised below with reference to insitu and laboratory test results. The full details of the strata encountered during the ground investigation are provided in the exploratory hole logs included in the appendices of this report.

The sequence of strata encountered were variable across the site and are generally comprised;

- Topsoil/Surfacing
- Made Ground
- Granular Deposits
- Cohesive Deposits
- Bedrock

**TOPSOIL:** Topsoil was encountered in the majority of exploratory holes and was present to a maximum depth of 0.30m BGL. The exploratory holes around St. Teresa's Church encountered concrete surfacing was present typically to a depth of 0.10m BGL and Tarmacadam where present was 0.05m BGL.

**MADE GROUND:** Made Ground deposits were encountered beneath the Topsoil/Surfacing and were present to a depth varying between 0.40m and 3.90m BGL. These deposits were described generally as dark brown or brown mottled grey slightly sandy slightly gravelly CLAY with frequent cobbles and boulders and contained occasional fragments of concrete, red brick, glass and plastic.

At location TP01 and TP02 concrete foundations were encountered beneath the Made Ground at 1.60m and 1.70m BGL

**COHESIVE DEPOSITS:** Cohesive deposits were encountered beneath the Made Ground and were described typically as *brown slightly sandy gravelly CLAY with occasional cobbles and boulders* overlying a *stiff dark grey slightly sandy gravelly CLAY with occasional cobbles and boulders*. The secondary sand and gravel constituents varied across the site and with depth, with granular lenses occasionally present in the glacial till matrix. These deposits had some, occasional or frequent cobble and boulder content where noted on the exploratory hole logs.

**GRANULAR DEPOSITS:** The granular deposits were encountered in exploratory holes around the St Teresa's Church Grounds and were encountered within the cohesive deposits and were typically described as Grey brown clayey sandy subangular to subrounded fine to coarse GRAVEL with occasional cobbles or Grey clayey gravelly fine to medium SAND with occasional cobbles. The secondary sand/gravel and silt/clay constituents varied across the site and with depth while occasional or frequent cobble and boulder content also present where noted on the exploratory hole logs.

Based on the SPT N values the deposits are typically medium dense and become dense with depth. It should be noted that many of the trial pits where granular deposits or groundwater were encountered, experienced instability. This was described either as side wall spalling or as side wall collapse in the remarks section at the base of the trial pit logs

**BEDROCK**: The rotary core boreholes recovered Weak to Medium strong dark grey fine grained laminated LIMESTONE interbedded with weak black fine grained laminated Mudstone. This is typical of the Calp Formation, which is noted on the geological mapping to the east of the proposed site. Rare visible pyrite veins were noted during logging which are typically present within the Calp Limestone.

The depth to rock varies from 5.40m BGL in CH02 to a maximum of 7.80m BGL in CH01. The total core recovery is good, typically 100% with some of the uppermost runs dropping to 80 or 90%. The SCR and RQD both are relatively poor in the upper weathered zone, often recovered as non-intact, however both indices show an increase with depth in each of the boreholes.

#### 4.2. Groundwater

No groundwater was noted during the investigation however we would point out that these exploratory holes did not remain open for sufficiently long periods of time to establish the hydrogeological regime and groundwater levels would be expected to vary with the time of year, rainfall, nearby construction and other factors. For this reason, standpipes were installed in CH01 and CH03 to allow the equilibrium groundwater level to be determined. The groundwater monitoring from CH01and CH03, as well as historic ground water monitoring wells is included in Appendix 8 of this Report.

#### 4.3. Laboratory Testing

#### 4.3.1. Geotechnical Laboratory Testing

The geotechnical testing carried out on soil samples recovered generally confirm the descriptions on the logs with the primary constituent of the cohesive deposits found to be a CLAY of low to intermediate plasticity. The Particle Size Distribution tests confirm that generally the cohesive deposits are well-graded with percentages of sands and gravels ranging between 9.5% and 38.1% generally with fines contents of 35.4 to 60.2%.

The Particle Size Distribution tests confirm that generally the granular deposits are well-graded with percentages of sands/gravels and silt/clay typically between 23.7% and 30% with a gravel/sand content of typically 26% to 50.3%.

#### 4.3.1. Chemical Laboratory Testing

The pH and sulphate testing carried out indicate that pH results are near neutral and that the water soluble sulphate results is low when compared to the guideline values from BRE Special Digest 1:2005. The samples tested classify the soil as a Design Sulphate Level DS-1.

#### 4.3.1. Environmental Laboratory Testing

Environmental testing was carried out by OCM Environmental Consultants and the waste classification report is included under the cover of a sperate report by OCM Environmental Consultants

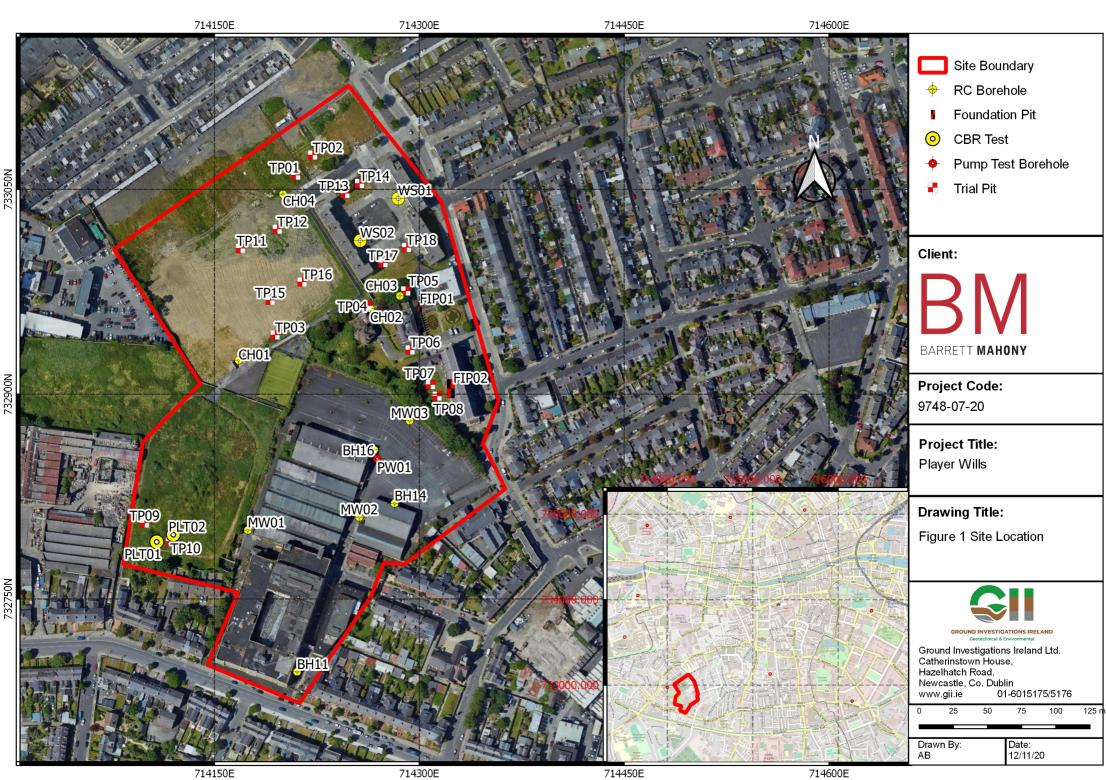
#### 4.3.1. Rock Laboratory Testing

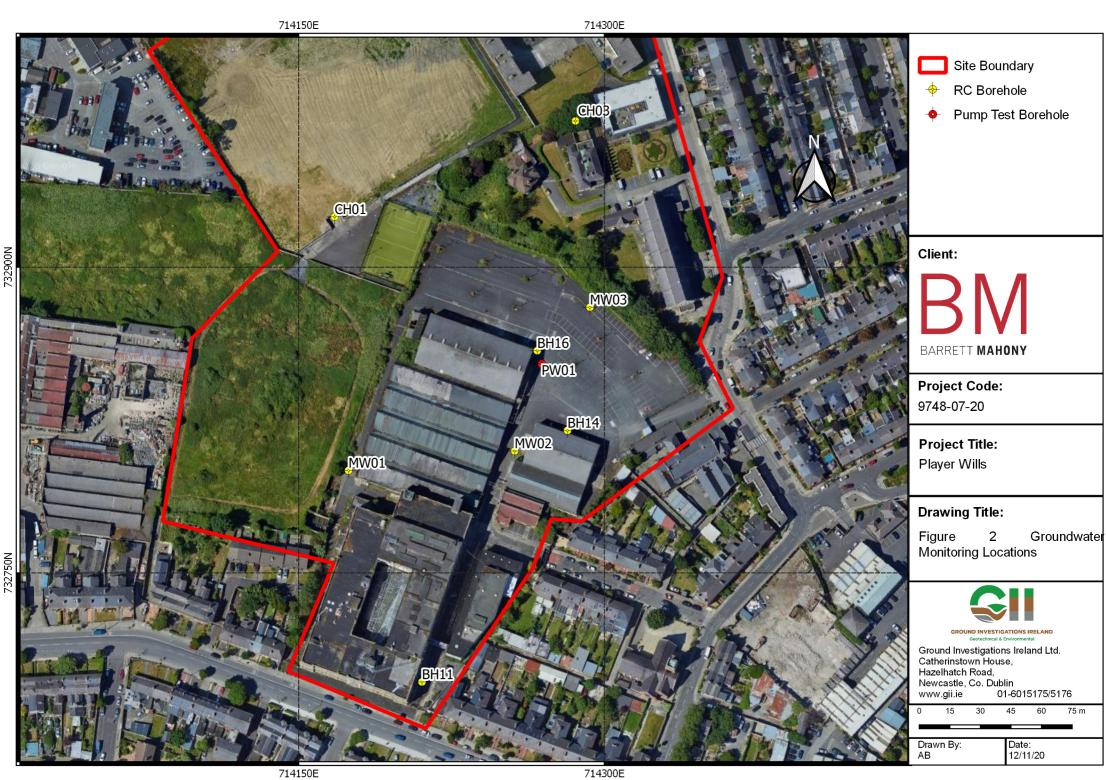
The rock testing carried out on samples recovered from the boreholes reported Unconfined Compressive Strength (UCS) values ranging between 15.8 and 17.1 MPa while the point load testing gave Is50 values ranging between 3.50 to 7.14 MPa.

The results from the completed laboratory testing is included in Appendix 7 of this report.

# **APPENDIX 1 - Site Location Plan**







# **APPENDIX 2** – Trial Pit Records



|              | Grou           | nd In                 | vestigatior<br>www.gii.ie | Site Tr<br>No<br>Player Wills |                               |   |  |             |   |  |
|--------------|----------------|-----------------------|---------------------------|-------------------------------|-------------------------------|---|--|-------------|---|--|
| Machine: J   |                | Dimens<br>6.0m x      |                           | Groun                         | <b>d Level (mOD)</b><br>18.10 | Client Barrett Mahony   |  |             | Job<br>Number<br>9748-07-20<br>Sheet<br>1/1 |  |
|              |                | Locatio               | n<br>4209.4 E 733059.8 f  |                               | 27/07/2020                    | Engineer  |  |             |   |  |
| Depth<br>(m) | Sample / Tests | Water<br>Depth<br>(m) | Field Reco                | rds Level<br>(mOD             | Depth<br>(m)<br>(Thickness)   | D   | escription   | Lege        | Water                                       |  |
| 0.50         | В              |                       |                           | 17.9                          | (0.20)                        | MADE GROUND: Brown s<br>Clay with red brick, concre   | slightly sandy slightly gravell<br>ete, metal and plastic fragme | y<br>ents.  |   |  |
| 1.00         | В              |                       |                           | 17.3                          | (0.30)                        | MADE GROUND: Dark gr<br>Clay with red brick, concre   | ey slightly sandy slightly gra<br>ete and metal fragments.       | velly       |   |  |
|              |                |                       |                           | 17.0                          |                               | MADE GROUND: Grey m<br>Clay with red brick and co   | ottled black slightly sandy si<br>ncrete fragments.              | lty         |   |  |
| 1.50         | В              |                       | Slow(1) at 1.70m.         | 16.5<br>16.4                  | 0 - (0.19)                    | OBSTRUCTION: Due to contemporary transfer of the contemporary transfer of | oncrete.   |             | Σ1  |  |
| Plan .       |                |                       |                           |                               |                               | Remarks  Groundwater encountered a  | at 1.70m BGL   |             |   |  |
|              |                |                       |                           |                               |                               | Trial pit stable.<br>Trial pit terminated at 1.70m<br>Trial pit backfilled upon com   | BGL due to concrete.<br>pletion                                  |             |   |  |
|              |                | •                     |                           |                               |                               |   |  |             |   |  |
|              |                |                       |                           |                               |                               |   |  |             |   |  |
|              |                |                       |                           |                               |                               | Scale (approx)  | Logged By  | Figure No.  |   |  |
|              |                |                       |                           |                               |                               | 1:25  | AB   | 9748-07-20. | .TP01                                       |  |

|              | Grou           | ınd In                | vestigatio<br>www.gii       | ons Ire<br>.ie | eland                   | Site Player Wills              | Trial Pit<br>Number<br>TP02  |   |                             |
|--------------|----------------|-----------------------|-----------------------------|----------------|-------------------------|--------------------------------|--|---|-----------------------------|
| Machine: J   |                | Dimens<br>4.4m x      |                             |                |                         | <b>Level (mOD)</b><br>18.43    | Client<br>Barrett Mahony   |   | Job<br>Number<br>9748-07-20 |
|              |                | Locatio<br>71         | <b>n</b><br>4221.8 E 733074 | .6 N           | <b>Dates</b> 27/07/2020 |                                | Engineer   |   | Sheet<br>1/1                |
| Depth<br>(m) | Sample / Tests | Water<br>Depth<br>(m) | Field Re                    | cords          | Level<br>(mOD)          | Depth<br>(m)<br>(Thickness)    | D  | escription  | Kegend Age                  |
| 0.50         | В              |                       |                             |                | 18.23                   | (0.50)                         | MADE GROUND: Brown s<br>Clay with red brick, concre                              | slightly sandy slightly gravelly<br>tte, metal and plastic fragme | nts.                        |
| 1.00         | В              |                       |                             |                | 17.73                   | (0.60)                         | MADE GROUND: Dark bri<br>Clay with red brick, concre                             | own/grey slightly gravelly sar<br>ete and plastic fragments.      | ndy                         |
| 1.50         | В              |                       |                             |                | 17.13                   | (0.40)<br>- (0.70)<br>- (0.10) | MADE GROUND: Grey me Clay with red brick and color OBSTRUCTION: Due to c         |   | y                           |
| Plan         |                |                       |                             |                | 16.63                   |                                | Terminated at 1.80m  |   |                             |
|              |                |                       |                             | ·              |                         |                                | No groundwater encountere<br>Trial pit stable.<br>Trial pit terminated at 1.8m B |   |                             |
|              |                | •                     |                             | ·              |                         |                                | Trial pit backfilled upon com  | pletion   |                             |
|              |                | •                     |                             | •              |                         |                                |  |   |                             |
|              |                |                       |                             |                |                         |                                |  |   |                             |
|              |                |                       |                             | -              |                         |                                | Scale (approx)   | Logged By   | Figure No.                  |
|              |                |                       |                             |                |                         |                                | 1:25   | AB  | 9748-07-20.TP02             |

|              | Grou           | nd In                            | vestigations Ire<br>www.gii.ie | Site Player Wills                              | Trial Pit<br>Number<br>TP03 |  |  |   |             |
|--------------|----------------|----------------------------------|--------------------------------|--|-----------------------------|--|--|---|-------------|
| Machine : J  |                | Dimens<br>4.50m                  |                                | Ground   | Level (mOD)                 | Client Barrett Mahony  |  | Job<br>Number<br>9748-07-20                                       |             |
|              |                | Locatio                          | n                              | Dates 27                                       | 7/07/2020                   | Engineer   |  | Sheet<br>1/1  |             |
| Depth<br>(m) | Sample / Tests | Water Depth (m) Field Records (m |                                | le / Tests Water Depth (m) Field Records (MOD) |                             | Depth<br>(m)<br>(Thickness)  | Description                                    |   | Nater Value |
| 0.50         | В              |                                  |                                |  | - (0.90)                    | MADE GROUND: Dark browith fragments of red brick   | own slightly sandy gravelly C                  | Clay  |             |
| 1.00         | В              |                                  | Medium Ingress(1) at 1.00m.    |  | 0.90                        | Soft grey mottled brown sil subrounded cobbles (Poss   | lty CLAY with occasional<br>sible Made Ground) | × • × • V1  |             |
| 1.50         | В              |                                  |                                |  | 1.70                        | Firm brownish grey slightly occasional subrounded co   | / sandy gravelly CLAY with<br>bbles            | × 0 × 0 × 0 × 0 × 0 × 0 × 0 × 0 × 0 × 0                           |             |
| 2.00         | В              |                                  | Medium Ingress(2) at 2.00m.    |  |                             |  |  | S   |             |
| 3.00         | В              |                                  |                                |  | 3.00                        | Complete at 3.00m  |  | 6 - 10 - 4 - 10 - 4 - 10 - 4 - 10 - 4 - 10 - 4 - 10 - 4 - 10 - 10 |             |
| Plan .       |                |                                  |                                |  | <u> </u>                    | Remarks  |  |   |             |
|              |                |                                  |                                |  |                             | Groundwater encountered a<br>Old clay pipe struck at 1.30n<br>Trial pit spalling below 2.00n<br>Trial pit complete at 3.00m E<br>Trial pit backfilled upon com | n BGL<br>n BGL<br>BGL                          | L   |             |
|              |                |                                  |                                |  |                             |  |  |   |             |
|              |                |                                  |                                |  |                             |  |  |   |             |
|              |                | ٠                                |                                |  | s                           | Scale (approx)   | Logged By                                      | <b>Figure No.</b> 9748-07-20.TP03                                 |             |

|                         | Grou           | ınd In                | vestigat<br>www.g         | tions Ire<br>gii.ie | Site Player Wills | Trial Pit<br>Number<br>TP04 |  |  |  |
|-------------------------|----------------|-----------------------|---------------------------|---------------------|-------------------|-----------------------------|--|--|--|
| Machine: 3<br>Method: T |                | Dimens<br>2.70m       |                           | <u> </u>            |                   | <b>Level (mOD)</b><br>18.99 | Client<br>Barrett Mahony   |  |  |
|                         |                | Locatio<br>71         | <b>n</b><br>4261.8 E 7329 | 64.2 N              | Dates<br>28       | /07/2020                    | Engineer   |  | Sheet<br>1/1   |
| Depth<br>(m)            | Sample / Tests | Water<br>Depth<br>(m) | Field Records             |                     | Level<br>(mOD)    | Depth<br>(m)<br>(Thickness) | D  | escription   | Vater V  |
| 0.50                    | В              |                       |                           |                     | 18.94             | 0.05<br>- 0.05<br>(0.85)    | TARMACADAM  MADE GROUND: Dark brogravelly Clay with fragment glass, ceramic                      | own slightly sandy slightly<br>its of red brick, concrete, pla | stic,  |
| 1.00                    | В              |                       | Slow(1) at 1.0            | 0m.                 | 18.09             | 0.90                        | MADE GROUND: Brown s<br>Clay with fragments of cha   | slightly sandy slightly gravelly<br>ircoal and ceramic         | <sup>'</sup>   |
| 1.50                    | В              |                       | Medium(2) at              | 1.60m.              | 17.49             | 1.50                        | Soft greyish brown slightly occasional cobbles   | sandy slightly gravelly CLA                                    | (with \$\partial 2 \partial 3 \partial 2 \partial 3 \partial 2 \partial 3 \partial 2 \partial 2 \partial 3 \partial |
| 2.00                    | В              |                       | Fast(3) at 2.00           | Om.                 | 16.89             | 2.10                        | Complete at 2.10m  |  |  |
| Plan .                  |                |                       |                           |                     |                   |                             | Remarks Groundwater encountered a  | t 1 00m BGL 1 60m BGL ar                                       | nd 2 00m BGI   |
|                         |                |                       |                           |                     |                   |                             | Trial pit spalling below 1.50n<br>Trial pit terminated at 2.10m<br>Trial pit backfilled upon com | n BGL<br>BGL due to excess aroundy                             |  |
|                         |                |                       |                           |                     |                   |                             |  |  |  |
|                         |                |                       |                           | ·                   |                   |                             | Scale (approx) 1:25  | Logged By  | <b>Figure No.</b> 9748-07-20.TP04  |

|                         | Grou                    | nd In                 | vestigations Ire<br>www.gii.ie | Site Player Wills | Trial Pit<br>Number<br>TP05 | Number  |   |   |                             |  |
|-------------------------|-------------------------|-----------------------|--------------------------------|-------------------|-----------------------------|---|---|---|-----------------------------|--|
| Machine: 3<br>Method: T | T Excavator<br>rial Pit | Dimens<br>2.50m       |                                | Ground            | Level (mOD)                 | Client Barrett Mahony   |   |   | Job<br>Number<br>9748-07-20 |  |
|                         |                         | Locatio               | n                              | Dates<br>28       | 3/07/2020                   | Engineer  |   | Sheet<br>1/1                                    |                             |  |
| Depth<br>(m)            | Sample / Tests          | Water<br>Depth<br>(m) | Field Records                  | Level<br>(mOD)    | Depth<br>(m)<br>(Thickness) | D   | escription  | Legend  | Water                       |  |
| 0.50                    | В                       |                       |                                |                   | 0.05                        | TARMACADAM  MADE GROUND: Brown s Clay with large roots and f plastic, glass, ceramic, cha | slightly sandy slightly gravelly<br>ragments of red brick, concre<br>arcoal and tar | vete,   |                             |  |
| 1.00                    | В                       |                       |                                |                   |                             | Soft brownish grey slighty  | sandy slightly gravelly CLAY<br>ole Made Ground)                                    | with  |                             |  |
| 1.50                    | В                       |                       |                                |                   | (0.60)                      | occasional rootlets (Possit   | ole Máde Gróund)  |   |                             |  |
| 2.00                    | В                       |                       | Slow(1) at 2.30m.              |                   | 2.00                        | Soft to firm grey mottled br<br>gravelly CLAY with occasion                               | own slightly sandy slightly<br>onal subangular cobbles                              | 6 0 0<br>6 0 0<br>6 0 0 0<br>6 0 0 0<br>6 0 0 0 | <u>?</u> 1                  |  |
| 2.60                    | В                       |                       |                                |                   | 2.70                        | Complete at 2.70m   |   | 5 4 6 6 6 6 6 6 6 6 6 6 6 6 6 6 6 6 6 6         |                             |  |
| Plan .                  |                         | •                     |                                |                   |                             | Remarks Groundwater encountered a   | t 2.30m BGL   |   |                             |  |
|                         |                         | ·                     |                                |                   |                             | Trial pit stable Trial pit complete at 2.70m E Trial pit backfilled upon com              | BGL<br>pletion  |   |                             |  |
|                         |                         |                       |                                |                   |                             |   |   |   |                             |  |
|                         |                         |                       |                                |                   |                             |   |   |   |                             |  |
|                         |                         |                       |                                |                   | <u>s</u>                    | Scale (approx)  | Logged By AB  | <b>Figure No.</b> 9748-07-20.TP05               | _<br>5                      |  |

|              | Gro           | ound In               | vestigations<br>www.gii.ie | Site Player Wills              | Trial Pit<br>Number<br>TP06   |  |   |  |
|--------------|---------------|-----------------------|----------------------------|--------------------------------|---|--|---|--|
| Machine: 3   | T Excavator   | Dimens<br>2.70m       |                            |                                | <b>Level (mOD)</b><br>18.90   | Client Barrett Mahony  |   |  |
|              |               | Locatio               | n<br>4293.2 E 732931.9 N   | Dates 28                       | 3/07/2020   | Engineer   |   | Sheet<br>1/1   |
| Depth<br>(m) | Sample / Test | Water<br>Depth<br>(m) | Field Records              | ords Level Depting (m) (Thickn |   | D  | escription  | Legend Factor Laborater La |
| 0.50         | В             |                       |                            |                                | -<br>-<br>-<br>-<br>-<br>-<br>-<br>-<br>-<br>-<br>-<br>-<br>-<br>-<br>-<br>-<br>-<br>-<br>- | with many subrounded col   | own slightly sandy gravelly (<br>bbles and boulders, and<br>ncrete, ceramic, wood, plasti | ·  |
| 0.00         |               |                       |                            | 18.30                          | 0.60  | MADE GROUND: Dark br<br>gravelly Clay with fragmer<br>and charcoal           | own/grey slightly sandy sligh<br>its of red brick, concrete, cei                          | atly<br>ramic  |
| 1.00         | В             |                       |                            | 17.80                          | 1.10  | Soft brownish grey slightly (Possible Made Ground)                           | sandy slightly gravelly CLA   | ****   |
| 1.50         | В             |                       | Slow(1) at 1.30m.          | 17.60                          | 1.30  | Soft to firm grey mottled b<br>gravelly CLAY with occasi                     | rown slightly sandy slightly<br>onal subrounded cobbles                                   |  |
|              |               |                       |                            | 17.10                          | 1.80  | Firm brown mottled grey s some subangular cobbles angular to subangular      | lightly sandy gravelly CLAY<br>Gravel is finne to coarse,                                 | wih  |
| 2.00         | В             |                       | Slow(2) at 2.10m.          |                                | -<br>-<br>-<br>-<br>(1.10)  |  |   | 0 Ø<br>0 Ø<br>0 Ø<br>0 Ø<br>0 Ø<br>0 Ø<br>0 Ø<br>0 Ø<br>0 Ø  |
| 2.90         | В             |                       |                            | 16.00                          | 2.90  | Constitute at 2 00m  |   | \$   |
|              |               |                       |                            |                                |   | Complete at 2.90m  |   |  |
|              |               |                       |                            |                                | -<br>-<br>-<br>-<br>-<br>-<br>-   |  |   |  |
| Plan .       |               |                       |                            |                                |   | Remarks Groundwater encountered a  | at 1 30m BGL and 2 10m BG   | 1  |
|              |               |                       |                            | -                              |   | Trial pit stable Trial pit complete at 2.90m E Trial pit backfilled upon com | 3GI   | _  |
|              |               |                       |                            |                                |   |  |   |  |
|              |               |                       |                            |                                |   |  |   |  |
|              |               |                       |                            |                                |   | Scale (approx)   | Logged By   | <b>Figure No.</b> 9748-07-20.TP06  |

|              | Grou           | nd In                 | vestigatio<br>www.gii. |      | Site<br>Player Wills | Trial Pit<br>Number<br>TP07      |   |  |   |
|--------------|----------------|-----------------------|------------------------|------|----------------------|----------------------------------|---|--|---|
| Machine: 3   |                | Dimens<br>2.80m       |                        |      | Ground               | Level (mOD)                      | Client<br>Barrett Mahony  |  | Job<br>Number<br>9748-07-20                 |
|              |                | Locatio               | n                      |      | Dates<br>28/07/2020  |                                  | Engineer  |  | Sheet<br>1/1                                |
| Depth<br>(m) | Sample / Tests | Water<br>Depth<br>(m) | Field Rec              | ords | Level<br>(mOD)       | Depth<br>(m)<br>(Thickness)      | Description   |  | Legend Nater                                |
| 0.50         | В              |                       |                        |      |                      | - (0.30)<br>- 0.30<br>           | MADE GROUND: Dark browith fragments of red brick  | own slightly sandy gravelly (<br>c, concrete and ceramic   | Clay  |
| 1.00         | В              |                       |                        |      |                      | 1.20                             | Soft grey mottled brown sl<br>CLAY with occasional sub<br>Ground)   | ightly sandy slightly gravelly<br>rounded cobbles (Possible I  | Made 6 2 2 2 2 2 2 2 2 2 2 2 2 2 2 2 2 2 2  |
| 1.50         | В              |                       | Slow(1) at 1.50m.      |      |                      | 1.70                             | Soft to firm grey mottled br<br>gravelly CLAY with some s   | rown slightly sandy slightly<br>subrounded to subangular c   | 10 <u>10 0</u>                              |
| 2.00         | В              |                       | Medium(2) at 2.30      | 0m.  |                      | 2.00<br>(0.30)<br>2.30<br>(0.40) | to subangular  Grev clavev gravelly fine to   | lightly sandy gravelly CLAY<br>Gravel is fine to coarse, an<br>o medium SAND with occas<br>el is fine to coarse, angular | <u>````````````````````````````````````</u> |
| 2.70         | В              |                       |                        |      |                      | 2.70                             | Complete at 2.70m   |  |   |
| Plan .       |                |                       |                        |      |                      |                                  | Remarks Groundwater encountered a   | it 1.50m BGL and 2.30m BG  | iL  |
|              |                |                       |                        | •    |                      |                                  | Groundwater encountered a<br>Trial pit spalling below 2.30n<br>Trial pit terminated at 2.70m<br>Trial pit backfilled upon com | n BGL<br>BGL due to spalling<br>pletion  |   |
|              |                |                       |                        |      |                      |                                  |   |  |   |
|              |                |                       |                        |      |                      |                                  |   |  |   |
|              |                |                       |                        |      | -                    |                                  | Scale (approx)  | Logged By  | <b>Figure No.</b> 9748-07-20.TP07           |

|                            | Grou                    | nd In                 | vestigations Ire<br>www.gii.ie | Site Player Wills |  |  | al Pit<br>mber<br>P08  |                       |                             |  |
|----------------------------|-------------------------|-----------------------|--------------------------------|-------------------|--|--|--|-----------------------|-----------------------------|--|
| Machine: 3<br>Method: T    | T Excavator<br>rial Pit | Dimens<br>2.70m       |                                |                   | Level (mOD)  | Client Barrett Mahony  |  | Nu                    | Job<br>Number<br>9748-07-20 |  |
|                            |                         | Locatio               | n                              | Dates 28          | 3/07/2020  | Engineer   | Engineer   |                       | Sheet<br>1/1                |  |
| Depth<br>(m)               | Sample / Tests          | Water<br>Depth<br>(m) | Field Records                  | Level<br>(mOD)    | Depth<br>(m)<br>(Thickness)  | D  | escription   | Leg                   | Mater bne                   |  |
| (m) 0.50 1.00 2.00  Plan . | B B B                   |                       | Slow(1) at 2.60m.              | (MOD)             | . (0.30) - (0.30) - (0.50) - (0.50) - (0.50) - (0.50) - (0.70) - (0.60) - (0.20) - (2.80) - (2.80) - (2.80) - (3.80) - ( | MADE GROUND: Dark br with fragments of red brick and shells  Soft grey mottled brown sl CLAY with occasional sub fragments  Soft to firm grey mottled brown sl gravelly CLAY with some services and the substraint of the substraint | own slightly sandy gravelly Cox, concrete, ceramic, glass, planting ightly sandy slightly gravelly rounded cobbles and shell rown slightly sandy slightly subangular cobbles and bould subangular cobbles and bould subangular sandy gravelly CLAY with some coulders. Gravel is fine to coast of the coast of t | ders ders             |                             |  |
|                            |                         |                       |                                |                   |  | mai pit backillied upon com  | picaon   |                       |                             |  |
| · · ·                      |                         |                       |                                |                   |  |  |  |                       |                             |  |
|                            |                         |                       |                                |                   |  | Scale (approx)   | Logged By AB   | Figure No. 9748-07-20 |                             |  |

|                          | Grou                    | nd In                 | vestigations li<br>www.gii.ie | reland                           | Ltd  | Site Player Wills   |   | Trial Pit<br>Number<br>TP09  |
|--------------------------|-------------------------|-----------------------|-------------------------------|----------------------------------|--|---|---|--|
| Machine: 3<br>Method: T  | T Excavator<br>rial Pit | Dimens<br>3.50m       |                               | Δ.                               | <b>Level (mOD)</b><br>19.93  | Client<br>Barrett Mahony  |   | Job<br>Number<br>9748-07-20  |
|                          |                         | Locatio<br>71         | n<br>4098.8 E 732805 N        | Dates 29                         | 9/07/2020  | Engineer  |   | Sheet<br>1/1   |
| Depth<br>(m)             | Sample / Tests          | Water<br>Depth<br>(m) | Field Records                 | Level<br>(mOD)                   | Depth<br>(m)<br>(Thickness)  | D   | escription  | Nater V  |
| 0.50 1.00 1.50 2.00 Plan | B B                     |                       | Slow(1) at 1.20m.             | 19.78<br>19.63<br>18.93<br>18.23 | (0.15)<br>(0.30)<br>(0.70)<br>(0.40)<br>(0.30)<br>(0.60)<br>(0.60)<br>(0.60) | Firm grey mottled brown s CLAY with occasional cob  Firm to stiff grey mottled b with many subangular cob to coarse, angular to suba  Soft brownish grey sandy subangular cobbles and b angular to subangular | te, rubble and old pipe fragmelightly sandy slightly gravelly bles (Possible Made Ground rown slightly sandy gravelly bles and boulders. Gravel is ngular  gravelly CLAY with many oulders. Gravel is fine to coadly gravelly CLAY with some oulders. | TCLAY CLAY (CLAY |
|                          |                         |                       |                               |                                  |  |   |   |  |
|                          |                         |                       |                               |                                  |  |   |   |  |
|                          |                         | •                     |                               | •                                | .   5  | Scale (approx)<br>1:25  | Logged By AB  | <b>Figure No.</b> 9748-07-20.TP09  |

|              | Grou           | ınd In                | vestiga<br>www     | ations Ire<br>.gii.ie | eland          | Ltd                         | Site Player Wills   |   | Trial<br>Num<br><b>TP</b>      | ber   |
|--------------|----------------|-----------------------|--------------------|-----------------------|----------------|-----------------------------|---|---|--------------------------------|-------|
| Machine: 3   | T Excavator    | Dimens<br>4.5m x      | ions               | m (L x Wx D)          |                | <b>Level (mOD)</b><br>19.89 | Client<br>Barrett Mahony  |   | Job<br>Num<br>9748-0           |       |
|              |                | Locatio               | on<br>4117.8 E 732 | 2791.6 N              | Dates<br>29    | /07/2020                    | Engineer  |   | Shee                           |       |
| Depth<br>(m) | Sample / Tests | Water<br>Depth<br>(m) | Field              | d Records             | Level<br>(mOD) | Depth<br>(m)<br>(Thickness) | D   | escription  | Legen                          | Water |
| 0.50         | В              |                       | Slow(1) at 0       | 0.80m.                | 18.89          | (0.85)<br>                  | MADE GROUND: Dark brockers (Tubble Service)  MADE GROUND: Old For Terminated at 1.15m                             | own slightly sandy very grave and old pipe fragments. | elly                           | ∇1    |
|              |                |                       |                    |                       |                | -<br>-<br>-<br>-            |   |   |                                |       |
| Plan .       |                |                       |                    |                       |                | •                           | Remarks   | + 0.0 m P.C.  |                                |       |
|              |                |                       |                    |                       |                |                             | Groundwater encountered a<br>Trial pit stable.<br>Trial pit backfilled on comple<br>Trial pit terminated at 1.15m |   |                                |       |
|              |                |                       | ٠                  |                       |                |                             |   |   |                                |       |
|              |                |                       |                    |                       |                |                             |   |   |                                |       |
|              |                |                       |                    |                       |                |                             |   |   |                                |       |
|              |                |                       |                    |                       |                | 5                           | Scale (approx) 1:25   | Logged By AB  | <b>Figure No.</b> 9748-07-20.7 | ГР10  |

|                         | Grou           | nd In                 | vestigatio<br>www.gii.i             |         | nd l          | _td  | Site Player Wills  |  | Trial Pit<br>Number<br>TP10A |
|-------------------------|----------------|-----------------------|-------------------------------------|---------|---------------|--|--|--|------------------------------|
| Machine: 3<br>Method: T |                | Dimens<br>3.5m x      |                                     | Gi      | round l       | Level (mOD)  | Client<br>Barrett Mahony   |  | Job<br>Number<br>9748-07-20  |
|                         |                | Locatio               | n                                   | Da      | ates<br>29/   | /07/2020   | Engineer   |  | Sheet<br>1/1                 |
| Depth<br>(m)            | Sample / Tests | Water<br>Depth<br>(m) | Field Reco                          | ords (r | _evel<br>mOD) | Depth<br>(m)<br>(Thickness)  | D  | escription   | Legend Nate                  |
| 0.50 1.00 1.50 2.00     | В<br>В         |                       | Slow(1) at 1.30m. Slow(2) at 1.80m. |         |               | (0.15)<br>0.15<br>(0.25)<br>0.40<br>(0.60)<br>1.00<br>(1.00)<br>2.30<br>2.30 | Firm grey mottled brown s<br>CLAY with occasional cobl<br>Firm to stiff grey mottled b<br>with many subangular cob<br>to coarse, angular to suba | te, rubble and old pipe fragn<br>lightly sandy slightly gravelly<br>oles (Possible Made Ground<br>rown slightly sandy gravelly<br>bles and boulders. Gravel is | CLAY CONTRACTOR V2           |
|                         |                |                       |                                     |         |               |  | Groundwater encountered a<br>Trial pit stable.<br>Trial pit terminated at 2.30m<br>Trial pit backfilled on comple                                | BGL due to cobbles and bo  |                              |
|                         |                |                       |                                     |         |               |  |  |  |                              |
|                         |                |                       |                                     |         |               |  |  |  |                              |
|                         |                | •                     |                                     |         |               |  |  |  |                              |
|                         |                | •                     |                                     |         |               | . s  | Scale (approx)   | Logged By  | Figure No.                   |
|                         |                |                       |                                     |         |               |  | 1:25   | AB   | 9748-07-20.TP10A             |

|              | Grou           | nd Inv                | vestigations li<br>www.gii.ie | reland         | Ltd   | Site Player Wills   |   | Trial Pit<br>Number<br>TP11       |
|--------------|----------------|-----------------------|-------------------------------|----------------|---|---|---|-----------------------------------|
| Machine : J  |                | Dimensi<br>3.80m x    |                               | 1)             | <b>Level (mOD)</b><br>18.70   | Client<br>Barrett Mahony  |   | Job<br>Number<br>9748-07-20       |
|              |                | Location<br>714       | 168.9 E 733006.3 N            | Dates 2        | 7/07/2020   | Engineer  |   | Sheet<br>1/1                      |
| Depth<br>(m) | Sample / Tests | Water<br>Depth<br>(m) | Field Records                 | Level<br>(mOD) | Depth<br>(m)<br>(Thickness)   | D   | escription  | Vater Vater                       |
| 0.50         | В              |                       |                               | 18.30          | 0.40) - 0.40 - 0.60)  | rebar   | slightly sandy gravelly Clay weed brick, concrete, wood an early gravelly Clay with |                                   |
| 1.00         | В              |                       |                               | 17.70          | 1.00  | MADE GROUND: Grey m<br>Clay with old rootlets   | ottled brown slightly sandy s   | ilty                              |
| 1.50         | В              |                       |                               | 17.00          | (0.70)  | MADE GROUND: Grey sli<br>with occasional cobbles, s   | ghtly sandy slightly gravelly<br>eashells and fragments of r                        | Clay ed                           |
| 2.00         | В              |                       |                               |                | -<br>-<br>-<br>-<br>-<br>-<br>-<br>-<br>-<br>-<br>-<br>-<br>-<br>-<br>-<br>-<br>-<br>-<br>- | brick and concrete  |   |                                   |
| 3.00         | В              |                       |                               | 15.50          | 3.20  | Complete at 3.20m   |   |                                   |
| Plan .       |                |                       |                               |                |   | ⊥<br>Remarks  |   |                                   |
|              |                |                       |                               |                |   | No groundwater encountere<br>Trial pit stable<br>Trial pit complete at 3.20m E<br>Trial pit backfilled upon com |   |                                   |
|              |                |                       |                               |                |   |   |   |                                   |
|              |                |                       |                               |                |   |   |   |                                   |
|              |                |                       |                               | •              |   | Scale (approx)<br>1:25  | Logged By   | <b>Figure No.</b> 9748-07-20.TP11 |

|              | Grou           | ınd In                | vestigations Ire<br>www.gii.ie      | eland          | Ltd                         | Site Player Wills   |  | Trial Pit<br>Number<br>TP12   |
|--------------|----------------|-----------------------|-------------------------------------|----------------|-----------------------------|---|--|---|
| Machine : Jo |                | Dimensi<br>3.80m x    | ions<br>c 0.50m x 3.10m (L x W x D) |                | <b>Level (mOD)</b><br>18.52 | Client<br>Barrett Mahony  |  | Job<br>Number<br>9748-07-20   |
|              |                | Location 714          | n<br>4195.9 E 733020.3 N            | Dates 27       | 7/07/2020                   | Engineer  |  | Sheet<br>1/1  |
| Depth<br>(m) | Sample / Tests | Water<br>Depth<br>(m) | Field Records                       | Level<br>(mOD) | Depth<br>(m)<br>(Thickness) | D   | escription   | Nater Water   |
|              |                |                       |                                     |                | (0.40)                      | MADE GROUND: Brown s<br>fragments of red brick, cor   | slightly sandy gravelly Clay w<br>ocrete, wood and rebar | vith  |
| 0.50         | В              |                       |                                     | 18.12          | 0.40                        | MADE GROUND: Dark bri<br>gravelly Clay with red brick   | own/black slightly sandy slig<br>k, metal and concrete   | htly  |
| 1.00         | В              |                       |                                     | 17.42          | - · · ·                     | MADE GROUND: Grey m   | ottled brown slightly sandy s                            | ilha  |
|              |                |                       |                                     |                |                             | Clay with old rootlets, cond  | crete and shell fragments                                |   |
| 1.50         | В              |                       |                                     | 16.72          | -<br>-<br>-<br>-<br>- 1.80  | Firm brown mottled grey s   | lightly sandy slightly gravelly<br>ounded cobbles        | 6 - 0 4 ·   |
| 2.00         | В              |                       |                                     |                | -<br>-<br>-<br>-<br>-<br>-  |   |  | 9 - 5 4 .<br>9 - 5 4 .<br>9 - 5 4 .<br>9 - 5 4 .  |
|              |                |                       |                                     |                | (1.30)<br>                  |   |  | 6 0 0 0 0 0 0 0 0 0 0 0 0 0 0 0 0 0 0 0   |
| 3.00         | В              |                       |                                     | 15.42          | 3.10                        | Complete at 3.10m   |  | 6 0 0<br>0 0 0 0<br>0 0 0 0<br>0 0 0 0 0<br>0 0 0 0 0<br>0 0 0 0 0<br>0 0 0 0<br>0 0 0 0 0<br>0 0 0 0<br>0 0 0 0 0<br>0 0 0 0 0<br>0 0 0 0 0<br>0 0 0 0 0 0 0<br>0 0 0 0 0 0 0 0 0<br>0 0 0 0 0 0 0 0 0 0 0 0 0 0 0 0<br>0 |
|              |                |                       |                                     |                | -                           |   |  |   |
| Plan .       |                |                       |                                     |                |                             | │<br>Remarks  |  |   |
|              |                | •                     |                                     | -              |                             | No groundwater encountere<br>Trial pit stable<br>Trial pit complete at 3.10m E<br>Trial pit backfilled upon com |  |   |
|              |                | •                     |                                     | •              | •                           |   |  |   |
|              |                |                       |                                     |                |                             |   |  |   |
|              |                |                       |                                     |                |                             | Gcale (approx)  | Logged By  | <b>Figure No.</b> 9748-07-20.TP12   |
|              |                |                       |                                     |                |                             | 1.20  | 70   | 51 10-01-20.1F IZ   |

|                         | Grou           | nd In                 | vestiga<br>www.g      | tions Ire<br>gii.ie | land           | Ltd                            | Site Player Wills   |  | Trial Pit<br>Number<br>TP13           |
|-------------------------|----------------|-----------------------|-----------------------|---------------------|----------------|--------------------------------|---|--|---------------------------------------|
| Machine: 3<br>Method: T |                | Dimens<br>2.30m       |                       |                     |                | <b>Level (mOD)</b><br>18.33    | Client<br>Barrett Mahony  |  | Job<br>Number<br>9748-07-20           |
|                         |                | Locatio<br>71         | on<br>4245.5 E 7330   | 046.4 N             | Dates<br>07    | /10/2020                       | Engineer  |  | Sheet<br>1/1                          |
| Depth<br>(m)            | Sample / Tests | Water<br>Depth<br>(m) | Field                 | Records             | Level<br>(mOD) | Depth<br>(m)<br>(Thickness)    | D   | escription   | Legend Kate                           |
| 0.50                    | В              |                       |                       |                     | 18.23          | (0.10)<br>- (0.10)<br>- (1.00) | Brown slightly sandy slight MADE GROUND: Dark browith fragments of red brick glass                              | ly gravelly TOPSOIL<br>own slightly sandy gravelly (<br>,, concrete, mortar, plpastic                            | and                                   |
| 1.00                    | В              |                       | Medium Seep<br>1.00m. | page(1) at          | 17.23          | 1.10                           | MADE GROUND: Grey mogravelly CLAY with occasion   | ottled brown slightly sandy s<br>onal fragments of red brick   |                                       |
| 1.50                    | В              |                       | Slow Seepag<br>1.50m. | e(2) at             | 16.73          | 1.60                           | Firm brown mottled grey s occasional subangular cot angular to subangular                                       | lightly sandy gravelly CLAY<br>obles. Gravel is fine to coars  | with se, $\frac{\sqrt{2}}{\sqrt{2}}$  |
| 2.00                    | В              |                       |                       |                     | 16.23<br>16.03 | (0.20)                         | occasional subangular col   | ghtly sandy gravelly CLAY was bles and organic matter grey slightly sandy gravelly bles. Gravel is fine to coars | · · · · · · · · · · · · · · · · · · · |
| 2.80                    | В              |                       |                       |                     | 15.53          | 2.80                           | Complete at 2.80m   |  | 6 - n 4.                              |
| Plan .                  |                |                       |                       |                     |                | -                              | Remarks Groundwater encountered a   | t 1 00m BGL and 1 50m BG   | 21                                    |
|                         |                |                       |                       |                     |                |                                | Groundwater encountered a<br>Trial pit stable<br>Trial pit complete at 2.80m E<br>Trial pit backfilled upon com |  | , <u> </u>                            |
|                         |                |                       |                       |                     |                |                                |   |  |                                       |
|                         |                |                       |                       |                     |                |                                |   |  |                                       |
|                         |                |                       |                       | ٠                   |                |                                | Scale (approx)  | Logged By  | <b>Figure No.</b> 9748-07-20.TP13     |

| Ground Investigations Ireland Ltd  www.gii.ie   | Trial Pit<br>Number<br>TP14  |
|---|--|
| Machine : 3T Excavator  Method : Trial Pit  Dimensions 2.40m x 0.40m x 2.50m (L x W x D)  18.39  Ground Level (mOD) 18.39  Barrett Mahony | Job<br>Number<br>9748-07-20  |
| Location Dates 07/10/2020 Engineer  | <b>Sheet</b> 1/1   |
| Depth (m) Sample / Tests Water Depth (m) Field Records Level (mOD) Depth (m) (Thickness)  | Description Legend A tegend  |
| 18.24 - 0.15  MADE GROUND: I with fragments of reglass  | y slightly gravelly TOPSOIL  Dark brown slightly sandy gravelly Clay brick, concrete, mortar, plpastic and |
| 0.50 B  |  |
| 17.20   1.10  | wn mottled grey slightly sandy slightly  |
| 2.00 B  | nottled grey slightly sandy gravelly CLAY angular cobbles. Gravel is fine to subangular                    |
| Slow Seepage(1) at 2.30m. 15.89 2.50 Complete at 2.50m  | 0. 4. 6<br>0. 7. 6<br>0. 7. 6<br>0. 7. 6<br>0. 7. 6<br>0. 7. 6<br>0. 7. 6                                  |
|   |  |
| Plan Remarks  |  |
| Groundwater encour Trial pit spalling belo Trial pit complete at 2 Trial pit backfilled up  | tered at 2.30m BGL<br>v 1.80m BGL  |
| Trial pit backfilled up   | n completion   |
|   |  |
|   |  |
|   | Logged By Figure No.  AB 9748-07-20.TP14   |

|              | Grou           | ınd In                | vestigati<br>www.gi      | ons Ire<br>i.ie | land l         | Ltd                         | Site Player Wills   |   | Trial Pit<br>Number<br><b>TP15</b> |
|--------------|----------------|-----------------------|--------------------------|-----------------|----------------|-----------------------------|---|---|------------------------------------|
| Machine : J  |                | Dimens<br>4.0m x      |                          |                 |                | <b>Level (mOD)</b><br>18.75 | Client<br>Barrett Mahony  |   | Job<br>Number<br>9748-07-20        |
|              |                | Locatio               | on<br>4190.8 E 732968    | 3.2 N           | Dates 27       | /07/2020                    | Engineer  |   | Sheet<br>1/1                       |
| Depth<br>(m) | Sample / Tests | Water<br>Depth<br>(m) | Field Re                 | ecords          | Level<br>(mOD) | Depth<br>(m)<br>(Thickness) | D   | escription  | Vater Value                        |
| 0.50         | В              |                       |                          |                 | 18.55<br>18.15 | (0.20)                      | fragments.  | own slightly sandy slightly<br>c, concrete, plastic and metal<br>ey/brown slightly sandy slight<br>c, concrete, plastic and rebar |                                    |
| 1.00         | В              |                       | Medium Ingress<br>1.20m. | s(1) at         |                | (0.90)                      |   |   | ∇1                                 |
| 1.50         | В              |                       |                          |                 | 17.25          | 1.50                        | MADE GROUND: Grey my gravelly Clay with occasion fragments.                                       | ottled brown slightly sandy<br>nal rebar, red brick and conc  | rete                               |
| 2.00         | В              |                       |                          |                 |                | (1.50)                      |   |   |                                    |
| 3.00         | В              |                       |                          |                 | 15.75          | 3.00                        | Complete at 3.00m   |   |                                    |
| Plan .       |                |                       |                          |                 |                | -                           | Remarks Groundwater encountered a   | t 1 2m BCl  |                                    |
|              |                |                       |                          |                 |                |                             | Trial pit spalling at 1.5m BGI<br>Trial pit complete at 3.00m E<br>Trial pit backfilled on comple | <br>3Gl   |                                    |
|              |                |                       |                          | •               |                |                             |   |   |                                    |
|              |                |                       |                          |                 |                |                             |   |   |                                    |
|              |                |                       |                          |                 |                | ·                           | Scale (approx)  |   | Figure No.<br>9748-07-20.TP15      |

|                           | Gro            | und In                | vestigations Ire<br>www.gii.ie | eland          | Ltd   | Site Player Wills   |   | Trial Pit<br>Number<br>TP16             |
|---------------------------|----------------|-----------------------|--------------------------------|----------------|---|---|---|---|
| Machine : J<br>Method : ⊺ |                | Dimens<br>4.20m       |                                |                | <b>Level (mOD)</b><br>18.72                                   | Client<br>Barrett Mahony  |   | Job<br>Number<br>9748-07-20             |
|                           |                | Locatio               | n<br>4214.2 E 732981.6 N       | Dates 27       | 7/07/2020   | Engineer  |   | Sheet<br>1/1                            |
| Depth<br>(m)              | Sample / Tests | Water<br>Depth<br>(m) | Field Records                  | Level<br>(mOD) | Depth<br>(m)<br>(Thickness)                                   | D   | escription  | Legend see                              |
|                           |                |                       |                                |                |   | MADE GROUND: Brown s<br>rootlets and fragments of r<br>rebar                | slightly sandy gravelly Clay w<br>ed brick, concrete, wood an     | rith<br>d                               |
| 0.50                      | В              |                       |                                | 18.12          |   | MADE GROUND: Dark bro<br>Clay with fragments of red                         | own/black slightly sandy gra<br>brick, concrete, rebar and n      | velly                                   |
| 1.00                      | В              |                       |                                |                | (0.60)  |   |   |   |
|                           |                |                       |                                | 17.52          | 1.20  | Soft grey mottled brown sl<br>occasional subrounded co                      | ightly sandy silty CLAY with<br>bbles (Possible Made Grour        | nd)                                     |
| 1.50                      | В              |                       |                                | 17.12          | 1.60  | Soft to firm grey mottled bl gravelly silty CLAY with sh                    | ack slightly sandy slightly<br>ells and organic odour             | × · · · · · · · · · · · · · · · · · · · |
| 2.00                      | В              |                       |                                |                |   |   |   | ×                                       |
|                           |                |                       |                                | 16.42          | 2.30  | Firm grey mottled brown s some subangular cobbles coarse, angular to subang | lightly sandy gravelly CLAY vand boulders. Gravel is fine<br>ular | with solve of to                        |
| 3.00                      | В              |                       |                                |                | (0.90)  |   |   | 6 0 4 0 0 0 0 0 0 0 0 0 0 0 0 0 0 0 0 0 |
| 3.00                      | В              |                       |                                | 15.52          | 3.20  | Complete at 3.20m   |   | 6 2 d                                   |
|                           |                |                       |                                |                | -<br>-<br>-<br>-<br>-<br>-<br>-<br>-<br>-<br>-<br>-<br>-<br>- |   |   |   |
| Plan .                    |                |                       |                                |                |   | L<br>Remarks<br>No groundwater encountere                                   | al.   |   |
|                           |                |                       |                                |                |   | Trial pit stable Trial pit backfilled upon com                              | 3GI   |   |
|                           |                | •                     |                                | •              |   |   |   |   |
|                           |                |                       |                                |                |   |   |   |   |
|                           |                |                       |                                | •              |   | Scale (approx)  | Logged By   | Figure No.                              |
|                           |                |                       |                                |                |   | 1:25  | AB  | 9748-07-20.TP16                         |

|              | Grou                    | nd In                 | vestigations Ire<br>www.gii.ie      | land           | Ltd   | Site Player Wills  |  | Trial Pit<br>Number<br>TP17           |
|--------------|-------------------------|-----------------------|-------------------------------------|----------------|---|--|--|---------------------------------------|
| Machine: 3   | T Excavator<br>rial Pit | Dimensi<br>2.00m x    | ions<br>c 0.40m x 2.60m (L x W x D) |                | <b>Level (mOD)</b><br>18.52   | Client<br>Barrett Mahony   |  | Job<br>Number<br>9748-07-20           |
|              |                         | Location 714          | n<br>4273.4 E 732995.7 N            | Dates<br>07    | 7/10/2020   | Engineer   |  | Sheet<br>1/1                          |
| Depth<br>(m) | Sample / Tests          | Water<br>Depth<br>(m) | Field Records                       | Level<br>(mOD) | Depth<br>(m)<br>(Thickness)   | D  | escription   | Legend Nate L                         |
|              |                         |                       |                                     |                | <br>(0.30)  | Brown slightly sandy slight  | ly gravelly TOPSOIL  |                                       |
| 0.50         | В                       |                       |                                     | 18.22          | - 0.30<br>(0.80)  | MADE GROUND: Dark browith fragments of red brick glass                       | own slightly sandy gravelly (<br>,, concrete, mortar, plpastic a | Clay<br>and                           |
| 1.00         | В                       |                       |                                     | 17.42          | -<br>-<br>-<br>-<br>-   | Firm brown mottled grey's  | lightly sandy slightly gravelly                                  | ,                                     |
| 1.50         | В                       |                       |                                     |                |   | CLAY   | g,,g, g,   |                                       |
| 2.00         | В                       |                       |                                     | 16.72          | 1.80  | Firm brown slightly sandy subangular cobbles. Grave subangular               | gravelly CLAY with occasion<br>el is fine to coarse, angular t   | al 6.028<br>0.028<br>0.028            |
|              |                         |                       |                                     | 16.32          | (0.40)  | Stiff dark grey slightly sand many subangular cobbles                        | dy slightly gravelly CLAY with<br>and occasional boulders        | 0 0 0 0 0 0 0 0 0 0 0 0 0 0 0 0 0 0 0 |
| 2.60         | В                       |                       |                                     | 15.92          | 2.60  | Complete at 2.60m  |  |                                       |
|              |                         |                       |                                     |                | -<br>-<br>-<br>-<br>-<br>-<br>-<br>-<br>-<br>-<br>-<br>-<br>-<br>-<br>-<br>-<br>-<br>-<br>- |  |  |                                       |
| Plan .       |                         |                       |                                     |                |   | Remarks  No Groundwater encountere   | ed   |                                       |
|              |                         | ٠                     |                                     |                |   | Trial pit stable Trial pit complete at 2.60m E Trial pit backfilled upon com | BGL<br>pletion   |                                       |
|              |                         |                       |                                     |                |   |  |  |                                       |
|              |                         |                       |                                     |                |   |  |  |                                       |
|              |                         | •                     |                                     |                |   | Scale (approx)   | Logged By AB   | <b>Figure No.</b> 9748-07-20.TP17     |

|                         | Grou                    | nd In                 | vestigations Ire<br>www.gii.ie | eland                   | Ltd                         | Site Player Wills  |  | Trial Pit<br>Number<br>TP18               |
|-------------------------|-------------------------|-----------------------|--------------------------------|-------------------------|-----------------------------|--|--|---|
| Machine: 3<br>Method: T | T Excavator<br>rial Pit | Dimens<br>2.40m       |                                |                         | <b>Level (mOD)</b><br>18.49 | Client<br>Barrett Mahony   |  | Job<br>Number<br>9748-07-20               |
|                         |                         | Locatio<br>71         | n<br>4290.6 E 733006.9 N       | Dates<br>07             | //10/2020                   | Engineer   |  | <b>Sheet</b> 1/1                          |
| Depth<br>(m)            | Sample / Tests          | Water<br>Depth<br>(m) | Field Records                  | Level<br>(mOD)          | Depth<br>(m)<br>(Thickness) | D  | escription   | Legend X                                  |
| 0.50                    | В                       |                       |                                | 18.44<br>18.39<br>18.38 | - 0.10<br>- 0.11<br>(0.99)  | GEOTEXTILE  MADE GROUND: Dark brigravelly Clay with red brick    | ngular Gravel (Crushed Roc<br>own slightly sandy slightly<br>, concrete and mortar fragm | nents                                     |
|                         |                         |                       |                                | 17.39                   | (0.40)                      | Soft to firm brown mottled CLAY                                  | red slightly sandy slightly gra  | avelly                                    |
| 1.50<br>2.00            | В                       |                       |                                | 16.99                   | 1.50                        | Soft to firm brown slightly subangular cobbles. Grave subangular | sandy gravelly CLAY with ma<br>el is fine to coarse, angular t                           | any 6 0 0 0 0 0 0 0 0 0 0 0 0 0 0 0 0 0 0 |
| 2.50<br>2.50            | В                       |                       | Slow Seepage(1) at 2.30m.      | 15.99                   |                             | Complete at 2.50m  |  | (10 0 0 0 0 0 0 0 0 0 0 0 0 0 0 0 0 0 0   |
|                         |                         |                       |                                |                         |                             | Groundwater encountered a Trial pit stable                       |  |   |
|                         |                         | ē                     |                                |                         |                             | Trial pit complete at 2.50m E<br>Trial pit backfilled upon com   | BGL<br>pletion   |   |
|                         |                         | •                     |                                |                         |                             |  |  |   |
|                         |                         |                       |                                |                         |                             |  |  |   |
|                         |                         |                       |                                |                         |                             | Scale (approx)   | Logged By  | Figure No.                                |
|                         |                         |                       |                                |                         |                             | 1:25   | АВ   | 9748-07-20.TP18                           |

## **APPENDIX 3** – Foundation Pit Records





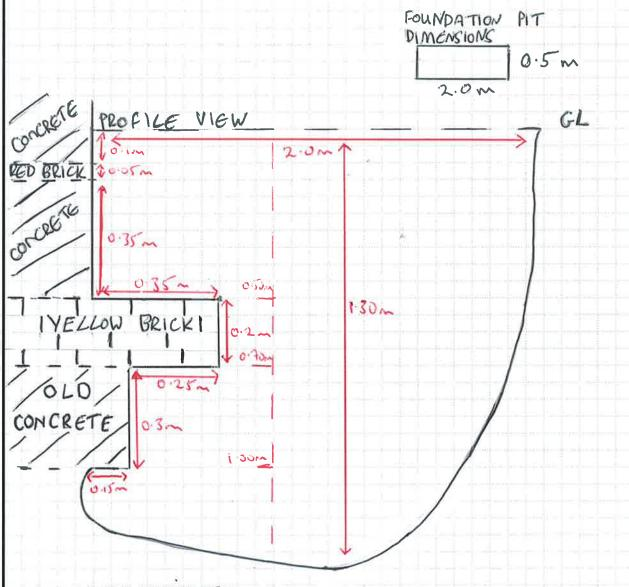
**GROUND INVESTIGATIONS IRELAND** 

Geotechnical & Environmental

Catherinestown House Hazelhatch Road, Newcastle Co. Dublin D22 YD52

01 601 5175 / 5176 Email: infolignie

Web: www.gii.le



0.0-0.10: CONCRETE 0.10-0.15: RED BRICK 0.15-0.70: MADE GROUND: BROWN SLIGHTLY SANDY SLIGHTLY GRAVELLY CLAY WITH CONCRETE FRAGMENTS 0.70-1.30: MADE GROUND: BROWN SLIGHTLY SANDY GRAVELLY SILTY CLAY WITH SOME COROLES AND BONLDERS

- GROUNDWATER ENCOUNTERED AT 1.20M BGL (SLOW).

| Project    | PLAYER WILLS                      |  |
|------------|-----------------------------------|--|
| Client     | BALDETT MAHONEY                   |  |
| Contractor | Ground Investigations Ireland Ltd |  |



#### **GROUND INVESTIGATIONS IRELAND**

Geotechnical & Environmental

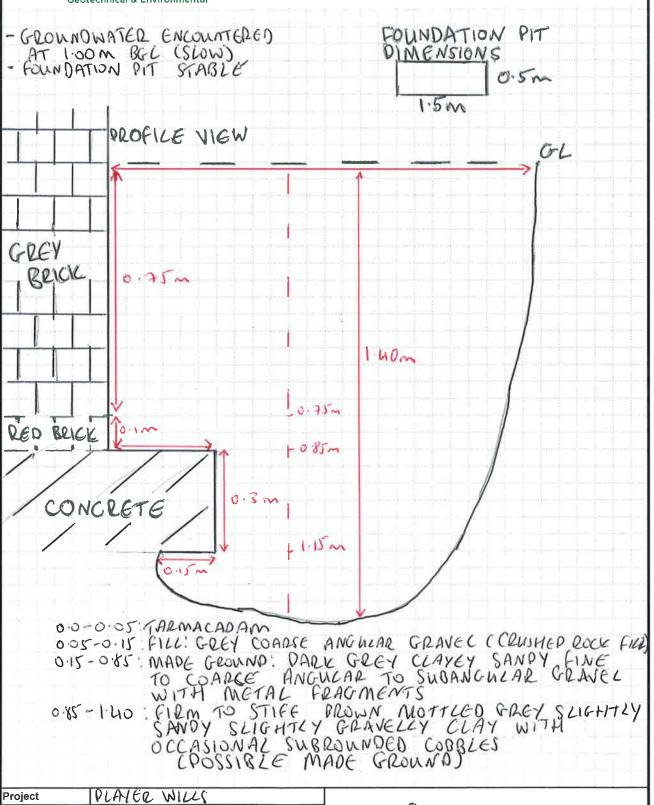
BALLETT MANONEY

Ground Investigations Ireland Ltd

Client Contractor Catherinestown House, Hazeihatch Road, Newcastie, Co Dublin D22 YD52

Tel: 01 601 5175 / 5176 Email: info aigilie

Web: www.giliae



FPOI

### FP01





### FP02



FP02



# **APPENDIX 4** – Window Sample Records



|                            | Grou  | nd Inv                | estigations Ir<br>www.gii.ie | eland          | Ltd   | Site Player Wills   |                                    | Number<br>WS01              |
|----------------------------|---|-----------------------|------------------------------|----------------|---|---|------------------------------------|-----------------------------|
|                            | ecop 10<br>Prive-in Windowless<br>ampler                        |                       |                              |                | <b>Level (mOD)</b><br>17.88   | Client Barrett Mahony   |                                    | Job<br>Number<br>9748-07-20 |
|                            |   | Location<br>7142      | 284.4 E 733043.2 N           | Dates<br>07    | //10/2020   | Engineer  |                                    | Sheet<br>1/1                |
| Depth<br>(m)               | Sample / Tests  | Water<br>Depth<br>(m) | Field Records                | Level<br>(mOD) | Depth<br>(m)<br>(Thickness)   | Description   |                                    | Kate Value                  |
| 0.00-1.00                  | В   |                       |                              | 17.83<br>17.73 | $\vdash$ (0.10)   | CONCRETE  FILL: Dark grey sandy medium angular Gravel (Cru Rock Fill)  MADE GROUND: Dark brown slightly sandy slightly gravelly Clay with fragments of red brick, concrete a mortar |                                    |                             |
| 1.00-2.00                  | В   |                       |                              | 16.88          | -<br>-<br>-<br>-<br>-<br>-<br>-<br>-<br>-<br>-<br>-<br>-<br>-<br>-<br>-<br>-<br>-<br>-<br>- | Soft to firm brown mottled grey slightly sandy slightl<br>gravelly CLAY   |                                    |                             |
| 2.00-4.00                  | В   |                       |                              |                |   | Soft brown mottled grey slightly sandy gravelly CLA occasional subangular cobbles. Gravel is finne to c angular to subangular   | NY with oarse,                     |                             |
|                            |   |                       |                              | 15.08          | 2.80<br>  | Firm to stiff dark grey slightly sandy gravelly CLAY occasional subangular cobbles. Gravel is fine to co angular to subangular  | with<br>arse,                      |                             |
|                            |   |                       |                              | 13.88          | 4.00  | Complete at 4.00m   |                                    | ~ <u>, aP</u> , 5°          |
| 0.15m-1.00r                | 0.00m BGL to 0.15m<br>n BGL: 85% Recover<br>n BGL: 90% Recover  | rv                    |                              |                |   |   | Scale<br>(approx)                  | Logged<br>By                |
| 2.00m-3.00r<br>3.00m-4.00r | n BGL: 90% Recover<br>n BGL: 100% Recover<br>n BGL: 50% Recover | ery<br>ry             |                              |                |   |   | 1:25<br><b>Figure N</b><br>9748-07 | AB<br><b>o.</b><br>-20.WS01 |

|              | Groui  | nd In                 | vestigations Iro<br>www.gii.ie | eland          | Ltd                            | Site Player Wills   | Number<br>WS02                          |
|--------------|--|-----------------------|--------------------------------|----------------|--------------------------------|---|---|
| Machine : Te | ecop 10<br>rive-in Windowless<br>ampler  |                       |                                |                | <b>Level (mOD)</b><br>18.13    | Client Barrett Mahony   | Job<br>Number<br>9748-07-20             |
|              |  | Location 714          | n<br>4256.6 E 733012.3 N       | Dates<br>07    | //10/2020                      | Engineer  | Sheet<br>1/1                            |
| Depth<br>(m) | Sample / Tests   | Water<br>Depth<br>(m) | Field Records                  | Level<br>(mOD) | Depth<br>(m)<br>(Thickness)    | Description   | Legend Japan                            |
| 0.00-1.00    | В  |                       |                                | 18.08<br>17.98 | 0.05<br>- (0.10)<br>- 0.15<br> | CONCRETE  FILL: Dark grey sandy medium angular Gravel (Crushed Rock Fill)  MADE GROUND: Dark brown slightly sandy slightly gravelly Clay with fragments of red brick, concrete and mortar |   |
| 1.00-2.00    | В  |                       |                                | 17.03          | 1.10                           | Firm brown slightly sandy slightly gravelly Clay with occasional cobbles  | 8 - 1 - 1 - 1 - 1 - 1 - 1 - 1 - 1 - 1 - |
| 2.00-4.00    | В  |                       |                                | 16.03          | 2.10                           | Firm to stiff dark brown slightly sandy gravelly CLAY with some subangular cobbles. Gravel is fine to coarse, angular to subangular   |   |
|              |  |                       |                                | 15.13          | (1.00)                         | Stiff dark grey slightly sandy gravelly CLAY with occasional subangular cobbles. Gravel is fine to coarse, angular to subangular  |   |
|              |  |                       |                                | 17.13          |                                | Complete at 4.00m   |   |
| 0.15m-1.00n  | 0.00m BGL to 0.15m<br>n BGL: 60% Recover<br>n BGL: 100% Recove<br>n BGL: 100% Recove<br>n BGL: 70% Recover | v                     |                                |                |                                | Scale (approx  1:25  Figure 9748-   | AB                                      |

Player Wills WS Photos WS01 (0.00m-1.00m)



WS01 (1.00m-2.00m)















# **APPENDIX 5** – Plate Bearing Test Results



| Applied Load | Gauge settlement |
|--------------|------------------|
| 0            | 0.000            |
| 34.5         | -1.805           |
| 69           | -3.47            |
| 138          | -5.505           |
| 0            | -4.425           |
| 69           | -5.195           |
| 138          | -5.79            |
| 0            | -4.69            |
|              |                  |



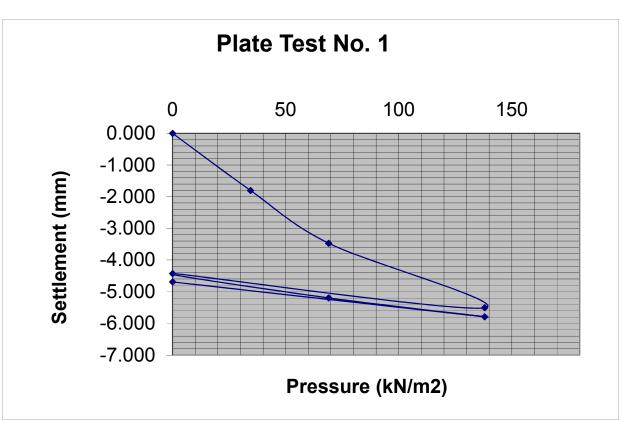
LOCATION Player Wills
CONTRACT NO. 9748-07-20
DATE 29/07/2020
CLIENT Barrett Maho

 CLIENT
 Barrett Mahony
 DEPTH

 PLATE DIAMETER
 457mm
 NOTES

 TEST NO.
 PBT01
 SAMPLES

MADE GROUND: Brown slightly sandy slightly gravelly Clay with red brick, concrete and boulders.
0.5m



**MATERIAL** 

Modulus of subgrade reaction, K (Initial) = Modulus of subgrade reaction, K (Reload) =

13.44 MN/m2/m 60.55 MN/m2/m

Equivalent CBR(initial)in accordance with HD25/94 volume7 section2 = 0.87 % Equivalent CBR(reload)in accordance with HD25/94 volume7 section2 = 11.82 %

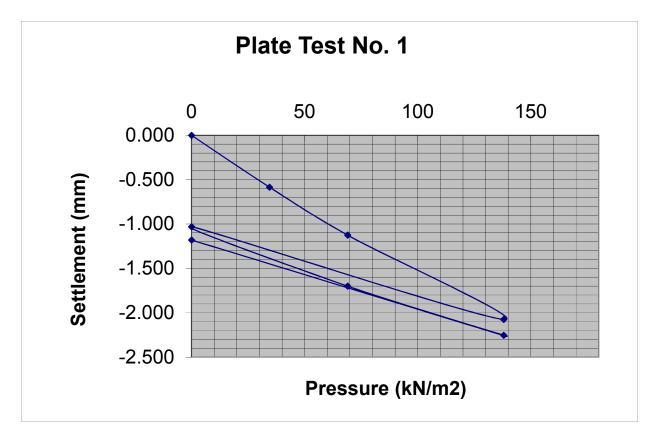
| Applied Load | Gauge settlement |
|--------------|------------------|
| 0            | 0.000            |
| 34.5         | -0.585           |
| 69           | -1.125           |
| 138          | -2.075           |
| 0            | -1.03            |
| 69           | -1.7             |
| 138          | -2.255           |
| 0            | -1.18            |
|              |                  |



LOCATION Player Wills **MATERIAL** CONTRACT NO. 9748-07-20 29/07/2020 DATE **CLIENT Barrett Mahony DEPTH** PLATE DIAMETER **NOTES** 457mm TEST NO. PBT02 **SAMPLES** 

MADE GROUND: Dark brown slightly sandy slightly gravelly Clay with red brick and concrete.

0.5m



Modulus of subgrade reaction, K (Initial) = 41.44 MN/m2/m
Modulus of subgrade reaction, K (Reload) = 69.59 MN/m2/m

Equivalent CBR(initial)in accordance with HD25/94 volume7 section2 = 6.13 % Equivalent CBR(reload)in accordance with HD25/94 volume7 section2 = 15.05 %

# **APPENDIX 6** – Rotary Core Borehole Records



|  |            | Grou       | nd In         |                   | igations Ire                    | eland          | Ltd                         | Site Player Wills   |                           | Borehol<br>Number<br>CH01            | • |  |
|--|------------|------------|---------------|-------------------|---------------------------------|----------------|-----------------------------|---|---------------------------|--------------------------------------|---|--|
|  | Vater      | l          | Casing        | Diamete<br>0mm to |                                 |                | <b>Level (mOD)</b><br>19.05 | Client Barrett Mahony   |                           | Job<br>Number<br>9748-07-20<br>Sheet |   |  |
| Core Dia: 6  |            | d          | Locatio<br>71 |                   | E 732924.4 N                    | Dates<br>11    | /09/2020                    | Engineer  |                           |                                      |   |  |
| Depth<br>(m)                                       | TCR<br>(%) | SCR<br>(%) | RQD<br>(%)    | FI                | Field Records                   | Level<br>(mOD) | Depth<br>(m)<br>(Thickness) | Description   | Legend                    | Mater Instr                          |   |  |
| 0.00   | 16         |            |               |                   |                                 | 18.95          | 0.10                        | CONCRETE.  Poor recovery. Recovery consists of MADE GROUND: Dark grey subangular to subrounded fine to coarse Gravel with subangular to subrounded cobbles, red brick and mortar fragments. |                           |                                      |   |  |
| 2.40<br>2.40-2.55                                  | 16         |            | _             |                   | 17,25/50<br>SPT(C) 50/0         | 16.65          | <u>-</u>                    | Poor recovery. Recovery consists of dense dark grey subangular to subrounded fine to coarse GRAVEL with occasional subangular to subrounded cobbles.  |                           |                                      |   |  |
| 3.90<br>3.90-4.25                                  | 100        |            | _             |                   | 7,9/14,27,9<br>SPT(C) 50/200    | 15.15          | 3.90                        | Very stiff grey slightly sandy gravelly CLAY with occasional subangular to subrounded cobbles an boulders.  |                           |                                      |   |  |
| 5.40<br>5.40-5.42                                  | 100        |            | _             |                   | 26/50<br>SPT(C) 26*/10<br>50/10 |                | (3.90)                      |   |                           |                                      |   |  |
| 6.90<br>6.90-6.92<br>7.80                          | 93         | 32         | 32            | 4                 | 25/50<br>SPT(C) 25*/10<br>50/10 | 11.25          | E                           | Medium strong dark grey thinly bedded fine grained LIMESTONE unweathered to partially weathered, interbedded with very weak black thinly bedded fine grained MUDSTONE partially             |                           |                                      |   |  |
| 8.30<br>8.40                                       |            |            |               | NI                | _                               |                |                             | thinly bedded fine grained MUDSTONE partially weathered.  7.80m - 9.90m BGL: 2 Fracture sets. F1: 0 -   |                           |                                      |   |  |
| 8.70   | 100        | 86         | 40            | 10                | -                               |                | (2.10)                      | 10 degrees, closely to medium spaced, undulating, smooth. F2: 40 - 50 degrees, medium spaced, planar, smooth.   |                           |                                      |   |  |
| 9.90   |            |            |               |                   | _                               | 9.15           | 9.90                        |   | <del></del>               |                                      |   |  |
| Remarks Plain pipe w cover. No groundw Borehole te |            |            |               | .20m BG           | GL, slotted pipe with p         | ea gravel s    | surround from               | 6.20m to 9.90m BGL. Finished with a raised  | Scale<br>(approx)<br>1:50 |                                      | ) |  |
|  |            |            |               |                   |                                 |                |                             |   |                           | 7-20.RC01                            |   |  |

| Flush : Water  |   |            | Grou    | nd In |         | gations Ire<br>ww.gii.ie           | land           | Ltd                         | Site Player Wills   |   |       |                         |
|--|---|------------|---------|-------|---------|------------------------------------|----------------|-----------------------------|---|---|-------|-------------------------|
| Depth   TCR   (%)   SCR   (%)   (%   | Flush : V                                       | Vater      | )       |       |         |                                    |                |                             |   |   | N     | ob<br>umber<br>48-07-20 |
| 18.91   18.91   18.91   18.91   18.91   18.91   18.91   18.91   18.91   18.91   18.91   19.92   19.9   |   |            | ed      |       |         | 732962.4 N                         | 15             |                             | Engineer  |   | s     |                         |
| 2.40 2.85  | Depth<br>(m)                                    |            |         |       | FI      | Field Records                      | Level<br>(mOD) | Depth<br>(m)<br>(Thickness) | Description   | Legend                                  | Water | Instr                   |
| 3.90 3.90-4.35  56  513  56  15.07  SPT(C) N=20  SPT( | 0.00  | 6          |         |       |         |                                    | 18.91          |                             | Poor recovery. Recovery consists of MADE GROUND: Brown slightly sandy gravelly Clay with  |   |       |                         |
| 3.90-4.35  56  14.26/50 SPT(C) N=20  13.57 State   | 2.40<br>2.40-2.85                               | 13         |         |       |         | 2,3/3,2,4,3<br>SPT(C) N=12         |                |                             |   |   |       |                         |
| 5.40-5.42  91 60 52  91 60 52  9 (3.00)  83 58 51.3  10.57 8.40  Complete at 8.40m   | 3.90<br>3.90-4.35                               | 56         |         |       |         | 2,3/3,4,6,7<br>SPT(C) N=20         |                | (1.50)                      | Stiff greyish brown slightly sandy gravelly CLAY with subangular to subrounded cobbles.   | 6 0 0 0 0 0 0 0 0 0 0 0 0 0 0 0 0 0 0 0 |       |                         |
| Complete at 8.40m  |   | 91         | 60      | 52    |         | 14,26/50<br>SPT(C) 40*/10<br>50/10 |                |                             | fine grained LIMESTONE unweathered to partially weathered, interbedded with weak dark grey thinly bedded fine grained MUDSTONE partially weathered. |   |       |                         |
| Complete at 8.40m  |   | 83         | 58      | 51.3  | 9       |                                    | 10.57          | (3.00)                      | undulating, smooth, some clay smearing. F2:<br>80 - 90 degrees, medium spaced, undulating,<br>rough, some clay smearing and calcite.                |   |       |                         |
| Remarks Plain pipe with bentonite seal from GL to 4.40m BGL, slotted pipe with pea gravel surround from 4.40m to 8.40m BGL. Finished with a raised cover.  No groundwater encountered. Borehole terminated at 8.40m BGL.  Scale (approx)  JS & JM  Figure No.  | Remarks<br>Plain pipe w<br>cover.<br>No groundw | ater encou | ntered. |       | .40m BG | L, slotted pipe with pe            |                |                             | ·   | 1:50                                    | JS    |                         |

|  |            | Grou       | nd In        |                      | igations Ire                  | eland          | Ltd                         | Site Player Wills  |  | N            | Borehole<br>lumber<br>CH03 |
|--|------------|------------|--------------|----------------------|-------------------------------|----------------|-----------------------------|--|--|--------------|----------------------------|
|  | Water      | )          | Casing<br>10 |                      | er                            | Ground         | Level (mOD)                 | Client Barrett Mahony  |  | N            | ob<br>lumber<br>48-07-20   |
| Core Dia: 6  |            | ed         | Locatio      | n                    |                               |                | 4/09/2020-<br>5/09/2020     | Engineer   |  | Sheet<br>1/2 |                            |
| Depth<br>(m)   | TCR<br>(%) | SCR<br>(%) | RQD<br>(%)   | FI                   | Field Records                 | Level<br>(mOD) | Depth<br>(m)<br>(Thickness) | Description  | Legend                                 | Water        | Instr                      |
| 0.00   | 31         |            |              |                      |                               |                | 0.02                        | TARMACADAM.  MADE GROUND: Dark grey slightly sandy slightly gravelly Clay with red brick fragments.  |  |              |                            |
| 2.40<br>2.40-2.85                                    | 64         |            | _            |                      | 5,7/6,8,11,17<br>SPT(C) N=42  |                | 2.20                        | Very stiff brown slightly sandy slightly gravelly CLAY.  |  |              |                            |
| 3.90<br>3.90-4.35                                    | 28         |            |              |                      | 4,6/4,9,11,14<br>SPT(C) N=38  |                | _                           | Dense greyish brown clayey sandy fine to coarse subrounded GRAVEL.   |  |              |                            |
| 5.40<br>5.40-5.80                                    | 84         |            | _            |                      | 8,12/9,14,26<br>SPT(C) 49/250 |                | 5.20                        | Very stiff dark brown slightly sandy gravelly CLAY with occasional subangular to subrounded cobbles  |  |              |                            |
| 6.90<br>7.20<br>7.55<br>7.70<br>8.00<br>8.20<br>8.40 | 100        | 56         | 36           | 22<br>NI<br>16<br>NI |                               |                | 7.10                        | Medium strong to very strong dark grey thinly bedded fine grained LIMESTONE partially weathered, interbedded with very weak black thinly bedded fine grained MUDSTONE occasionally destructured, recovered as black slightly clayey SILT.  7.10m - 10.20m BGL: 2 Fracture sets. F1: 0 - 20 degrees, closely spaced, undulating, smooth, some clay smearing. F2: 40 - 50 degrees and the strength of the ground strength. |  |              |                            |
| 9.20<br>9.40<br>9.40                                 | 90         | 66         | 58           | 8<br>NI<br>13        |                               |                | (3.10)                      | degrees, medium spaced, undulating, rough, some clay smearing.   |  |              |                            |
| Remarks  |            |            |              | .60m BG              | GL, slotted pipe with p       | ea gravel s    | surround from               | 5.60m to 10.20m BGL. Finished with a flush   | Scale (approx)  1:50  Figure N 9748-07 | JS<br>No.    | ogged<br>S & JMD           |

|              |            | Grou       | nd In      | vesti<br>wv | gations Ire<br>ww.gii.ie | Ltd            | Site Player Wills  |                    | Boreho<br>Numbe<br>CH03 |            |                     |
|--------------|------------|------------|------------|-------------|--------------------------|----------------|--|--------------------|-------------------------|------------|---------------------|
| Machine : Da |            | )          |            | Diamete     | r                        | Ground         | Level (mOD)  |                    |                         | Jo<br>N    | ob<br>umber         |
| Flush : W    |            |            | 10         | 0mm to 1    | 0.20m                    |                |  | Barrett Mahony     |                         | 9748-07-20 |                     |
| Core Dia: 64 |            |            | Locatio    | n           |                          | Dates          |  | Engineer           |                         | SI         | heet                |
| Method : R   |            | I          |            | I           |                          |                | 1/09/2020-<br>5/09/2020  | -                  |                         |            | 2/2                 |
| Depth<br>(m) | TCR<br>(%) | SCR<br>(%) | RQD<br>(%) | FI          | Field Records            | Level<br>(mOD) | Depth<br>(m)<br>(Thickness)  | Description        | Legend                  | Water      | Instr               |
| 10.20        | 100        | 50         | 0          | NI          |                          |                |  | Complete at 10.20m |                         |            |                     |
| Remarks      |            |            |            |             |                          |                | E<br>-<br>-<br>-<br>-<br>-<br>-<br>-<br>-<br>-<br>-<br>-<br>-<br>-<br>-<br>-<br>-<br>-<br>-<br>- |                    | Scale (approx)          |            | ogged<br>y<br>& JMD |
|              |            |            |            |             |                          |                |  |                    | Figure N<br>9748-07     | lo.        |                     |

|  |             | Grou       | nd In      |                            | igations Ire<br>ww.gii.ie       | land           | Ltd  | Site Player Wills  | Borehole<br>Number<br>CH04  |  |
|--|-------------|------------|------------|----------------------------|---------------------------------|----------------|--|--|-----------------------------|--|
|  | /ater       | )          | Casing     | <b>Diamete</b><br>0mm to 1 |                                 | Ground         | Level (mOD)  | Client Barrett Mahony  | Job<br>Number<br>9748-07-20 |  |
| Core Dia: 6  |             | d          | Locatio    | n                          |                                 | Dates<br>10    | )/09/2020  | Engineer   | Sheet<br>1/2                |  |
| Depth<br>(m)   | TCR<br>(%)  | SCR<br>(%) | RQD<br>(%) | FI                         | Field Records                   | Level<br>(mOD) | Depth<br>(m)<br>(Thickness)  | Description  | Variet Present              |  |
| 0.00   | 16          |            |            |                            |                                 |                | (2.30)  (2.30)  (2.30)  (3.30)  (4.30)  (5.30)  (1.30)  (1.30)  (1.10)  (1.10) | TOPSOIL: Brown slightly sandy slightly gravelly Clay with grass rootlets.  Poor recovery. Recovery consists of MADE GROUND: Dark brown slightly sandy slightly gravelly Clay with red brick and concrete fragments.                        |                             |  |
| 2.40<br>2.40-2.85                                      | 31          |            |            |                            | 2,2/2,2,3,4<br>SPT(C) N=11      |                | 2.40<br>   | Poor recovery. Recovery consists of brown slightly sandy slightly gravelly CLAY.  Firm to stiff brown slightly sandy gravelly CLAY.  |                             |  |
| 3.90<br>3.90-4.35                                      | 94          |            |            |                            | 12,10/13,14,18,5<br>SPT(C) N=50 |                | 3.90   | Very stiff dark grey slightly sandy gravelly CLAY.  Very stiff grey slightly sandy gravelly CLAY with occasional   |                             |  |
| 5.40<br>5.40-5.55                                      | 38          |            |            |                            | 17,21/50<br>SPT(C) 50/0         |                | (1.00)   | Very stiff grey slightly sandy gravelly CLAY with occasional subangular to subrounded cobbles.  Very stiff brown slightly sandy gravelly CLAY.   |                             |  |
| 6.90<br>6.90-7.05<br>7.30                              | 100         | 74         | 40         |                            | 16,15/50<br>SPT(C) 50/0         |                | 6.00   | Very stiff black slightly sandy gravelly CLAY.  Medium strong to strong dark grey thinly bedded fine to medium grained LIMESTONE partially weathered, interbedded with weak black thinly bedded fine grained MUDSTONE partially weathered. |                             |  |
| 9.90   | 96          | 83         | 46         | 10                         |                                 |                | (3.10)   | 7.30m - 10.40m BGL: 2 Fracture sets. F1: 0 - 10 degrees, closely spaced, undulating, rough, some clay smearing. F2: 80 - 90 degrees, undulating, rough, some clay smearing.  |                             |  |
| Remarks<br>Borehole ter<br>Backfilled or<br>No groundw | n completio | n.         | GL.        |                            |                                 | 1              |  | Scale (approx<br>1:50<br>Figure<br>9748  | JS & JMD                    |  |

|                            |                    | Grou       | nd In      | vesti<br>ww                | gations Ire<br>ww.gii.ie | land           | Ltd                         | Site Player Wills        | Borehole<br>Number<br>CH04 |                         |       |  |  |  |
|----------------------------|--------------------|------------|------------|----------------------------|--------------------------|----------------|-----------------------------|--------------------------|----------------------------|-------------------------|-------|--|--|--|
| Machine : D                | ando 2000<br>/ater |            | Casing     | <b>Diamete</b><br>0mm to 1 | r                        |                | Level (mOD)                 | Client<br>Barrett Mahony |                            | Job<br>Numbe<br>9748-07 |       |  |  |  |
| Core Dia: 64<br>Method : R |                    | d          | Locatio    | n                          |                          | Dates<br>10    | /09/2020                    | Engineer                 |                            | Sheet<br>2/2            |       |  |  |  |
| Depth<br>(m)               | TCR<br>(%)         | SCR<br>(%) | RQD<br>(%) | FI                         | Field Records            | Level<br>(mOD) | Depth<br>(m)<br>(Thickness) | Description              |                            | Legend                  | Water |  |  |  |
| 10.40                      | 100                | 94         | 50         |                            |                          |                |                             | Complete at 10.40m       | Scale<br>(approx)          | Logge                   | d     |  |  |  |
|                            |                    |            |            |                            |                          |                |                             |                          | 1:50                       | JS & JM                 | 1D    |  |  |  |

|  |            | Groui                   | nd In            | vesti<br>wv         | gations Ire<br>ww.gii.ie | land l         | Ltd  | Site Player Wills  |                             |                             | orehole<br>umber<br>W01 |
|--|------------|-------------------------|------------------|---------------------|--------------------------|----------------|--|--|-----------------------------|-----------------------------|-------------------------|
| Machine :<br>Flush : W                   | /ater      |                         | 1                | Diamete<br>0mm to 9 | r                        |                | <b>Level (mOD)</b><br>20.01  | Client<br>Barrett Mahony   |                             | Job<br>Number<br>9748-07-20 |                         |
| Core Dia: 20                             | 00 mm      |                         | 1                | - (-IODO            | <u> </u>                 | D. C.          |  | Engineer   |                             |                             |                         |
| Method : O                               | pen Hole [ | Drilling                |                  | n (dGPS<br>4269.2 E | 732852.4 N               | Dates<br>10    | /09/2020   | Engineer   |                             |                             | 1/1                     |
| Depth<br>(m)                             | TCR<br>(%) | SCR<br>(%)              | RQD<br>(%)       | FI                  | Field Records            | Level<br>(mOD) | Depth<br>(m)<br>(Thickness)  | Description  | Legend                      | Water                       | Instr                   |
| Remarks<br>Borehole teri<br>165mm slotte | minated at | 9.70m BG<br>pe installe | SL.<br>d from 9. | 70m to 3.           | 50m with pea gravel s    | 16.01          | 4.00  4.00  5.70  6.70 | ROCK  Complete at 9.70m  alled from 3.50m to ground level with bentonite | Scale (approx)              | Lo                          | pgged                   |
| seal and flus                            | h cover.   |                         |                  |                     | . 3                      | ,              |  | -  | 1:50<br>Figure N<br>9748-07 | о.                          | AB<br>PW01              |

### **Barrett Mahony Consulting Engineers**

#### Dublin:

Sandwith House, 52-54 Lower Sandwith Street, Dublin 2, D02 WR26, Ireland. Tel: +353 1 677 3200

#### London:

12 Mill Street, London, SE1 2AY, United Kingdom Tel: +44 203 750 3530.

Sofia:

19 Yakubitsa Street, Lozenets, Sofia 1164, Bulgaria

Tel: +359 2 494 9772

WWW.BMCE.IE